Impact of hydro-meteorological conditions and flash drought duration on post-flash drought recovery time patterns

4 5	Mengge Lu ^{1,2} , Huaiwei Sun ^{1,3,4,5*} , Yong Yang ¹ , Jie Xue ³ , Hongbo Ling ³ , Hong Zhang ⁶ , Wenxin Zhang ²
6 7	¹ School of Civil and Hydraulic Engineering, Huazhong University of Science and Technology, Wuhan 430074, China.
8 9	² Department of Physical Geography and Ecosystem Science, Lund University, Sölvegatan 12, 22362 Lund, Sweden.
10 11	³ State Key Laboratory of Desert and Oasis Ecology, Xinjiang Institute of Ecology and Geography, Chinese Academy of Sciences, Urumqi 830011, China.
12 13	⁴ Hubei Key Laboratory of Digital River Basin Science and Technology, Huazhong University of Science and Technology, Wuhan 430074, China.
14 15	⁵ Institute of Water Resources and Hydropower, Huazhong University of Science and Technology, Wuhan 430074, China.
16 17	⁶ School of Engineering and Built Environment, Griffith University, Gold Coast Campus, 4222, QLD, Australia.
18 19 20	Correspondence to: Huaiwei Sun (<u>hsun@hust.edu.cn</u>)
21	
22	This file includes:
23	Figure S1 S2 S3
24	
25	Introduction
26	This document provides Supplementary materials for the main Hydrology and Earth System
27	Sciences paper. This information consists of three supplementary figures which provide further

28 information.

1

29

30 Text S1.

- 31 Figure S1 shows the location of the middle and lower reaches of the Yangtze River.
- 32 Figure S2 shows the mean values of soil moisture (SM) and GPP anomaly between -4 pentads
- 33 and +9 pentads after flash drought onset.
- Figure. S3 shows the patten of aridity index and pentad net radiation.



36

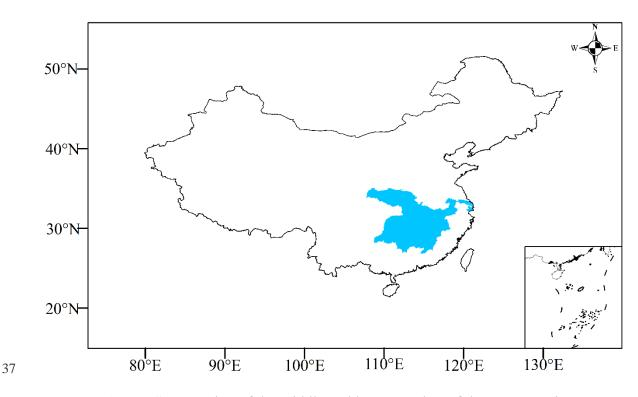




Figure. S1. Location of the middle and lower reaches of the Yangtze River.

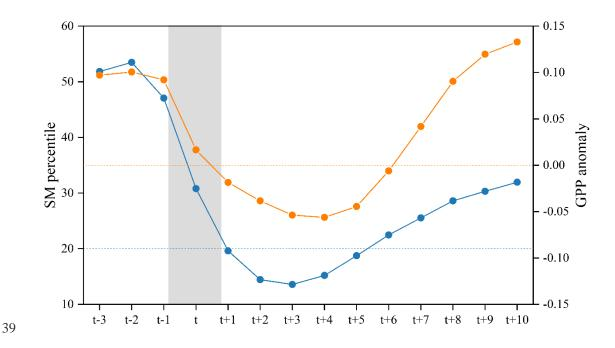
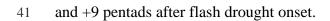


Figure. S2. The mean values of soil moisture (SM) and GPP anomaly between -4 pentads



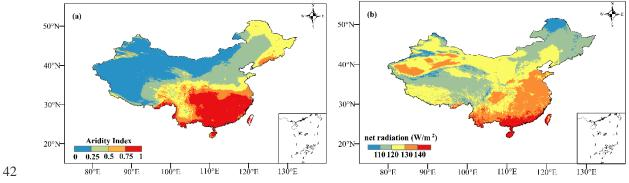


Figure. S3. The patten of aridity index (a) and pentad net radiation(b).