# Consolidated Replies to Second Round of Reviewer Comments

Matthew J. Knowling<sup>1</sup>, Jeremy T. White<sup>2</sup>, Catherine R. Moore<sup>2</sup>, Pawel Rakowski<sup>3</sup>, and Kevin Hayley<sup>4</sup>

<sup>1</sup>Corresponding Author: GNS Science, New Zealand; m.knowling@gns.cri.nz <sup>2</sup>GNS Science, New Zealand <sup>3</sup>Hawke's Bay Regional Council, New Zealand <sup>4</sup>Groundwater Solutions Ltd, Australia

February 29, 2020

Here we respond to the comments by the Associated Editor and the anonymous reviewer. Comments are shown in *italics* and are followed immediately by our response.

## 1 Reply to Associate Editor Dr Fabrizio Fenicia

There is one remaining concern by one of the reviewers, which suggests that although the study is valuable, that there are some misleading statements about existing literature, which result into overstating the relevance of the study's findings. I agree with the reviewer that these statements should be removed or rephrased.

Please see the detailed reviewer report, and incorporate the relevant references therein.

As per the responses below, we have addressed the reviewer's comments by revising the manuscript to more explicitly state how our recommendations relate to those made in the existing literature. We feel these modifications have clarified the novelty of our paper.

### 2 Reply to Anonymous Referee #2

This is a review of the revised version of "On the assimilation of environmental tracer observations for model-based decision support" by Knowling et al.

I have carefully read the revised manuscript and the authors' responses and believe that the revised manuscript will make a valuable contribution to HESS, provided that minor points in the presentation of the results and discussion of existing literature are considered.

We thank the anonymous reviewer for their careful review of the manuscript and for their encouraging comments.

My main concerns with the original manuscript were a.) a lack of information and/or unclear descriptions of the modelling/history matching/uncertainty quantification procedures applied in case study 1, b.) a lack of information on observations used for case study 2, and c.) that the relevance of the findings were overstated.

The authors have done a good job in addressing concerns a.) and b.) through appropriate revisions, additions and clarifications. With respect to point c.), the manuscript has improved but not sufficiently. The context of the findings is now much clearer than in the original manuscript, owing to the improved description of observation data, history matching procedures. and uncertainty quantification approaches. I find the findings of this study interesting and relevant, i.e., that a.) tritium-based MRT are not adding a tremendous amount of information to an already rich dataset consisting of hydraulic heads and spring discharge observations for a model aimed at predicting spring discharge (case study 1), and that b.) tritium concentration observations can lead to parameter overcompensation and thus forecasting bias when used to calibrate a two-layer model aimed at predicting nitrate load, where in reality the complex hydrogeological situation demands for a much more complex model structure. However, these findings are presented in an overstating manner. On the one hand side, the authors acknowledge in their introduction that it is already widely understood that the value of a specific observation type is highly dependent on the system modeled, the conceptual and numerical model employed, and the forecast being made (among other controlling variables). Multiple studies and review articles which have already made this point are discussed in the introduction. However, on the other hand side, despite acknowledging this previous work, the authors at the same time present their own findings as if these previous studies and reviews do not exist, suggesting that all others unqualifiedly advocate for more use of environmental tracers without knowledge/critical discussion of the potential pitfalls associated with the use of environmental tracers for environmental model calibration. However, this is completely wrong, as the previous studies and reviews all DO discuss various the potential pitfalls associated with many different observation types. The following sentence from the abstract (lines 17-18) is an example of the overstatement of the findings of this study and the obscuring of findings presented in existing literature:

'The findings of this study challenge the unqualified advocacy of the increasing use of tracers, and diverse data types more generally, whenever environmental model data assimilation is undertaken with imperfect models'.

To address this comment, we have revised the above-referenced sentence. It now reads: "The findings of this study challenge the advocacy of the increasing use of tracers, and diverse data types more generally, whenever environmental model data assimilation is undertaken with imperfect models".

While we agree that other studies including those cited in the current manuscript have discussed various pitfalls regarding the assimilation of tracer observation data, one major challenge that has not been confronted in the context of tracer data assimilation prior to our current study (as far as we are aware) is that of the ramifications of model error in terms of forecast bias and variance (which requires paired model analyses). We cover this in the Introduction and Discussion, as well as in the first response document. This is central to the novelty of our paper, as valued by the other reviewers.

A large number of studies and review articles explored the worth of diverse data types for environmental model calibration in a scientifically sound manner and justifiably demonstrated that diverse data in many contexts contain highly valuable information for the reduction of parameter and forecast uncertainty of environmental models. This sentence, and others alike throughout the manuscript, are inappropriate and oversell the findings of the present study. Another example is the following sentence from the introduction (lines 48-49):

'However, the notion that unabated assimilation of diverse data types (including environmental tracers) is always of benefit holds only from a theoretical standpoint'. This sentence is surprising, because it directly follows the discussion of previous studies and reviews that investigate and highlighted pitfalls of using tracer-based observations in environmental model calibration. The apparent 'notion that unabated assimilation of diverse data is always of benefit' does not exist in the referenced literature.

We reiterate that our study differs in that it is the first (as far as we are aware) to explore the benefit or otherwise of tracer data assimilation into imperfect models in terms of variance *and* bias. Our demonstration of the impact of the "misdirection" of rich tracer-based information due to structural errors using real-world based empirical examples is central to our study's novelty.

We have therefore addressed this comment by revising the above-referenced sentence as follows: "However, the extent to which the assimilation of diverse data types (including environmental tracers) is of benefit has previously been investigated only from a somewhat theoretical standpoint, i.e., neglecting the effects of model error".

To further address this comment, we have added the following sentence to the Introduction: "To the best of the authors' knowledge, this is the first study to explore the benefit or otherwise of the assimilation of tracer data into imperfect models in terms of both forecast bias and variance".

Another statement of the same kind is found in the discussion and conclusions section:

Lines 311-312: 'We consider this recommendation to be in stark contrast to the common belief that calibrating to more data improves the model and its predictions, and therefore of significant implication to decision-support environmental modeling practitioners.'

We have addressed this comment by revising the above-referenced sentence. It now reads: "We consider this recommendation to be in stark contrast to what we believe is a common view among practitioners that "calibrating to more data improves the model and its predictions"; we therefore consider this recommendation to be of significant implication to decisionsupport environmental modeling practitioners".

The many existing studies and reviews on the topic are evidence that there already is a widespread understanding that the worth of a given observation in a given context is observation-, context-, model- and forecast- specific. In the most recent review on the matter, Schilling et al. (2019) highlight specifically with respect to (mean) residence time (RT) and travel time (TT) observations: 'The above findings confirmed that observations of TT and RT can be beneficial for flow model calibration but that their implementation into a flow model calibration routine requires a significant number of assumptions to be made and, therefore, is associated with uncertainties.'

The sentence on lines 292-293 is therefore clearly wrong: 'These findings are nevertheless highly relevant in that MRT observations are widely regarded to be of benefit in constraining uncertain model parameters more generally (Schilling et al., 2019)—regardless of the forecast.'

We have addressed this comment by revising the above-referenced sentence. It now reads: "These findings are nevertheless highly relevant in that MRT observations are widely used and often regarded to be of benefit in constraining uncertain model parameters more generally (Schilling et al., 2019)".

In contrast to this misleading statement on lines 292-293, Schilling et al. (2019) further noted: 'Also, observations of RTs and TTs contain valuable information about SWGW flow systems, but their implementation into flow model calibration needs to be done with great care, as it is associated with many potential pitfalls. Unlike exchange flux observations, which do not rely on many underlying assumptions and do not require additional processes to be simulated, the successful implementation of observations of RT and TT into flow model calibration is typically based on many underlying assumptions on the conceptual model and on simplified representations in flow models.' Further: 'However, one should exercise due care when choosing to apply a transformation or a simplified process representation in flow models: Depending on the spatial and temporal scale and the nature of the original observation, transformations and simplifications might result in an over-simplification, and calibration might result in a biased model, of which the structural defects cannot be quantified (see Turnadge & Smerdon, 2014). Transformed observations should thus only be considered for cases where direct integration of the untransformed observations is impossible or unfeasible, or where the transformation is not associated with substantial additional uncertainty.

The existing literature on the matter, here represented by the most recent review by Schilling et al. (2019), clearly discuss the pitfalls associated of using diverse and tracer-based data, and particularly of transformed observations such as (mean) residence times. The statements about the current 'notion', 'common belief' and 'unqualified advocacy' made in this manuscript are thus evidently obscuring the findings of existing literature on the matter and overselling the findings of the present study. This is not only unnecessary, it is inacceptable conduct.

We have addressed this comment through the revisions detailed above.

However, we reiterate that previous studies—including the review paper of Schilling et al—do not tackle the ramifications of model error in combination with the other controlling factors associated with model-data assimilation. Such treatments of the pitfalls of the tracer and diverse data assimilation are therefore limited in this regard.

As elaborated above, the findings of the present study are interesting and relevant and will make a valuable contribution to HESS, but the manuscript must not make misleading statements about existing literature in an attempt to overstate the relevance of the study's findings. All the misleading statements highlighted herein must be removed before this article can be considered for final publication. Minor revisions are therefore necessary prior to publication.

We thank the reviewer for their careful re-review.

## On the assimilation of environmental tracer observations for model-based decision support

Matthew J. Knowling<sup>1</sup>, Jeremy T. White<sup>1</sup>, Catherine R. Moore<sup>1</sup>, Pawel Rakowski<sup>2</sup>, and Kevin Hayley<sup>3</sup>

<sup>1</sup>GNS Science, New Zealand <sup>2</sup>Hawke's Bay Regional Council, New Zealand <sup>3</sup>Groundwater Solutions Ltd, Australia

Correspondence: Matthew J. Knowling (m.knowling@gns.cri.nz)

**Abstract.** It has been advocated that history-matching numerical models to a diverse range of observation data types, particularly including environmental tracer concentrations and their interpretations/derivatives (e.g., mean age), constitutes an effective and appropriate means to improve model forecast reliability. This study presents two regional-scale modeling case studies that directly and rigorously assess the value of discrete tritium concentration observations and tritium-derived mean

- 5 residence time (MRT) estimates in two decision-support contexts; "value" is measured herein as both the improvement (or otherwise) in the reliability of forecasts through uncertainty variance reduction and bias minimization as a result of assimilating tritium or tritium-derived MRT observations. The first case study (Heretaunga Plains, New Zealand) utilizes a suite of steady-state and transient flow models and an advection-only particle-tracking model to evaluate the worth of tritium-derived MRT estimates relative to hydraulic potential, spring discharge and river/aquifer exchange flux observations. The worth of
- 10 MRT observations is quantified in terms of the change in the uncertainty surrounding ecologically-sensitive spring discharge forecasts via first-order second-moment (FOSM) analyses. The second case study (Hauraki Plains, New Zealand) employs paired simple/complex transient flow and transport models to evaluate the potential for assimilation-induced bias in simulated surface-water nitrate discharge to an ecologically-sensitive estuary system; formal data assimilation of tritium observations is undertaken using an iterative ensemble smoother. The results of these case studies indicate that, for the decision-relevant
- 15 forecasts considered, tritium observations are of variable benefit and may induce damaging bias in forecasts; these biases are a result of an imperfect model's inability to properly and directly assimilate the rich information content of the tritium observations. The findings of this study challenge the unqualified advocacy of the increasing use of tracers, and diverse data types more generally, whenever environmental model data assimilation is undertaken with imperfect models. This study also highlights the need for improved imperfect-model data assimilation strategies. While these strategies will likely require increased model
- 20 complexity (including advanced discretization, processes and parameterization) to allow for appropriate assimilation of rich and diverse data types that operate across a range of spatial and temporal scales commensurate with a forecast of management interest, it is critical that increased model complexity does not preclude the application of formal data assimilation and uncertainty quantification techniques due to model instability and excessive run times.

#### 1 Introduction

- 25 Numerical models used to provide water resources management decision support are often subjected to data assimilation through history matching (or "calibration"). This is due to the large information deficit accompanying the development of these models, and the potential for the history matching process to lead to an increased reliability of simulated outputs of management interest (herein referred to as "forecasts") through variance reduction. Modeling for the purpose of decision-support is the context in which the remainder of the paper is framed.
- 30 It is widely advocated that the assimilation of multiple types of state observations (i.e., "diverse data") is of benefit in "constraining" models. In other words, as more data are used for history matching, and the more diverse those data are, the reliability of the forecasts increases. This is an intuitive stance arising from direct application of Bayes equation and from the recognized rich information content of diverse data types; this intuition is supported by many studies, (e.g., Sanford et al., 2004; Michael and Voss, 2009; Ginn et al., 2009; Li et al., 2009; Gusyev et al., 2013; Hansen et al., 2013). For example, Hunt
- 35 et al. (2006) demonstrated the importance of unconventional observations including lake/aquifer exchange fluxes, depth of lake isotope plume and groundwater travel times in achieving "well-constrained parameter values" (e.g., acceptable posterior variance) through history matching a regional-scale groundwater model.

History-matching to environmental tracer observations, in particular, is widely a regarded mechanism to improve the reliability of forecasts. In a review of approaches for modeling environmental tracers in groundwater systems, Turnadge and Smerdon

- 40 (2014) state that age data have been useful for constraining models; in particular, "simulation of environmental tracer transport that explicitly accounts for the accumulation and decay of tracer mass, has proven to be highly beneficial in constraining numerical models". Zell et al. (2018) showed the relative importance of water-level, stream discharge and environmental tracers (including tritium, CFCs, SF6) in the conditioning of groundwater travel time forecasts. They reported that, overall, tracer data were of considerable benefit in terms of forecast uncertainty reduction. In a recent review paper, Schilling et al. (2019) state
- 45 that assimilation of concentration observations through surface water/groundwater flow model history matching "harbors huge potential", based on the findings of previous studies, while assimilation of tracer-derived residence time observations in these models also often help significantly (where an appropriate approach is adopted, (e.g., Sanford, 2011; Zuber et al., 2011).

However, the notion that unabated extent to which the assimilation of diverse data types (including environmental tracers) is always of benefit holds of benefit has previously been investigated only from a theoretical standpoint. somewhat theoretical

- 50 standpoint, i.e., neglecting the effects of model error. Direct evaluation of the likelihood term of Bayes theorem is predicated on a "perfect" simulator to appropriately condition uncertain model parameters through data assimilation. In real-world modeling contexts, however, the presence of model error can invalidate even the most rigorous data assimilation techniques (e.g., Doherty and Welter, 2010; White et al., 2014; Oliver and Alfonzo, 2018). Therefore, when an imperfect simulator is used in a data assimilation framework, extreme care must be taken to assure that the model imperfections do not corrupt (through biased
- 55 first moments, or under-estimated second moments) the forecast posterior distributions. A number of recent works have shown that the failure to appropriately frame the imperfect-model data assimilation problem can result in severely biased results (e.g., Doherty and Christensen, 2011; Knowling et al., 2019; White et al., 2020).

The largely unknown ability of an imperfect regional-scale model to simultaneously assimilate diverse data types that operate over different spatial and temporal scales—and how these imperfections may affect model-based decision support in some

contexts—serves as motivation for the current study. To the best of the authors' knowledge, this is the first study to explore the 60 benefit or otherwise of the assimilation of tracer data into imperfect models in terms of both forecast bias and variance.

A subtle, yet very important distinction should be made at this point. There is no doubting that diverse data types, and in particular environmental tracers, have contributed significantly to the understanding of catchment processes and properties (e.g., Kirchner et al., 2001; André et al., 2005; Stewart and Thomas, 2008; McDonnell et al., 2010; Morgenstern et al., 2010;

65 Han et al., 2012; Leray et al., 2012; Siade et al., 2018). However, as discussed, this study focuses instead on the role of (imperfect) models in two selected decision-support contexts, and how the assimilation of environmental tracers in particular affects their utility in these contexts, i.e., by increasing (or otherwise) the reliability of forecasts.

Herein, we focus specifically on the ramifications of assimilating the information contained within tritium concentration observations and tritium-derived mean residence time (MRT) observations for model-based decision support concerning low flow

- 70 and nutrient transport at the regional scale in hydrological environments where young groundwater components are decision relevant. Tritium is a popular tracer for the identification of relatively young age groundwaters (i.e., <70 years old), for the following reasons: (i) unlike CFCs, tritium is not affected by microbial degradation or contamination; and (ii) unlike SF6, it is not affected by potential subsurface sources (e.g., Morgenstern and Daughney, 2012; Cartwright and Morgenstern, 2012; Beyer et al., 2014).
- The objective of this study is two-fold. First, we investigate the theoretical worth of tritium-derived MRT observations 75 relative to other observation data types. This investigation is performed using a case study (Heretaunga Plains, New Zealand) that adopts first-order second-moment (FOSM) techniques; our analysis focuses on the relative worth of MRT observations in terms of changes in the uncertainty associated with spring discharge forecasts at various locations that are of management interest due to their ecological significance. This first case study employs advective-only particle-tracking modeling approach
- 80 to simulate MRT.

Second, we explore the use of discrete tritium concentration observations in data assimilation in the context of a controlled model simplification experiment as a means to understand what, if any, ill-effects may be induced by using these informationrich data types in a simplified (i.e., imperfect) model. This exploration is performed using a second case study that employs a recently-presented paired simple/complex model analysis (White et al., 2020). The paired model analysis is used herein

to allow for the identification of possible (and otherwise undetectable) bias and uncertainty under-estimation surrounding 85 forecasts of nutrient load to an ecologically-sensitive estuary system. This second case study simulates (tritium and nitrate) tracer concentrations directly—using a full advective-dispersive modeling approach that also accounts for first-order reaction rates.

#### 2 First case study

90 The first case study serves to investigate the ability of tritium-derived MRT observations to constrain ecologically-sensitive spring discharge forecasts (i.e., the "worth" of these observations) using a model of the groundwater system of the Heretaunga Plains (New Zealand) (Figure 1). The model was constructed primarily for the purposes of groundwater allocation management decision-support.

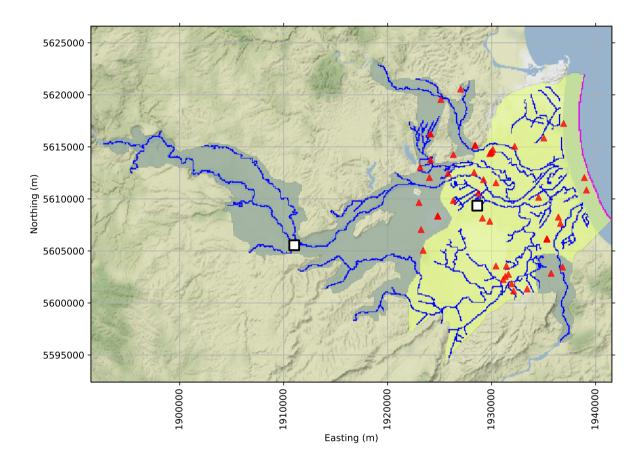


Figure 1. Heretaunga Plains model schematic, including river boundary conditions (blue lines), top-layer confinement status (unconfined areas shaded blue and confined areas shaded yellow), coastal general-head boundary (magenta line). The location of groundwater tritium-derived MRT observations are shown as red triangles. The location of forecasts—spring discharge rates during summer and winter—are shown as white markers.

#### 2.1 The model

95 The model comprises 302 rows and 501 columns (uniform 100 m by 100 m horizontal grid discretization). Two layers are used for flow simulations, whereas six layers are used to generate more vertically detailed cell-by-cell flow budgets for par-

ticle tracking simulations. MODFLOW-2005 (Harbaugh, 2005) is used to simulate groundwater flow under steady-state and transient conditions. Separate simulations are conducted for data assimilation and forecasting purposes spanning different time periods (and temporal resolutions) of interest (e.g., separate transient flow simulations are conducted using annual stress peri-

- 100 ods for the period 1980—2015, and using monthly stress periods for the periods 1997—1999 and 2011—2015). MODPATH (Pollock, 2012) is used to simulate advection-only (i.e., neglecting diffusion, dispersion and retardation) reverse particle tracking, thereby providing a basis for assimilating tritium-derived MRT estimates (Figure 1). Specifically, the mean particle exit time corresponding to each observation location is compared with tritium-derived MRT estimates (e.g., Sanford, 2011; Gusyev et al., 2014).
- 105 Relevant aspects of the model are as follows:
  - Land-surface recharge estimates, derived from a daily soil water balance modeling assessment (Rajanayaka and Fisk, 2018), are specified using the (specified flux) recharge package.
  - The interaction between groundwater and surface water (including rivers, streams and springs) is simulated using the (head-dependent flux) river package. Time-varying river stage values are specified for the three main rivers in the region
  - based on observed values. River-bed conductance values are varied seasonally to reflect in an approximate manner the non-linear relationship between field observations of spring discharge and groundwater levels.
    - The coastal boundary condition is represented using the (head-dependent flux) general-head boundary package. The general-head stage is specified using a density-corrected mean sea-level (e.g., Morgan et al., 2012).
  - Groundwater abstraction rates, based on observed and estimated data, are represented using the (specified flux) well
    package.

For a more detailed description of the Heretaunga Plains models, the reader is referred to Rakowski and Knowling (2018).

#### 2.2 Forecasts

110

115

We focus on the following forecasts—due to their ecological significance and their potential to be impacted by groundwater abstraction:

- Spring discharge rate during summer at two locations (one in the central Heretaunga Plains, and one in the upper reaches of the catchment) (Figure 1)
  - Spring discharge rate during winter at the central Heretaunga Plains location (Figure 1)

### 2.3 Observations for assimilation

Data assimilation is undertaken notionally via FOSM techniques using the following observations:

- 6,167 groundwater levels (comprising time-averaged water-levels, absolute and deviation-from-mean annual, monthly and daily water-levels, long-term differences in water-level, and vertical head differences);

- 92 surface-water/groundwater fluxes (time-averaged and transient river gain and loss fluxes and spring discharge fluxes, obtained using a range of techniques including flow gauging, electrical conductivity and temperature surveys, water isotopic analyses, etc. (Wilding, 2017)); and
- 52 groundwater MRT estimates derived from tritium concentrations using lumped-parameter models. Specifically, a combination of exponential piston-flow models (EPMs) and binary-mixing models (BMMs) (that comprise two EPMs) were used. BMMs were employed for wells where long time-series data are available for multiple tracers, and where an adequate fit to different tracer signals could not be obtained on the basis of a single EPM. Relative EPM mixing fractions were specified on the basis of aquifer confinement conditions and well-screen length (mixing fractions of 80-95% were applied for wells with a long screen in unconfined conditions, whereas mixing fractions of 50-60% were applied for wells with shorter screens in confined conditions). The reader is referred to Morgenstern et al. (2018) for more details.

A highly parameterized approach was adopted (e.g., Hunt et al., 2007; Knowling et al., 2019), involving a total of 822 uncertain parameters. Spatially-distributed parameterization of hydraulic conductivity (horizontal and horizontal/vertical anisotropy ratio), effective porosity, specific storage and specific yield is achieved using pilot points (e.g., Doherty, 2003). Spatiallydistributed river-bed and boundary conductance parameters are defined on a reach and zone basis, respectively. We refer the reader to the Supplementary Information for more information.

### 2.4 Uncertainty quantification and data-worth exploration

140

155

Here we employ FOSM techniques (e.g., Tarantola, 2005; Doherty, 2015) to investigate the theoretical worth of various observation data types in terms of the their influence on the uncertainty variance surrounding forecasts following data assimilation.

145 Application of FOSM in this context requires only consideration of the relative differences in estimated forecast variance as a result of conditioning on different observation data types. Use of FOSM in relative contexts has been shown to be especially robust (e.g., Dausman et al., 2010; Herckenrath et al., 2011; Knowling et al., 2019).

The theoretical underpinnings of FOSM-based uncertainty quantification and data-worth assessment and details related to its application herein are presented in Appendix A.

- 150 Aspects that are relevant to the application of FOSM herein include:
  - The prior parameter covariance matrix  $\Sigma_{\theta}$  was specified as a block-diagonal matrix whereby geostatistical correlation between pilot-point based spatially-distributed parameters is represented through use of an exponential variogram with a range of approximately 10,000 m, and a sill proportional to the expected prior variance (the range of the square-root of the diagonal elements of  $\Sigma_{\theta}$ , i.e., the standard deviation of prior parameter uncertainty, is given in the Supplementary Information). Non-spatially- and temporally-distributed parameters are assumed to be uncorrelated and therefore occupy diagonal matrix elements only.
  - The Jacobian matrix J was populated using 1% two-point derivative increments.

- The diagonal elements of the epistemic noise covariance matrix  $\Sigma_{\epsilon}$  (see Appendix A) was specified on the basis of observation "weights", adjusted in such a way that the measurement objective function equals the number of non-zero weighted observations, in order to approximate epistemic noise (i.e., the combined impact of random measurement errors and model simplification errors) based on model residuals (e.g., Doherty, 2015).

#### 2.5 Results

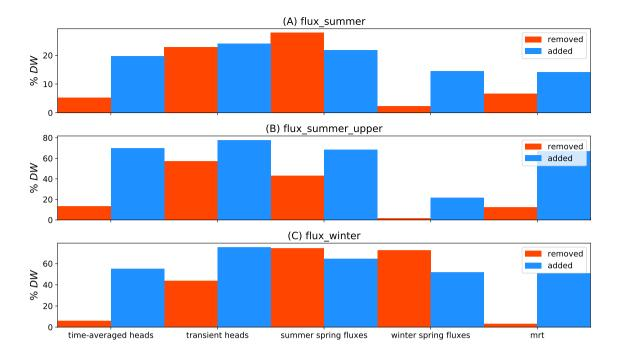
160

For the summer spring discharge forecast in the central Heretaunga Plains, MRT observations display a worth that is considerably less than that of spring discharge observations during the summer months (i.e., when lower flows persist) and transient
head observations (Figure 2 A). This is not surprising given that the forecast and the summer spring discharge observations are of the same type and represent the same temporal condition, and transient head observations are plentiful (5,704), spanning different time periods at annual, monthly and daily resolutions. The worth of MRT observations is greater than winter spring discharge observations, indicating a higher relevance of the spatially and temporally integrated information contained within MRT observations for this low-flow related prediction compared to the higher frequency and magnitude signals captured within
spring discharge observations during winter.

- Similar results from a relative perspective are apparent for the summer spring discharge forecast in the upper portion of the Heretaunga Plains. That is, transient head observations and spring discharge observations during summer are of highest worth, followed by observations of time-averaged heads, MRT and winter spring discharge (Figure 2 B)—for reasons described above. The greater worth of MRT observations for this forecast compared to the summer spring discharge forecast located down-
- 175 gradient indicates that this forecast is more senstive to (uncertain) model parameters that are conditioned through assimilating MRT observations. This is due to the fact that the forecast is located where the aquifer is unconfined and receives rainfall and river recharge—these recharge rates are informed by MRT observations and have a large influence on the forecast.

For the winter spring discharge forecast, the worth of MRT observations is lower than that of other observations (Figure 2 C). This indicates a low relevance of the spatially and temporally integrated information contained in MRT observations with respect to a forecast concerning higher frequency and magnitude signals. This is also supported by the relatively low worth of the time-averaged head observations due to the temporally integrated nature of these quantities. As expected, a significantly greater worth of spring discharge observations during winter is evident for this forecast due to the unique and directly relevant information content associated with discharge observations that capture high-flow transience signals.

Across the three forecasts, a significantly larger worth is evident when MRT observations are added to the observation dataset compared to when MRT observations are removed from the observation dataset (red versus blue; Figure 2). This indicates that correlation occurs between the information contained within MRT observations and other observations. This is generally in contrast to the more unique information contained within spring discharge observations.



**Figure 2.** Worth of different observation groups (%DW) with respect to forecasts: (A) spring discharge flux during summer in central Heretaunga Plains; (B) spring discharge flux during summer in upper portion of Heretaunga Plains; and (C) spring discharge flux during winter in central Heretaunga Plains (see Figure 1 for locations). %DW is quantified as both the increase in forecast uncertainty variance following the removal of an observation group available for conditioning (red), and the decrease in forecast uncertainty variance following the addition of an observation group available for conditioning (blue) (see Appendix A). Note the different scales on the *y*-axes.

#### **3** Second case study

190

The second case study serves to evaluate how assimilating discrete groundwater tritium concentration observations may affect the robustness of forecasts in the context of a controlled model simplification experiment, where the simplification is related to model vertical discretization (we refer the reader to White et al. (2020) for an exploration of the appropriateness of reduceddiscretization models in decision support more generally). In contrast to the first case study, which focused on the theoretical worth of derived tritium observations in terms of changes in forecast variance, this case study proceeds with repeated data assimilation in a paired simple/complex model analysis both with and without assimilating tritium observations. Through

195 these paired-model analyses, any potential biases or under-estimation of variances arising from the assimilation of tritium observations with a simplified model can be exposed. A linked hydrologic-nutrient transport model of the Hauraki Plains (New Zealand) (Figure 3) is used as a basis for the model simplification experiment.

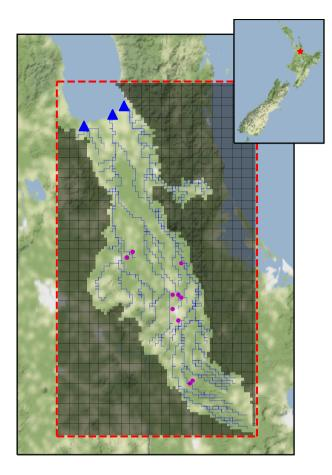


Figure 3. Hauraki Plains model extent (red dashed line), layer-1 inactive area (shaded), and surface-water network (blue lines). The terminal surface-water reaches that discharge to the Firth of Thames are shown as blue triangles. The location of groundwater tritium measurements are shown as magenta dots.

#### 3.1 The model

200

The linked hydrologic-nutrient transport model simulates groundwater and surface-water flow using MODFLOW-NWT (Niswonger et al., 2011); advective and dispersive transport of nitrate and tritium in the groundwater and surface water system is simulated using MT3D-USGS (Bedekar et al., 2016). Denitrification and radioactive tritium decay processes are simulated using first-order reaction rates. The model is described in detail in White (2018), and the vertical-discretization simplification analysis is described in detail in White et al. (2020).

Herein, we focus on a single forecast: the cumulative load of nitrate discharging from the surface-water system to the Firth 205 of Thames—an ecologically-sensitive estuary system—over a 10-year projection scenario involving present-day (2018) flow

and transport model forcing conditions. This forecast aggregates flow paths across the entire model domain (i.e., it represents the only nitrate-flux sink of the system). This forecast is referred to herein as the "Firth forecast".

#### 3.2 Data assimilation and uncertainty quantification

230

As described in White et al. (2020), data assimilation was undertaken via history matching three versions of the model, each with a different vertical discretization scheme; history matching was performed using the iterative ensemble smoother PESTPP-IES (White, 2018).

History matching was conducted using 100 stochastic parameter realizations. An ensemble size of 100 was deemed sufficient to avoid under-utilization of observation data (i.e., "under-fitting") based on an exploration of the solution-space dimensionality using a subspace analysis (Moore and Doherty, 2005) (see the Supplementary Information and Knowling et al. (2019)

215 for more details). Following history matching, the 10-year projection scenario was evaluated with the 100 history-matched realizations (effectively a 100-member sample of the posterior distribution). From the resulting 100 scenario evaluations, a posterior probability density function (PDF) of the First forecast was constructed.

The reader is referred to White (2018) and White et al. (2020) for a full description fo the Hauraki Plains model data assimilation process; a brief overview is nevertheless provided as follows:

- *Model parameterization.* Spatially-distributed parameterization of (horizontal and vertical) hydraulic conductivity, effective porosity, recharge rate, first-order denitrification rate, initial concentration and dispersivity is achieved using a combination of cell-based and zone-based multipliers. Nitrate-loading rate and abstraction well rate is parameterized using cell-by-cell and well-based multipliers, respectively. Streamflow-routing (SFR) elements are parameterized on a stream-segment basis. This parameterization approach gives rise to a problem dimensionality of 141268, 50180 and 29050 for the 7-layer, 2-layer and 1-layer model history-matching experiments, respectively. We refer the reader to White (2018) and White et al. (2020) for more information on parameterization and construction of prior parameter covariance matrices.
  - Observation data for assimilation. The history-matching experiments included 20 tritium concentration observations from the groundwater system (Figure 3) (see also Supplementary Information for observation locations per model layer). Other observations such as long-term averaged groundwater levels and surface-water flows, and transient surface-water and groundwater nitrate conentrations were also used for history matching (see the Supplementary Information for observation locations).

As shown in White et al. (2020), the reduced-discretization (1-layer and 2-layer) model posterior PDFs for the Firth forecast display significant bias compared to the corresponding 7-layer model posterior PDF (Figure 4 A,D,G). In White et al. (2020), it was hypothesized that the tritium observations were giving rise to the apparent bias in the 1-layer and 2-layer posterior PDFs through the phenomenon of (inappropriate) parameter compensation (e.g., Clark and Vrugt, 2006; White et al., 2014) arising from history matching models with simplified model vertical discretization. Herein, we test this hypothesis by conditioning all three uniquely-discretized models again, but without using the discrete tritium observations, and then comparing the resulting

posterior PDFs to the corresponding PDFs in White et al. (2020). Any apparent difference in the posterior PDFs for the Firth

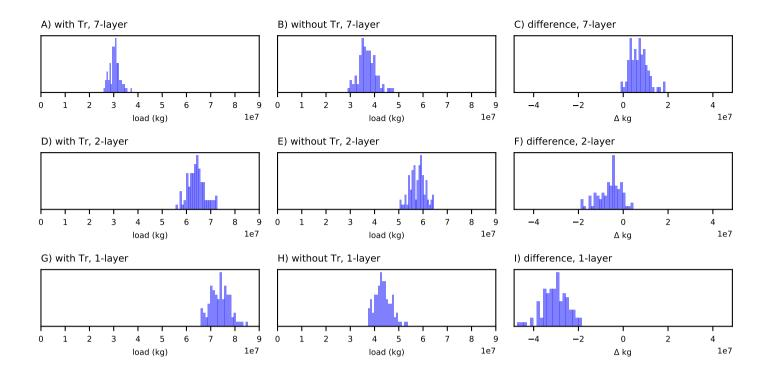
240 forecast is therefore directly attributable to the exclusion of the tritium observations during history matching.

#### 3.3 Results

245

The process of history-matching with and without available groundwater tritium concentration observations yields substantial differences in the posterior PDFs of the Firth forecast (Figure 4). In the case of the 7-layer "complex model" (Figure 4 A,B), excluding the tritium observations results in a posterior PDF with a larger second moment and a slightly larger first moment compared to including tritium observations for history matching; the difference between the Firth forecast posterior PDFs with and without assimilating tritium observations is between 0 and  $2 \times 10^7$  kg of nitrate (Figure 4 C). The larger second moment of

- the posterior PDF when excluding tritium observations represents an intuitive and expected outcome: using fewer observations for parameter conditioning through history matching should (theoretically) result in a larger posterior variance for the forecasts that depend on those parameters.
- 250 Herein, for the purposes of identifying bias, the 7-layer model is considered to represent the best-available estimate of the Firth forecast. Using this construct, we see that there are significant differences in posterior PDFs across the uniquelydiscretized models arising from data assimilation that included the tritium observations (Figure 4 A,D,G). This is largely in contrast to the case where data assimilation is undertaken without the tritium observations, which leads to much more subtle differences in posterior PDFs across the uniquely-discretized models (Figure 4 B,E,H).
- The bias apparent in the posterior difference PDFs for the reduced-layer models relative to the 7-layer model (Figure 4 C,F,I) are directly attributable to the use of tritium observations in the data assimilation process. The difference between the Firth forecast PDFs resulting from data assimilation with and without tritium is most pronounced for the 1-layer model (Figure 4 I). In this case, excluding tritium observations from the history matching results in a decrease in simulated nitrate discharge of  $2 \times 10^7$  to  $4 \times 10^7$  kg—approximately a 40% decrease in simulated mean nitrate discharge. We attribute the apparent 1-
- 260 layer PDF bias to the loss of simulated vertical flow and associated deeper groundwater flow paths. Briefly, this occurs due to the aggregation of numerical discretization effects—the flow paths of a coarser-layer model will be a smoother and averaged representation of those derived from a finer-layer model. While these deeper flow paths are not important for simulating the nitrate transport cycle (given the relatively high denitrification rates in the Hauraki system), it is apparently important for assimilating the tritium concentration observations.
- The biases identified reflect the sensitivity of the Firth forecast to uncertain parameters that were conditioned by tritium concentration observations. This occurs due to the spatially integrated nature of the Firth nitrate-load forecast, and because the tritium observations provide insight into spatially and temporally averaged recharge and lateral flux rates in the upgradient portion of the domain, where most of the surface-water/groundwater exchange occurs.



**Figure 4.** Comparison of posterior probability density functions (PDFs) for the Firth forecast. The left column (A,D,G) allows identification of bias as a result of both model simplification and tritium assimilation. By comparing to the middle column (B,E,H), model simplification-induced bias can be separated from that induced by assimilating tritium observations. The isolation of tritium assimilation-induced bias evident with different simplified models is shown in the right column (C,F,I). Including tritium observations in the conditioning of the 1-layer and 2-layer models (G,D) yields significant bias compared to the 7-layer PDF (A). However, if tritium observations are excluded from conditioning, the 1-layer and 2-layer PDFs (H,E) have considerably less bias compared to the corresponding 7-layer PDF (B). The differences in the PDFs (C,F,I) show that the tritium observations have the greatest biasing effect on the Firth forecast for the 1-layer model.

#### 4 Discussion and Conclusions

- 270 This study explores the ramifications of assimilating tritium concentration and tritium-derived interpretation observations, specifically in the context of two examples of decision-support modeling. The benefit or otherwise of tritium data in other contexts such as site system characterization/understanding and conceptual model development is therefore not the focus of the current study—this study is concerned with a model's ability to "predict" (in two decision-support contexts) rather than "explain" (observed system behavior), as contrasted by Shmueli (2010).
- 275 The first case study presented herein serves to demonstrate that assimilating the rich information contained within tritiumderived MRT observations may be of variable worth in terms of improving the reliability of forecasts, especially where MRT observations are correlated with other available state observations (e.g., where hydraulic data are widespread, given the apparent spatially and temporally integrated information content of MRT observations, as supported by Ginn et al. (2009)). Moreover, the

worth of MRT observations is shown to vary between forecasts in such a way that reflects the underlying physics represented

by the model (e.g., the MRT observations are of greatest worth for forecasts that are located where the aquifer is receiving 280 recharge)—these physics dictate the "information flow" rather than the spatial proximity of the MRT observations and the forecast. The forecast-specific nature of observation worth has also been reported previously (e.g., Dausman et al., 2010; Fienen et al., 2010; White et al., 2016). The worth of MRT observations relative to various hydraulic potential and discharge observations across the different forecasts are, in general terms, similar to those reported by Hunt et al. (2006), Masbruch et al. (2014), Oehlmann et al. (2015) and Zell et al. (2018) (especially when considering the discussion point in the following

285

paragraph).

While the particle-tracking model used in the first case study provides a mechanism for MRT observations to inform uncertain model parameters, including aquifer porosity (which is otherwise uninformed by other historical field observations), it is important to note that the forecasts are insensitive to porosity. That is, the information contained within MRT observations is 290 spread between parameters that both do and do not play a role in constraining forecasts—effectively "diluting" the information available for conditioning. It is therefore expected that the worth of MRT observations presented herein would generally be larger for forecasts that are dependent on both uncertain hydraulic and transport parameters (e.g., particle travel times). This is notwithstanding that the uncertainty variance for such forecasts may be larger given the additional source of uncertainty associated with porosity. These findings are nevertheless highly relevant in that MRT observations are widely used and often regarded to be of benefit in constraining uncertain model parameters more generally (Schilling et al., 2019)—regardless of the 295 forecast.

The second case study serves to demonstrate that assimilating tritium concentration observations with simplified (i.e., imperfect) numerical models may induce significant bias in forecasts—bias that is undetectable without a complex/simple model pair (e.g., Doherty and Christensen, 2011; White et al., 2014; Knowling et al., 2019). The forecast bias revealed in the sec-300 ond case study occurs as a result of the vertical discretization-simplified model's inability to appropriately assimilate the rich information content of the tritium observations. Generally, the observed pattern of simplification and resulting forecast bias implies that as the simplification of the model increases, the dangers of assimilating rich and diverse data types also grows. This result is highly relevant to decision-support modeling practitioners since all numerical models are gross simplifications of real environmental systems that they attempt to simulate. We refer the reader to Knowling et al. (2019) and White et al. (2020) 305 for a broader exploration of the consequences of model simplification (in the form of parameterization reduction and verticaldiscretization coarsening respectively) in terms of the decision-relevant forecast bias-variance trade-off and its implications for management decision making more generally.

Collectively, these results suggest that the assimilation of tritium and tritium-derived observations through history matching with an imperfect model should be strategic and approached with caution. It is recommended that these information-rich 310 observations should not indiscriminately be incorporated in a data assimilation framework, given that this study has shown that such an approach (i) may be of variable apparent benefit, depending on the forecast being made, and (ii) when using imperfect models, may produce far worse forecast outcomes than those that would have been arrived at without assimilating these observations at all. This recommendation is similar to those by Brynjarsdóttir and O'Hagan (2014) and He et al. (2018).

We consider this recommendation to be in stark contrast to the common belief what we believe is a common view among

315 practitioners that "calibrating to more data improves the model and its predictions", and therefore ; we therefore consider this recommendation to be of significant implication to decision-support environmental modeling practitioners.

Furthermore, we expect the above-mentioned issues associated with imperfect-model data assimilation to be relevant and largely transferrable to the assimilation of other environmental tracers, other information-rich observations and diverse data types more generally. This is because we consider the primary barrier to appropriate assimilation of tritium observation data

- 320 encountered in the second case study to be fundamental challenges associated with extracting appropriate information from spatially-discrete concentration observations when using upscaled or simplified representations of hydraulic properties within a regional-scale model that simulates tracer concentrations using the advection-dispersion equation (e.g., Zheng and Gorelick, 2003; Riva et al., 2008). To the extent that simulated outputs corresponding to observed tracer concentrations are sensitive to model details or parameters that are "missing" in a simplified model (e.g., White et al., 2014), parameter compensation
- 325 will occur (e.g., Clark and Vrugt, 2006). To the extent that the forecast of management interest is dependent on these biased parameter estimates, the forecast will also become biased, potentially leading to resource mismanagement. The ubiquitous nature of model error and the challenges in appropriately accounting for differences in, e.g., representative spatial scales between field observations and model-derived quantities, suggests that the ill-effects identified in this study such as history matching-induced bias are not unique to the specifics of our study (e.g., consideration of tritium as a tracer). The similar
- 330 findings and recommendations of Brynjarsdóttir and O'Hagan (2014) and He et al. (2018) in the statistics and petroleum reservoir disciplines, respectively, also supports the potential for the transferability in our findings and recommendations to data assimilation in other envrionmental modelling contexts.

If diverse and information-rich data such as tritium and MRT observations are available, and data assimilation through history matching is deemed necessary and/or appropriate, then a targeted modeling approach is needed that identifies which of these data are relevant to the forecast. This is critical to avoiding the ill-effects of model error in the context of decision support modeling (e.g., White et al., 2014; Knowling et al., 2019), as well as to avoid adding unnecessary complexity (through processes and parameters) needed to simulate the equivalent values of the diverse data for assimilation purposes, which may greatly increase the computational cost of the modeling analysis.

It should be noted, however, that even when the forecast is well "aligned" with observation data (i.e., the forecast is solution-340 space dependent), some degree of parameter compensation will inevitably occur—all models are gross simplifications and therefore model parameters do not perfectly represent real-world properties (e.g., Clark and Vrugt, 2006; White et al., 2014). However, if the data used for assimilation are commensurate with the forecasts, then the ill-effects of model error may be expected to be negligible (e.g., Doherty and Christensen, 2011; Watson et al., 2013).

The above findings and recommendations suggest that there is a significant need to identify better ways to assimilate diverse observation types including tracer concentration and tracer interpretation observations in numerical models for decision support. An enhanced ability to assimilate tracer observations, for example, will likely require increased model complexity (including advanced discretization, process representation and parameterization) to provide appropriate assimilation of rich and diverse data types that operate across a range of spatial and temporal scales commensurate with a given forecast.

However, an important and challenging compromise will be encountered: the need for enough model complexity to appro-350 priately assimilate rich and diverse observations, while simultaneously ensuring that this level of complexity does not preclude the application of formal data assimilation and uncertainty quantification techniques due to the associated numerical instability and excessive run times. The navagation of this trade-off is central to effective and efficient decision-support modeling practice. In the meantime, tracer data model assimilation should involve processing or transforming of concentrations into quantities that may be more useful and may guard against ill-effects of history matching imperfect models (e.g., by integrating observations in space and time) (e.g., Rasa et al., 2013; Knowling et al., 2019; White et al., 2020). 355

#### Appendix A: First-order second-moment (FOSM) methodology

This section provides a description of the FOSM approach used in the first case study to quantify uncertainty variance and assess data worth.

The posterior covariance matrix of uncertain model parameters  $\overline{\Sigma}_{\theta}$  can be approximated using the Schur complement (Golub 360 and Van Loan, 1996; Tarantola, 2005):

$$\overline{\Sigma}_{\theta} = \Sigma_{\theta} - \Sigma_{\theta} \mathbf{J}^T \left[ \mathbf{J} \Sigma_{\theta} \mathbf{J}^T + \Sigma_{\epsilon} \right]^{-1} \mathbf{J} \Sigma_{\theta}$$
(A1)

where  $\Sigma_{\theta}$  is the prior parameter covariance matrix, which is specified based on expert knowledge pertaining to site system characteristics,  $\Sigma_{\epsilon}$  is the epistemic observation noise covariance matrix (often assumed to have non-zero diagonal elements only), which includes the effects of model structural errors and measurement errors, and  $\mathbf{J}$  is the Jacobian matrix of partial first 365 derivatives (i.e., sensitivities) of simulated model outputs with respect to parameters. The Schur complement can be considered a linearized form of Bayes equation to estimate the second moment of the parameter and forecast posterior distribution (e.g., Goldstein and Wooff, 2007; Christensen and Doherty, 2008; Dausman et al., 2010).

Equation A1 assumes a linear relation between model parameters and simulated outputs (i.e., the sensitivities encapsulated within the J matrix is independent of the parameter values  $\theta$ ). It also assumes that parameter and epistemic uncertainty distributions are Gaussian (i.e., normal).

370

While the posterior parameter and forecast uncertainty variances yielded by FOSM may only be approximate (depending on the validity of the linear assumption), the computational efficiency with which a large number of different number of conditioning "experiments" can be performed is unparalleled—these experiments facilitate rapid evaluation of the worth of different types of observations to reduce forecast variance. In addition, a number of studies have shown support for its usage

375 especially in a relative second-moment sense (e.g., Dausman et al., 2010; Herckenrath et al., 2011; Knowling et al., 2019). The prior and posterior uncertainty variance surrounding a forecast  $\sigma_s^2$  can be expressed by mapping uncertainty from parameter to forecast "space". This is achieved by computing the sensitivity of the forecast to model parameters, comprising the vector y (i.e., a row of J). That is:

$$\sigma_s^2 = \mathbf{y}^T \boldsymbol{\Sigma}_{\boldsymbol{\theta}} \mathbf{y} \tag{A2}$$

380 and

$$\overline{\sigma}_s^2 = \mathbf{y}^T \overline{\boldsymbol{\Sigma}}_{\boldsymbol{\theta}} \mathbf{y} \tag{A3}$$

The worth of data, expressed as a percentage, is given by:

$$\% DW = \frac{|\sigma_{\pm obs}^2 - \sigma_{base}^2|}{\min\{\sigma_{base}^2, \sigma_{\pm obs}^2\}} \times 100 \tag{A4}$$

385

where  $\sigma_{\pm obs}^2$  is the increase/decrease in forecast uncertainty variance as a result of the removal/addition of one or more observations or observation groups used for parameter conditioning, respectively, and  $\sigma_{base}^2$  is either the forecast uncertainty calculated on the basis of all observation data/zero observation data, depending on whether data worth is being quantified by adding or removing observations.

Herein, we quantify %DW as a result of both the removal and addition of observation groups. We primarily focus on %DW values based on the removal of an observation group from an otherwise full observation dataset available for assimilation,
given that these values reflect the unique (i.e., uncorrelated) information content of observations. However, the difference between %DW values arising from these different data-worth quantification approaches is used herein to comment on the level of information uniqueness/redundancy within observation groups.

It is important to note that each FOSM-based data worth assessment is conducted with respect to a single forecast (notwithstanding that we evaluate the worth of different observation data with respect to a number of different forecasts). We consider this to be a side-benefit of this approach, especially given the need for decision-support modeling to be undertaken in a forecasttargeted manner, as discussed recently by White (2017).

*Author contributions.* MJK, JTW and CRM contributed to the concept. MJK and JTW undertook the modeling analyses. MJK prepared the manuscript with input from JTW. JTW and CRM contributed to the manuscript preparation. PR and KH contributed to the underlying Heretaunga Plains models.

400 Competing interests. The authors declare that they have no conflict of interest.

*Acknowledgements.* This research was performed as part of both the Te Whakaheke o te Wai and Smart Models for Aquifer Management Programmes, funded by the Ministry of Business, Innovation and Employment (New Zealand), with co-funding from Hawke's Bay Regional Council and Waikato Regional Council. The authors wish to thank Ty Ferre, Chris Turnadge and the anonymous reviewer for their helpful comments.

#### 405 References

- André, L., Franceschi, M., Pouchan, P., and Atteia, O.: Using geochemical data and modelling to enhance the understanding of groundwater flow in a regional deep aquifer, Aquitaine Basin, south-west of France, Journal of Hydrology, 305, 40 – 62, https://doi.org/https://doi.org/10.1016/j.jhydrol.2004.08.027, http://www.sciencedirect.com/science/article/pii/S002216940400407X, 2005.
- 410 Bedekar, V., Morway, E., Langevin, C., and Tonkin, M.: MT3D-USGS version 1: A U.S. Geological Survey release of MT3DMS updated with new and expanded transport capabilities for use with MODFLOW, U.S. Geological Survey Techniques and Methods 6-A53, p. 69, 2016.
  - Beyer, M., Morgenstern, U., and Jackson, B.: Review of techniques for dating young groundwater (<100 years) in New Zealand, Journal of Hydrology (New Zealand), 53, 93–111, https://doi.org/10.2307/43945058, http://www.jstor.org/stable/43945058, 2014.
- 415 Brynjarsdóttir, J. and O'Hagan, A.: Learning about physical parameters: The importance of model discrepancy, Inverse problems, 30, 114 007, 2014.
  - Cartwright, I. and Morgenstern, U.: Constraining groundwater recharge and the rate of geochemical processes using tritium and major ion geochemistry: Ovens catchment, southeast Australia, Journal of Hydrology, 475, 137 – 149, https://doi.org/https://doi.org/10.1016/j.jhydrol.2012.09.037, http://www.sciencedirect.com/science/article/pii/S0022169412008529, 2012.
- 420
  - Christensen, S. and Doherty, J.: Predictive error dependencies when using pilot points and singular value decomposition in groundwater model calibration, Advances in Water Resources, 31, 674 700, https://doi.org/https://doi.org/10.1016/j.advwatres.2008.01.003, 2008.
  - Clark, M. P. and Vrugt, J. A.: Unraveling uncertainties in hydrologic model calibration: Addressing the problem of compensatory parameters, Geophysical Research Letters, 33, https://doi.org/10.1029/2005GL025604, 2006.
- 425 Dausman, A., Doherty, J., Langevin, C., and Sukop, M.: Quantifying data worth toward reducing predictive uncertainty, Ground Water, 48, 729–740, 2010.

Doherty, J. and Welter, D.: A Short Exploration of Structural Noise, Water Resources Research, 46, 2010.

- 430 Doherty, J. E.: Ground water model calibration using pilot points and regularization, Ground Water, 41, 170–177, 2003.Doherty, J. E.: PEST and its utility support software, Theory, Watermark Numerical Publishing, 2015.
  - Fienen, M. N., Doherty, J. E., Hunt, R. J., and Reeves, H. W.: Using prediction uncertainty analysis to design hydrologic monitoring networks: Example applications from the Great Lakes water availability pilot project, U.S. Geological Survey Scientific Investigation Report 2010-5159, p. 44, 2010.
- 435 Ginn, T. R., Haeri, H., Massoudieh, A., and Foglia, L.: Notes on Groundwater Age in Forward and Inverse Modeling, Transport in Porous Media, 79, 117–134, https://doi.org/10.1007/s11242-009-9406-1, https://doi.org/10.1007/s11242-009-9406-1, 2009.

Goldstein, M. and Wooff, D.: Bayes linear statistics, theory and methods, John Wiley & Sons, 2007.

Golub, G. and Van Loan, C.: Matrix Computations, Johns Hopkins Studies in the Mathematical Sciences, Johns Hopkins University Press, http://books.google.com/books?id=mlOa7wPX6OYC, 1996.

440 Gusyev, M., Abrams, D., Toews, M., Morgenstern, U., and Stewart, M.: A comparison of particle-tracking and solute transport methods for simulation of tritium concentrations and groundwater transit times in river water, Hydrology and Earth System Sciences, 18, 3109, 2014.

Doherty, J. and Christensen, S.: Use of paired simple and complex models to reduce predictive bias and quantify uncertainty, Water Resources Research, 47, 2011.

- Gusyev, M. A., Toews, M., Morgenstern, U., Stewart, M., White, P., Daughney, C., and Hadfield, J.: Calibration of a transient transport model to tritium data in streams and simulation of groundwater ages in the western Lake Taupo catchment, New Zealand, Hydrology and Earth System Sciences, 17, 1217–1227, https://doi.org/10.5194/hess-17-1217-2013, 2013.
- 445 Han, D. M., Song, X. F., Currell, M. J., and Tsujimura, M.: Using chlorofluorocarbons (CFCs) and tritium to improve conceptual model of groundwater flow in the South Coast Aquifers of Laizhou Bay, China, Hydrological Processes, 26, 3614–3629, https://doi.org/10.1002/hyp.8450, https://onlinelibrary.wiley.com/doi/abs/10.1002/hyp.8450, 2012.
- Hansen, A. L., Refsgaard, J. C., Christensen, B. S. B., and Jensen, K. H.: Importance of including small-scale tile drain discharge in the calibration of a coupled groundwater-surface water catchment model, Water Resources Research, 49, 585–603, https://doi.org/10.1029/2011WR011783, https://agupubs.onlinelibrary.wiley.com/doi/abs/10.1029/2011WR011783, 2013.
- Harbaugh, A. W.: MODFLOW-2005, the U.S. Geological Survey modular ground-water model the Ground-Water Flow Process, vol. 6, 2005.
  - He, J., Reynolds, A. C., Tanaka, S., Wen, X.-H., and Kamath, J.: Calibrating Global Uncertainties to Local Data: Is the Learning Being Over-Generalized?, Society of Petroleum Engineers, https://doi.org/10.2118/191480-MS, 2018.
- 455 Herckenrath, D., Langevin, C. D., and Doherty, J. E.: Predictive uncertainty analysis of a saltwater intrusion model using null-space Monte Carlo, Water Resources Research, 47, n/a–n/a, https://doi.org/10.1029/2010WR009342, http://dx.doi.org/10.1029/2010WR009342, 2011.
  - Hunt, R. J., Feinstein, D. T., Pint, C. D., and Anderson, M. P.: The importance of diverse data types to calibrate a watershed model of the Trout Lake Basin, Northern Wisconsin, USA, Journal of Hydrology, 321, 286 296, https://doi.org/10.1016/j.jhydrol.2005.08.005, http://www.sciencedirect.com/science/article/pii/S0022169405003926, 2006.
- 460
  - Hunt, R. J., Doherty, J., and Tonkin, M. J.: Are Models Too Simple? Arguments for Increased Parameterization, Groundwater, 45, 254–262, https://doi.org/10.1111/j.1745-6584.2007.00316.x, 2007.
  - Kirchner, J. W., Feng, X., and Neal, C.: Catchment-scale advection and dispersion as a mechanism for fractal scaling in stream tracer concentrations, Journal of Hydrology, 254, 82 – 101, https://doi.org/https://doi.org/10.1016/S0022-1694(01)00487-5, http://www.sciencedirect.
- 465 com/science/article/pii/S0022169401004875, 2001.
  - Knowling, M. J., White, J. T., and Moore, C. R.: Role of model parameterization in risk-based decision support: An empirical exploration, Advances in Water Resources, 128, 59 – 73, https://doi.org/https://doi.org/10.1016/j.advwatres.2019.04.010, http://www.sciencedirect. com/science/article/pii/S0309170819300909, 2019.
    - Leray, S., de Dreuzy, J.-R., Bour, O., Labasque, T., and Aquilina, L.: Contribution of age data to the characterization of complex aquifers,
- 470 Journal of Hydrology, 464-465, 54 68, https://doi.org/https://doi.org/10.1016/j.jhydrol.2012.06.052, http://www.sciencedirect.com/ science/article/pii/S0022169412005537, 2012.
  - Li, H., Brunner, P., Kinzelbach, W., Li, W., and Dong, X.: Calibration of a groundwater model using pattern information from remote sensing data, Journal of Hydrology, 377, 120 – 130, https://doi.org/https://doi.org/10.1016/j.jhydrol.2009.08.012, http://www.sciencedirect.com/ science/article/pii/S0022169409004880, 2009.
- 475 Masbruch, M., Gardner, P., and Brooks, L.: Hydrology and numerical simulation of groundwater movement and heat transport in Snake Valley and surrounding areas, Juab, Millard, and Beaver Counties, Utah, and White Pine and Lincoln Counties, Nevada, https://doi.org/10.3133/sir20145103, 2014.
  - McDonnell, J. J., McGuire, K., Aggarwal, P., Beven, K. J., Biondi, D., Destouni, G., Dunn, S., James, A., Kirchner, J., Kraft, P., Lyon, S., Maloszewski, P., Newman, B., Pfister, L., Rinaldo, A., Rodhe, A., Sayama, T., Seibert, J., Solomon, K., Soulsby, C., Stewart, M., Tetzlaff,

- 480 D., Tobin, C., Troch, P., Weiler, M., Western, A., Wörman, A., and Wrede, S.: How old is streamwater? Open questions in catchment transit time conceptualization, modelling and analysis, Hydrological Processes, 24, 1745–1754, https://doi.org/10.1002/hyp.7796, https: //onlinelibrary.wiley.com/doi/abs/10.1002/hyp.7796, 2010.
  - Michael, H. A. and Voss, C. I.: Estimation of regional-scale groundwater flow properties in the Bengal Basin of India and Bangladesh, Hydrogeology Journal, 17, 1329–1346, https://doi.org/10.1007/s10040-009-0443-1, https://doi.org/10.1007/s10040-009-0443-1, 2009.
- 485 Moore, C. and Doherty, J. E.: Role of the calibration process in reducing model predictive error, Water Resources Research, 41, 1–14, 2005. Morgan, L. K., Werner, A. D., and Simmons, C. T.: On the interpretation of coastal aquifer water level trends and water balances: A precautionary note, Journal of Hydrology, 470-471, 280 – 288, https://doi.org/https://doi.org/10.1016/j.jhydrol.2012.09.001, http://www. sciencedirect.com/science/article/pii/S0022169412007494, 2012.
- Morgenstern, U. and Daughney, C. J.: Groundwater age for identification of baseline groundwater quality and impacts of land use intensification The National Groundwater Monitoring Programme of New Zealand, Journal of Hydrology, 456-457, 79 –
   93, https://doi.org/https://doi.org/10.1016/j.jhydrol.2012.06.010, http://www.sciencedirect.com/science/article/pii/S0022169412004933, 2012.
  - Morgenstern, U., Stewart, M. K., and Stenger, R.: Dating of streamwater using tritium in a post nuclear bomb pulse world: continuous variation of mean transit time with streamflow, Hydrology and Earth System Sciences, 14, 2289–2301, https://doi.org/10.5194/hess-14-2289-2010, https://www.hydrol-earth-syst-sci.net/14/2289/2010/, 2010.
  - Morgenstern, U., Begg, J., van der Raaij, R., Moreau, M., Martindale, H., Daughney, C., Franzblau, R., Stewart, M., Knowling, M., Toews, M., Trompetter, V., Kaiser, J., and Gordon, D.: Heretaunga Plains aquifers : groundwater dynamics, source and hydrochemical processes as inferred from age, chemistry, and stable isotope tracer data, https://doi.org/10.21420/G2Q92G, 2018.
- Niswonger, R., Panday, S., and Ibaraki, M.: MODFLOW-NWT, A Newton formulation for MODFLOW-2005, U.S. Geological Survey
   Techniques and Methods 6-A37, p. 44, 2011.
  - Oehlmann, S., Geyer, T., Licha, T., and Sauter, M.: Reducing the ambiguity of karst aquifer models by pattern matching of flow and transport on catchment scale, Hydrology and Earth System Sciences, 19, 893–912, https://doi.org/10.5194/hess-19-893-2015, https://www.hydrol-earth-syst-sci.net/19/893/2015/, 2015.
- Oliver, D. S. and Alfonzo, M.: Calibration of imperfect models to biased observations, Computational Geosciences, 22, 145–161, https://doi.org/10.1007/s10596-017-9678-4, https://doi.org/10.1007/s10596-017-9678-4, 2018.
  - Pollock, D. W.: User guide for MODPATH version 6—A particle-tracking model for MODFLOW: U.S. Geological Survey Techniques and Methods, U.S. Dept. of the Interior, U.S. Geological Survey Reston, Va, version 6. edn., 2012.
- Rajanayaka, C. and Fisk, L.: IRRIGATION WATER DEMAND & LAND SURFACE RECHARGE ASSESS-MENT FOR HERETAUNGA PLAINS, https://www.hbrc.govt.nz/assets/Document-Library/Publications-Database/
   Aqualinc-Irrigation-water-demand-land-surface-recharge-assessment-Heretaunga-Plains-20180713.pdf, 2018.
  - Rakowski, P. and Knowling, M.: Heretaunga aquifer system groundwater model development report, https://www.hbrc.govt.nz/assets/ Document-Library/Publications-Database/4997-Heretaunga-Model-Groundwater-Development-Report.pdf, 2018.
    - Rasa, E., Foglia, L., Mackay, D. M., and Scow, K. M.: Effect of different transport observations on inverse modeling results: case study of a long-term groundwater tracer test monitored at high resolution, Hydrogeology Journal, 21, 1539–1554, https://doi.org/10.1007/s10040-
- 515 013-1026-8, https://doi.org/10.1007/s10040-013-1026-8, 2013.

495

Riva, M., Guadagnini, A., Fernandez-Garcia, D., Sanchez-Vila, X., and Ptak, T.: Relative importance of geostatistical and transport models in describing heavily tailed breakthrough curves at the Lauswiesen site, Journal of Contaminant Hydrology, 101, 1 – 13, https://doi.org/https://doi.org/10.1016/j.jconhyd.2008.07.004, http://www.sciencedirect.com/science/article/pii/S016977220800106X, 2008.

- 520 Sanford, W.: Calibration of models using groundwater age, Hydrogeology Journal, 19, 13–16, 2011.
  - Sanford, W. E., Plummer, L. N., McAda, D. P., Bexfield, L. M., and Anderholm, S. K.: Hydrochemical tracers in the middle Rio Grande Basin, USA: 2. Calibration of a groundwater-flow model, Hydrogeology Journal, 12, 389–407, https://doi.org/10.1007/s10040-004-0326-4, https://doi.org/10.1007/s10040-004-0326-4, 2004.
  - Schilling, O. S., Cook, P. G., and Brunner, P.: Beyond Classical Observations in Hydrogeology: The Advantages of Including Exchange Flux,
- 525 Temperature, Tracer Concentration, Residence Time, and Soil Moisture Observations in Groundwater Model Calibration, Reviews of Geophysics, 57, 146–182, https://doi.org/10.1029/2018RG000619, https://agupubs.onlinelibrary.wiley.com/doi/abs/10.1029/2018RG000619, 2019.
  - Shmueli, G.: To Explain or to Predict?, Statist. Sci., 25, 289–310, https://doi.org/10.1214/10-STS330, https://doi.org/10.1214/10-STS330, 2010.
- 530 Siade, A., Prommer, H., Suckow, A., and Raiber, M.: Using Numerical Groundwater Modelling to Constrain Flow Rates and Flow Paths in the Surat Basin through Environmental Tracer Data, https://doi.org/10.25919/5b8055bfe3ea5, 2018.
  - Stewart, M. K. and Thomas, J. T.: A conceptual model of flow to the Waikoropupu Springs, NW Nelson, New Zealand, based on hydrometric and tracer 18 0, Cl, 3 H and CFC) evidence, Hydrology and Earth System Sciences, 12, 1–19, https://doi.org/10.5194/hess-12-1-2008, 2008.
- 535 Tarantola, A.: Inverse problem theory and methods for model parameter estimation, SIAM, 2005.
  - Turnadge, C. and Smerdon, B. D.: A review of methods for modelling environmental tracers in groundwater: advantages of tracer concentration simulation, Journal of Hydrology, 519, 3674–3689, 2014.

Watson, T. A., Doherty, J. E., and Christensen, S.: Parameter and predictive outcomes of model simplification, Water Resources Research, https://doi.org/10.1002/wrcr.20145, http://dx.doi.org/10.1002/wrcr.20145, 2013.

540 White, J. T.: Forecast First: An Argument for Groundwater Modeling in Reverse, Groundwater, 55, 660–664, https://doi.org/10.1111/gwat.12558, http://dx.doi.org/10.1111/gwat.12558, 2017.

White, J. T.: A model-independent iterative ensemble smoother for efficient history-matching and uncertainty quantification in very high dimensions, Environmental Modelling & Software, https://doi.org/https://doi.org/10.1016/j.envsoft.2018.06.009, http://www.sciencedirect. com/science/article/pii/S1364815218302676, 2018.

- 545 White, J. T., Doherty, J. E., and Hughes, J. D.: Quantifying the predictive consequences of model error with linear subspace analysis, Water Resources Research, 50, 1152–1173, https://doi.org/10.1002/2013WR014767, http://dx.doi.org/10.1002/2013WR014767, 2014.
  - White, J. T., Fienen, M. N., and Doherty, J. E.: A python framework for environmental model uncertainty analysis, Environmental Modelling and Software, 85, 217 – 228, https://doi.org/10.1016/j.envsoft.2016.08.017, 2016.
- White, J. T., Knowling, M. J., and Moore, C. R.: Consequences of model simplification in risk-based decision making: An analysis
   of groundwater-model vertical discretization, Groundwater, https://doi.org/10.1111/gwat.12957, http://dx.doi.org/10.1111/gwat.12957, 2020.
  - Wilding, T. K.: Heretaunga Springs: Gains and losses of stream flow to groundwater on the Heretaunga Plains, 2017.
  - Zell, W. O., Culver, T. B., and Sanford, W. E.: Prediction uncertainty and data worth assessment for groundwater transport times in an agricultural catchment, Journal of Hydrology, 561, 1019 1036, https://doi.org/https://doi.org/10.1016/j.jhydrol.2018.02.006, 2018.

- 555 Zheng, C. and Gorelick, S. M.: Analysis of Solute Transport in Flow Fields Influenced by Preferential Flowpaths at the Decimeter Scale, Groundwater, 41, 142–155, https://doi.org/10.1111/j.1745-6584.2003.tb02578.x, https://onlinelibrary.wiley.com/doi/abs/10.1111/ j.1745-6584.2003.tb02578.x, 2003.
  - Zuber, A., Różański, K., Kania, J., and Purtschert, R.: On some methodological problems in the use of environmental tracers to estimate hydrogeologic parameters and to calibrate flow and transport models, Hydrogeology journal, 19, 53–69, 2011.