1 Land-atmosphere interactions in the tropics – a review 2 3 Pierre Gentine Department of Earth and Environmental Engineering, 4 5 Earth Institute 6 Columbia University, New York, NY, USA 7 8 Adam Massmann 9 Department of Earth and Environmental Engineering, 10 Earth Institute 11 Columbia University, New York, NY, USA 12 13 Benjamin R. Lintner 14 Department of Environmental Sciences 15 Rutgers, The State University of New Jersey, New Brunswick, NJ, USA 16 17 Sayed Hamed Alemohammad 18 Department of Earth and Environmental Engineering, 19 Earth Institute, 20 Columbia University, New York, NY, USA 21 22 Rong Fu 23 Department of Atmospheric and Ocean Sciences 24 University of California, Los Angeles, Los Angeles, CA, USA 25 26 Julia K. Green 27 Department of Earth and Environmental Engineering, 28 Earth Institute, 29 Columbia University, New York, NY, USA 30 31 Daniel Kennedy

Department of Earth and Environmental Engineering, Earth Institute, Columbia University, New York, NY, USA Jordi Vilà-Guerau de Arellano Meteorology and Air Quality Group Wageningen University, Wageningen, the Netherlands Revised for HESS, 31 July 2019 Corresponding author address: Pierre Gentine, Department of Earth and Environmental Engineering, Columbia University, NY 10027, USA. E-mail: pg23288@columbia.edu Phone number: +1-212-854-7287

ABSTRACT

50

51

52

53

54

55

56

57

58

59

60

61

62

63

64

65

66

67

The continental tropics play a leading role in the terrestrial energy, water, and carbon cycles. Land-atmosphere interactions are integral in the regulation of these fluxes across multiple spatial and temporal scales over tropical continents. We review here some of the important characteristics of tropical continental climates and how land-atmosphere interactions regulate them. Along with a wide range of climates, the tropics manifest a diverse array of land-atmosphere interactions. Broadly speaking, in tropical rainforest climates, light and energy are typically more limiting than precipitation and water supply for photosynthesis and evapotranspiration, whereas in savanna and semi-arid climates, water is the critical regulator of surface fluxes and land-atmosphere interactions. We discuss the impact of the land surface, how it affects shallow and deep clouds and how these clouds in turn can feed back to the surface by modulating surface radiation and precipitation. Some results from recent research suggest that shallow clouds may be especially critical to land-atmosphere interactions. On the other hand, the impact of land surface conditions on deep convection appears to occur over larger, non-local, scales and may be a more relevant land-atmosphere feedback mechanism in transitional dry to wet regions and climate regimes.

1 Introduction

- The Tropics play a substantial role in regulating the global hydrologic and carbon cycles.
- 69 Tropical rainforests are one of the main terrestrial carbon sinks [Nakicenovic, 2000;
- 70 Friedlingstein et al., 2006] but their projected responses to a warming climate remain
- 71 unclear because of uncertainties associated with the representation of abiotic and biotic
- 72 processes in models as well as confounding factors such as deforestation and changes in
- 13 land use and land cover [Wang et al., 2009; Davidson et al., 2012; Fu et al., 2013;
- 74 Saatchi et al., 2013; Hilker et al., 2014; Boisier et al., 2015; Doughty et al., 2015; Gatti
- 75 et al., 2015; Knox et al., 2015; Saleska et al., 2016]. The ecosystems of tropical
- 76 monsoonal and seasonal wet-dry climates are also important contributors to the global
- carbon cycle, especially with respect to the interannual variability of the tropical
- 78 terrestrial carbon sink [Poulter et al., 2014; Jung et al., 2017; Green et al., 2019].

Some regions of the tropics have been further identified as hotspots in which land-atmosphere interactions modify the climate [Dirmeyer et al., 2011; Koster et al., 2011; Green et al., 2017] either locally, i.e. at horizontal scales on the order of a few boundary layer heights, regionally, at scales up to a few hundreds of kilometers, or at larger scales, over several of thousands of kilometers, through coupling between the surface and the overlying atmosphere [Lintner and Neelin, 2009]. These interactions may in turn dramatically affect the future state of rainforests [Cox et al., 2004].

While tropical land-atmosphere interactions are often examined through the lens of coupling between land surface states (e.g., soil moisture) and rainfall, other aspects of the coupling are also important. For example, even under nonprecipitating conditions, surface radiation, temperature and vapor pressure deficit (VPD) may be altered [Lawton et al., 2001; Pielke et al., 2016; Green et al., 2017] through coupling with clouds, aerosols and shallow (non-precipitating) convection [Avissar and Nobre, 2002; Medvigy et al., 2011; Seneviratne, 2013; Cook et al., 2014; Guillod et al., 2015; Krakauer et al., 2016; Martin et al., 2016; Green et al., 2017; Khanna et al., 2017; Martin et al., 2017; Thiery et al., 2017; Vogel et al., 2017]. In addition, tropical forests can exhibit important variations in canopy photosynthetic capacity with new leaves [Lopez et al., 2016; Saleska et al., 2003, 2016]. These variations can further feed back onto the atmosphere on seasonal time scales [Green et al., 2017]. It is clear that the tropical energy, water, and carbon cycles cannot be understood in isolation; rather, the interactions among these cycles are essential. For example, knowledge of such interactions must be taken into account to ascertain whether the terrestrial tropics will act as a future carbon sink or source [Zhang et al., 2015; Swann et al., 2015].

The two-way interactions that occur between the land surface and overlying atmosphere represent one of the more uncertain aspects of the terrestrial climate system, particularly in the Tropics [Betts and Silva Dias, 2010]. While the land surface is widely recognized as integral to the occurrence of important tropical climate phenomena such as monsoons [Zeng and Neelin, 1999; Zeng et al., 1999], isolating and quantifying its precise role remains elusive. Indeed, such efforts have frequently been hampered by the paucity of

observational data, not to mention the complex and multiple pathways through which land-atmosphere interactions can take place.

112113

114

115

116

117

118

119

120

121

122

123

124

125

126

127

128

129

130

131

110

111

Several notable field campaigns have been conducted in the tropics with the purpose of advancing knowledge of land-atmosphere interactions. One of the most well-known campaigns was the Large-Scale Biosphere-Atmosphere Experiment in Amazonia (LBA) [Avissar et al., 2002; Keller et al., 2004], which aimed at refining our understanding of climatological, hydrological, biogeochemical and ecological processes of the Amazon and their linkages, in addition to the anthropogenic impacts (e.g., land-use land cover changes and deforestation) on these. Among many other topics, LBA generated fundamental insights on the structure of the tropical atmosphere, processes generating precipitation, and the seasonal variability of surface turbulent fluxes in tropical rainforests [Avissar and Nobre, 2002; Betts et al., 2002; Laurent et al., 2002; Machado and Laurent, 2002; Acevedo et al., 2004; Khairoutdinov and Randall, 2006; Fitzjarrald, 2007; Juárez et al., 2007; Restrepo-Coupe et al., 2013]. One thrust of LBA research sought to isolate the effect of deforestation on precipitation, both in a local context as well as remotely via teleconnections [Avissar et al., 2002; Werth and Avissar, 2002]. Such research has pointed to deforestation decreasing precipitation, albeit with uncertain magnitude and dependence on the spatial scales involved. Even now, two decades after the inception of LBA, the relationship between tropical deforestation and precipitation remains uncertain, despite progress with respect to key processes such as vegetation access to deep water in the dry season [Oliveira et al. 2005], and modulation of energy availability for photosynthesis via cloud cover [Betts and Dias, 2010].

132133

134

135

136

137

138

139

140

Another field campaign, the African Monsoon Multidisciplinary Analysis (AMMA) campaign, focused on the West African monsoon system, especially the Sahel transition zone [Redelsperger et al., 2006; Boone et al., 2009b]. Building on previous field work in the region [e.g. HAPEX-Sahel, Gourtorbe et al. 1993], AMMA generated fundamental understanding of mesoscale convective systems and surface processes [Lebel et al., 2009; Taylor et al., 2009; Boone et al., 2009a; Lohou et al., 2010; Couvreux et al., 2011a; 2011b]. More recently, the 2014-2015 Green Ocean Amazon (GO-Amazon) campaign

[Martin et al., 2016] sought to quantify the impact of atmospheric composition and aerosols under clean and polluted conditions on cloud formation and radiation over the Amazon basin, as well as on shallow to deep convection development [Anber et al., 2015a; Tang et al., 2016; Giangrande et al., 2017].

The remainder of this review article is organized as follows. In sections 2-4, we introduce some fundamental considerations of the climate system components necessary for understanding tropical land-atmosphere interactions, including convection, clouds, and rainfall (Section 2), surface turbulent fluxes (Section 3), and vegetation and ecosystem processes (Section 4). We then synthesize prior work on tropical land-atmosphere interactions from both local and non-local perspectives (Section 5). We close this review (Section 6) by highlighting what we view as the outstanding issues, challenges, and knowledge gaps for tropical land-atmosphere interactions. For example, we argue that shallow cloud feedback and its impact on radiation has received too little attention compared to precipitation feedback, in rainforests especially.

2 Convection, clouds, and rainfall in the Tropics

The net radiative heating of the atmosphere in the global tropics—arising from the top-of-the-atmosphere imbalance of net incoming solar (shortwave) radiation exceeding outgoing terrestrial (longwave) radiation—leads to one of the defining hallmarks of the tropics, namely very high rain rates. This is not to say, of course, that rainfall in the tropics is high everywhere or at all times, as climates within the tropics can be both wet and dry. Indeed, many of earth's desert regions are found on the margins of the tropics, and apart from deserts, parts of the tropics may experience very dry conditions seasonally. In this review, we will exclude consideration of deserts and focus on the humid tropics.

2.1 Shallow vs. deep convection

The distinction between shallow and deep convection remains imprecise, as these have been regarded as both fundamentally distinct or as a continuum, in both observations and model convection parameterizations [Khairoutdinov and Randall, 2006; Bretherton and

- 171 Park, 2009; Park and Bretherton, 2009; Rio et al., 2009; Wu et al., 2009; Del Genio and
- Wu, 2010; Hohenegger and Bretherton, 2011; Böing et al., 2012; D'Andrea et al., 2014;
- 173 Rochetin et al., 2014b]. We will loosely refer to shallow convection as convection
- 174 confined below the freezing level (typically less than 3km deep) and comprising non-
- precipitating clouds small characteristic motion scales (typically less than a km in the
- 176 horizontal).

177

- An important point is that shallow convection is frequently generated by thermals rooted
- in the boundary layer and is thus ultimately related to surface sensible (H) and latent heat
- 180 (LE) flux and their partitioning [Gentine et al., 2013a; 2013b; de Arellano et al., 2014;
- 181 Tawfik et al., 2014, 2015a,b]. Within the Amazon, shallow convection and associated
- 182 clouds frequently occur over the vegetated surface, while over cooler and more humid
- river basins, shallow clouds are virtually absent [Gentine et al., 2013a; Rieck et al., 2014;
- 184 2015; see also Figure 1]. In addition, shallow convection is strongly influenced by the
- diurnal cycle of surface radiation and surface turbulent heat fluxes [Gentine et al., 2013a;
- 186 2013b; de Arellano et al., 2014].

187

- 188 On the other hand, we use the term deep convection in association with deep,
- precipitating clouds. Deep convection may be triggered by a suite of thermodynamic or
- dynamic processes, including: boundary layer thermals [D'Andrea et al., 2014; Guillod et
- 191 al., 2014; Rochetin et al., 2014a; 2014b; Anber et al., 2015a], radiative destabilization
- 192 [Anber et al., 2015b], cold pools (cold density currents due to rain evaporation that cools
- the air within precipitating downdrafts) [Engerer et al., 2008; Del Genio and Wu, 2010;
- 194 Böing et al., 2012; Feng et al., 2015; Torri et al., 2015; Gentine et al., 2016; Heever,
- 195 2016; Drager and van den Heever, 2017] forced vertical motions such as via mesoscale
- and large-scale circulations [Werth and Avissar, 2002; Roy et al., 2003] or propagating
- tropical wave activity [Kuang, 2008; 2010]. As such, deep convection may be viewed as
- less dependent on the surface state compared to shallow convection.

199

- 200 Over the central Amazon a large fraction of wet season precipitation occurs during the
- 201 nighttime (Figure 2). Moreover, during the daytime in both the dry and the wet seasons,

the diurnal cycle reflects not only locally surface-triggered deep convection [Khairoutdinov and Randall, 2006; Ghate and Kollias, 2016] but also propagating mesoscale convective systems and squall lines throughout the Amazon basin [Greco et al., 1990; Ghate and Kollias, 2016; Rickenbach et al., 2002]. However, during the dry season, precipitation occurs more frequently with the "popcorn type" deep convection that is more locally triggered and thus directly related to the state of the land surface [Ghate and Kollias, 2016] (see an example here https://youtu.be/c2-iquZziPU). While shallow convection does not produce much rainfall, it exerts significant influence on deep convection through its control on surface radiative fluxes and on transport of moisture into the lower troposphere. More discussion will be given in Section 4.2.

2.2 Considerations for modeling tropical clouds, convection, and rainfall

Current generation climate models struggle to represent both shallow and deep convection over continents and their transitions [Guichard et al., 2004; Bechtold et al., 2013; Yin et al., 2013; D'Andrea et al., 2014; Couvreux et al., 2015], especially in the tropics, as they exhibit substantial errors in the phasing and intensity of both the diurnal and seasonal cycles of convection [Bechtold et al., 2013], as well as biases in the climatological distribution of rainfall over land. For example, over the Amazon, many climate models underestimate surface precipitation, evapotranspiration, and specific humidity [Yin et al., 2013], with the dry bias in moisture extending upwards into the lower free troposphere [Lintner et al., 2017]. Such biases may reflect deficiencies or errors in how convection is represented in models [Yano and Plant, 2012; Stevens and Bony, 2013; Bechtold et al., 2014]. Indeed, in current generation climate models, cloud processes occur at scales smaller than resolved grid-scale prognostic variables and therefore need to be parameterized, i.e. represented as a function of the resolved-scale variables. This is important as it means that climate models do not explicitly represent the small-scale convective physics of the climate system. Evaluation of model performance for the Central Amazon can be found in Adams et al. [2013, 2015, 2017].

Cloud resolving models (CRMs) that include explicit convection at scales of ~1km alleviate many of the biases evident in coarser-scale, parameterized convection climate

models, especially in terms of the diurnal cycle of convection or the sign and magnitude of the feedbacks between deep convection and surface evaporative fraction [Grabowski 1999, Taylor et al., 2013; Anber et al., 2015a]. Nonetheless, due to convective wave coupling in the Tropics, a simple prescription of lateral boundary conditions in small-domain CRMs may be problematic, as the convective scales ultimately interact with and are coupled to planetary scales. With a sufficiently large domain and fine enough resolution, coupling between the convective scales and planetary scales may be explicitly resolved, but simulations of this nature are likely to be computationally too expensive for many applications. However, techniques exist to represent the effect of large-scale dynamics on the convective scales, which, when combined with cloud resolving simulations, yield powerful tools for understanding land-atmosphere interactions in the tropics, as we elaborate further below.

3 Surface turbulent fluxes in the Tropics

A major component of land-atmosphere interactions considered is related to surface turbulent fluxes and associated momentum, energy, water and trace gases exchanges between the land surface and atmosphere [Goulden et al., 2004; Fisher et al., 2009; Restrepo-Coupe et al., 2013]. Surface turbulent flux measurements are usually obtained from eddy-covariance methods, typically located above the canopy [Baldocchi et al., 2001]. Observing turbulent fluxes is challenging in tropical environments given logistics, cost, maintenance, and harsh environmental factors such as intense rainfall, high wind, and relative humidity, which impact sensors [Campos et al., 2009; Da Rocha et al., 2009; Restrepo-Coupe et al., 2013; Zahn et al., 2016; Chor et al., 2017; Gerken et al., 2017]. In light of these challenges, it is perhaps not surprising that even the best estimates of surface turbulent fluxes manifest large uncertainties [Mueller et al., 2011].

Apart from site level measurements, which are limited to a small number of locations around the tropics, remote sensing observations can provide indirect information about surface turbulent fluxes and other relevant quantities over tropical land regions. Remote sensing observations are useful for generalizing and comparing fluxes across the tropics,

even if they are not as direct as site level measurements. Yet, there are considerable uncertainties in remote sensing and reanalysis estimates of rainfall [Washington et al., 2013; Levy et al., 2017], radiation [Jimenez et al., 2011], and surface turbulent fluxes [Jung et al., 2009; Alemohammad et al., 2016] and especially in terms of upscaling point observations to larger areas as those measurements are fundamentally indirect.

268269

270

271

272

273

274

275

276

277

278

279

280

281

282

283

284

285

286

287

288

289

290

263

264

265

266

267

While direct, satellite-based retrievals of carbon (e.g., gross primary production (GPP)) and water fluxes would be most suitable for the study of tropical land-atmosphere interactions, such retrievals are beyond current remote sensing capabilities. However, some recent work demonstrates that existing satellite observations, especially Solar-Induced Fluorescence (SIF), may be leveraged to remotely assess surface turbulent fluxes in the tropics. In contrast to the normalized difference vegetation index (NDVI) or many other vegetation indices which are indirect byproducts of photosynthesis [Morton et al., 2014], SIF (at the leaf scale) is directly related to the ecosystem-scale photosynthesis rate, providing important information on the impact of stressors on photosynthesis and is available from existing remote sensing platforms [Frankenberg et al., 2011; Joiner et al., 2011; Frankenberg et al., 2012; Joiner et al., 2013; Frankenberg et al., 2014; Guanter et al., 2014; Lee et al., 2015; Duveiller and Cescatti, 2016; Liu et al., 2017; Thum et al., 2017; Alexander et al., 2017]. SIF is thus an important indicator of the rates of photosynthesis and transpiration through stomatal (small pores at the leaf surface) regulation [Alemohammad et al., 2017; Pagán et al., 2019]. Indeed, during photosynthesis plants take up CO₂ from the atmosphere while releasing water to the atmosphere through stomata. We note that recent developments in observations of SIF seem to indicate that the major fraction of the SIF signal might be related to chlorophyll photosynthetically active radiation and that changes in SIF yield (equivalent to light use efficiency) may account for only a small fraction of the observed SIF signal [Du et al., 2017]. This is still an open topic to better understand what is actually observed by SIF remote sensing.

291

292

293

Alemohammad et al. [2016] applied a machine learning algorithm based on remotely-sensed SIF, called WECANN (Water Energy and Carbon Artificial Neural Network) to

derive surface turbulent fluxes. WECANN reproduces exhibits reasonable interannual variability and its seasonality is constrained by the use of SIF [Alemohammad et al., 2016], yet like any other products it is not a direct observation of the fluxes, which are only available at sparse tower observations. WECANN performs well compared to eddy-covariance observations and has less uncertainty compared to many other retrievals (see [Alemohammad et al., 2017]).

Given the paucity of flux towers and associated surface flux measurements across the tropics, we use WECANN to calculate surface flux climatologies across the continental tropics. WECANN has been validated against available flux tower data and outperforms other products in terms of reproducing both the seasonality and interannual variability [Alemohammad et al., 2017]. While remote sensing retrievals are not perfect and cannot be considered the truth, they do provide spatially extensive data coverage, including regions with sparse (or no) site-level measurements (e.g., Congo). In what follows, we present climatologies of evapotranspiration (ET) and gross primary production (GPP) and compare these against precipitation (based on GPCP 1DD v1.2 [Huffman et al., 2001]) and net radiation (based on CERES SYN [Kato et al., 2013]) in order to understand the typical seasonal cycles of those energy, water, and carbon fluxes across the continental tropics.

We first focus on the main tropical rainforests and the northeastern savanna (Cerrado) region of Brazil (Figure 3). In the wetter part of the Amazon, net radiation, Rn, peaks in the dry season (August to November) (Figure 3) when precipitation (Figure 4) and cloud cover—especially shallow cloud cover, including fog—are reduced, [Anber et al., 2015a]. As a result of reduced dry season cloud cover, incident surface solar radiation increases, and both GPP (Figure 5) and ET (Figure 6) increase in the dry season (Figure 3). As discussed further in the next section, the forest in the climatologically wetter Amazon is primarily light limited, while water stress there is moderate in the dry season. The seasonal cycle is more pronounced for GPP than for ET (Figure 3): canopy photosynthetic regeneration [Lopez et al., 2016; Saleska et al., 2003, 2006, 2016] is an important factor affecting the seasonal cycle of GPP in rainforests potentially increasing

the maximum rate of GPP in the dry season. In addition, canopy evaporation (of intercepted rain) comprises a large fraction of total ET in the wet season [Scott et al., 1997; Oleson et al., 2008; Miralles et al., 2010; Sutanto et al., 2012; van Dijk et al., 2015; Andreasen et al., 2016] and partly compensates for reduced transpiration in the wet season. In fact, because of this compensation, the wettest parts of the Amazon exhibit weak ET seasonality. On the other hand, most land-surface models exaggerate water stress in the Amazon [Powell et al., 2013], and typically exhibit much lower rates of ET and GPP in the dry season and simulate opposite seasonality of net ecosystem exchange compared to observations [de Gonçalves et al., 2013; Alemohammad et al., 2016; 2017]. This exaggerated water stress results from incorrect access to deep soil water, whether due to limited groundwater representation [Maxwell and Condon, 2016], because of the functional relationship of the water stress representation which does not obey physical constraints (such as flow down potential gradients as in plant hydraulics models) [Kennedy et al., 2019] or simply because their assumed rooting depth is too shallow [Fan et al., 2017].

In contrast to the everwet western and central Amazon, over the Cerrado region of Northeastern Brazil, the seasonal cycles of Rn, precipitation, GPP and ET are much more pronounced, with a marked dry season (Figure 3). The seasonal cycle of GPP tracks precipitation, and water stress, exhibiting a strong increase during the wet season. Similarly, ET increases sharply in the wet season and then decreases more slowly than precipitation in the dry region (Figure 3). Conversely, net radiation increases sharply during the dry season. This region clearly exhibits a strong water stress response.

Turning to the Maritime Continent, rainfall is intense throughout the year and seasonality is modest, with a short peak in November to January (Figure 3). Much of the seasonal cycle is attributable to monsoon circulations, which are strongly influenced by topography and the land- and ocean-surface thermal contrast [Chang 2005]. The topography and the distribution of island land masses leads to strong local variability (Figure 4e) and pronounced diurnal cycles in convection are evident [Nitta, 1987; Hamada et al., 2008]. Additionally, the Madden Julian Oscillation, an important mode of

climate variability in the tropical Indo-Pacific with a lifecycle of 30-90 days, strongly impacts rainfall on intraseasonal timescales [Hidayat and Kizu, 2009]. Convective activity in the region also regulates the East Asian Monsoon [Huang and Sun, 1992]. The region is also influenced by topographic effects and land-see breeze interactions, which may impart considerable regional heterogeneity. Given the relatively constant regional-averaged precipitation with regular convection occurring over course of the annual cycle, ET and GPP remain near steady throughout the entire year in this mostly light limited environment (Figure 3).

The Congo basin exhibits two rainy seasons (Figure 3), with peaks in March-April-May and September-October-November, related to seasonal changes in moisture convergence associated with the African Easterly jet and Intertropical Convergence Zone (ITCZ) over the Atlantic [Washington et al., 2013]. Throughout the year, monthly-mean precipitation is much less than that observed over the Amazon or Indonesia. The seasonality of GPP and, to a lesser extent, ET tracks that of precipitation, with substantial decreases during the June to August dry season and even more pronounced reduction during the December to February period. This seasonality in GPP and ET (Figure 3) suggests that the Congo basin should exhibit substantially more water stress during dry seasons compared to the Amazon or Indonesian rainforests [Guan et al. 2015].

Integrated over the entire tropical latitudinal band, precipitation is highest in DJF and MAM when the wet season extends over most of the Amazon and adjacent savanna regions (Figure 4). This seasonal cycle of tropical-mean precipitation largely determines the seasonal cycle of GPP. GPP peaks during the wet season in South America, as GPP is highest in the savanna regions while GPP over the rainforest exhibits less seasonal variations (Figure 6). The seasonal pattern of ET resembles GPP (Figure 6). Indeed, the seasonality in ET reflects the combined influences of 1) the seasonality of water availability in drier, water-limited regions, 2) the seasonality of surface radiation in the wetter, more energy-limited portion of the Amazon and 3) changes in photosynthetic capacity thoughout the year. The seasonal cycle of sensible heat flux (Figure 7) largely follows water stress, especially in the rainforest where radiation remains high throughout

the year, with an increase during the dry season. Water stress is further apparent in the evaporative fraction, EF, the ratio of latent heat flux to the sum of latent and sensible heat fluxes (Figure 8). Tropically-averaged EF does not evolve much over the year; the modest seasonality may be understood in terms of variation of the latitudinal peak in radiation and compensation of decreased canopy interception by transpiration (because of increased net surface radiation) in the dry season. However, in transitional and dry regions, EF exhibits much more seasonal variation. The surface moist static energy flux, H+LE, shows some slight variations in SON and JJA but otherwise remains relatively steady across longitudes because of the compensation between the increased H and reduced ET in the dry season. In the dry to wet transition, SON, moist static energy flux exhibits an interesting peak at about -60 longitude (Figure 9) through the combined increase in radiation, due to reduced cloudiness, inducing higher sensible heat flux and maintained high ET rates.

Over tropical Africa, the precipitation is highest in JJAS during the wet phase of the West African Monsoon, with a secondary maximum in DJF corresponding to the Southern African Monsoon (Figure 4). Similarly the latitudinal-averaged GPP and ET increase during the West African Monsoon (Figure 5, Figure 6), accompanied by a strong decrease in sensible heat flux (Figure 7). In DJF the southern African Monsoon displays increased water flux (Figure 6) and photosynthesis tracking the increased rainfall (Figure 4). The Congo rainforest clearly exhibits two brief rainy seasons (Figure 3, Figure 8), with peaks in March-April-May and September-October-November (Figure 3) and displays substantial water stress and strong reduction in EF to values below 0.6 during the dry season (Figure 8).

4 Vegetation and ecosystem processes in the Tropics

We cannot understand tropical land-atmosphere interactions, not to mention the basic features of terrestrial tropical climate, without consideration of vegetation and ecosystem processes. Indeed, over land, what is viewed as the Tropics has traditionally been defined with vegetation and ecosystems implicitly considered, as in the Köppen climate

classification scheme [Köppen, 1884]. Under this scheme, the terrestrial Tropics is divided into three main *groups*—tropical rainforest, tropical monsoon, and tropical wet and dry (or savanna)—all of which are characterized by annual mean temperatures exceeding 18°C but which differ in terms of precipitation amount and seasonality.

One outstanding challenge in simulating tropical land regions is determining why most contemporary land-surface models incorrectly represent the wettest rainforest GPP and ET rates, their seasonal cycles, and how they relate to water stress? In the wettest tropical forests, such as the western portion of the Amazon or Indonesia, energy and light limit the rates of ET and GPP. It is thus reasonable to conclude that soil moisture and water stress should have minor effects in such regions, and consequently, that precipitation variability should not matter much. In fact, there exist sharp vertical gradients in the canopy (as well as at the surface of the soil in the dry season) in terms of light and water availability, along with nutrient allocation as well (Figure 10). Understory species receive only a small amount of mostly diffuse light. However, water is typically not limiting for low-canopy species, as relative humidity is high and VPD is low, leading to low stress on understory conductance [Leuning, 1995; Leuning et al., 1995; Wang and Leuning, 1998; Medlyn et al., 2011; 2012; Heroult et al., 2013].

On the other hand, tall canopy species receive a large amount of radiation, especially in the dry season, causing sunlit leaf warming and higher leaf VPD (e.g., Penman-Monteith equation) that lead to heat and water stress [Jardine et al., 2014]. Leaf and xylem water status are regulated by the relative demand of sap from transpiration, which depends on leaf VPD. It also depends on sap supply to the leaves, the rate of which is controlled by the xylem conductivity and which is high for tall tropical rainforest trees [Liu et al., 2019]. This conductivity is reduced by cavitation in the xylem (formulation of air bubbles blocking the ascent of sap flow from the roots to the leaves) [Martinez-Vilalta et al., 2014; Martinez-Vilalta and Garcia-Forner, 2016]. To avoid leaf desiccation and xylem cavitation stomatal closure is usually observed during peak daytime sunlight hours in rainforest top canopy species [Brodribb, 2003; Pons and Welschen, 2003; Zhang et al., 2013]. This limits the risk of leaf desiccation or xylem cavitation (Figure 11), in those

usually efficient xylems. This type of behavior with strong stomatal regulation appears to be typical in the tropical rainforests [Fisher et al., 2006; Konings and Gentine, 2016], even though this appears to contradict results from isotopic measurements showing that stomata remain relatively open [Ometto et al., 2006]. On seasonal time scales, this is modulated by the change in photosynthetic capacity of the canopy due to leaf flush and canopy regeneration [Saleska et al., 2003, 2006]. More work is needed to understand stomatal and canopy regulation of tropical rainforests in response to stressors, especially given the importance of rainforests in the global carbon cycle.

In tall canopy species the flow in the xylem from the roots may be limited as the xylem hydraulic conductivity is inversely proportional to height, though this is partially compensated by a more efficient xylem (higher specific conductivity) [Liu et al., 2019]. However, higher evaporative demand in the dry season and/or under anomalously dry conditions can only be partially be mitigated by the more efficient xylem and by the plant internal storage; stomatal shutdown may therefore be inevitable to avoid desiccation and xylem cavitation (Figure 11) [Dawson, 1993; Phillips et al., 1997; 2004; Lee et al., 2005; Oliveira et al., 2005; Phillips et al., 2008; Scholz et al., 2011; Zeppel et al., 2014; Konings and Gentine, 2016]. In summary, water stress in tropical rainforest canopy species may not primarily be due to soil water stress but rather to atmospheric demand or a combination of soil moisture stress and atmospheric demand. The reduction of leaf and xylem water potentials increase stress in the soil-plant continuum. Radiation, temperature and VPD are therefore essential to understand tropical wet forests dryness response.

Land-surface and ecosystem models, apart from a few exceptions [Xu et al., 2016; Kennedy et al., 2019], do not represent plant hydraulics and typically only rely on an empirical reduction of stomatal and ecosystem conductance, and therefore transpiration and GPP, as functions of root-averaged soil moisture or water potential (e.g., [Noilhan and Planton, 1989; Sellers et al., 1996a; 1996b; Ek, 2003; Boulet et al., 2007; Gentine et al., 2007; Ngo-Duc et al., 2007; Stoeckli et al., 2008; Balsamo et al., 2009; Boone et al., 2009a; Bonan et al., 2011; Lawrence et al., 2011; Niu et al., 2011; Bonan et al., 2012; Canal et al., 2014; Han et al., 2014; Naudts et al., 2014; De Kauwe et al., 2015; Chaney

et al., 2016; Chen et al., 2016; Haverd et al., 2016 among others). The root profile averaging of soil moisture or water potential to define water stress exaggerates the impact of surface drying, as in reality deeper roots may still effectively transport water to the plant xylem even if surface roots experience dry conditions and therefore can maintain overall high rates of GPP and transpiration.

484

485

486

487

488

489

490

491

492

493

494

495

496

497

498

499

500

501

479

480

481

482

483

The inclusion of plant hydraulics in tall canopy species leads to strong differentiation between leaf (and upper xylem) and soil water potential (Figure 11) during midday, especially in the dry season. Indeed, leaf and xylem water potentials substantially drop because of the large transpiration rates through the stomata and because the xylem cannot be instantaneously refilled due to the large flow drag in the elongated xylem. As a result, plant hydraulics induce a shutdown of stomata during the day reducing the transpiration rate near peak solar hours, also known as "midday depression," [Malhi et al., 1998; Williams et al., 1998; Harris et al., 2004] in order to reduce desiccation of the leaf and xylem. In addition, plant hydraulics also induces a natural hydraulic redistribution of water in the root profile reducing dryness in the upper profile in the dry season [Lee et al., 2005; Oliveira et al., 2005; Domec et al., 2010; Prieto and Ryel, 2014; Kennedy et al., 2019], using deep root moisture rather than surface soil moisture when needed, as the water flows down gradient of water potentials. This is fundamentally different from typical parameterizations using average water stress of the root water profile, which are oversensitive to surface water stress, in typical parameterizations. Both of those effects lead to reduced sensitivity to water stress and help maintain higher rates of transpiration throughout the entire dry season, whereas typical land surface models overestimate water stress in the dry season [de Gonçalves et al., 2013; Alemohammad et al., 2016; 2017].

503

504

505

506

507

508

502

5 Tropical land-atmosphere interactions: Local and nonlocal perspectives

Having reviewed some of the important components of tropical land-atmosphere interactions, we now turn to the coupling of these components. Often, land-atmosphere interactions are framed in terms of a one dimensional column, comprising a "point" of

interest, although a point here may be understood not only as a site (such as an eddy covariance flux tower) but also as spatial averages of varying scales. While this local, column view is certainly instructive, we suggest that it is also necessary to consider land-atmosphere interactions through an interplay with remote influences, i.e., a nonlocal perspective. This may be especially true in the tropics, given the strong coupling that exists between convective and large-scales. We will revisit the seasonality of tropical climate through the lens of these local and nonlocal perspectives of land-atmosphere interactions.

5.1 Quantifying land-atmosphere interactions

[Green et al., 2017] recently developed a method to define the feedback between the biosphere and atmosphere using multivariate conditional Granger causality (based on lagged autoregressive vectors). We here use a similar framework using ET from WECANN and precipitation from GPCP as well as photosynthetically active radiation from CERES (Figure 12).

Most of the feedback between surface ET and precipitation occurs in the climatically transitional and/or monsoonal regions, such as the savanna region of Northeastern Brazil and the monsoonal regions over South Asia, the Sahel, Southern Africa, and Northern Australia. In Brazil, these results are consistent with spatial transition inherent in the convective margins concept introduced by Lintner and Neelin (2007; see also Figure 13) and the impact of soil moisture and evapotranspiration on setting the location of the transition between the dry and wet regions. The Sahelian and Southern African Monsoon are also located in regions between very dry (deserts) and humid regions, where surface feedback may be crucial for the penetration of the Monsoonal flow inland [Lintner and Neelin, 2009; Lintner et al., 2015]. Indeed, the biosphere in this region modulates the local climate state: multiple equilibrium states, corresponding to different ecosystem initial conditions, may exist under the same external (e.g., top of the atmosphere solar) forcing [Wang et al., 2000]. The effect of vegetation on land-atmosphere coupling manifests itself at multiple timescales. At short timescales after precipitation, evaporation is accelerated with intercepted water in the canopy. However, at longer timescales

vegetation acts to delay and prolong evaporation of water stored in the root zone. The magnitude and timescale of these sources of water recycling vary depending on ecosystem structure, including rooting depth and canopy structure, which may co-evolve with atmospheric conditions at the interannual timescale [Nicholson, 2000]. This represents a clear pathway for two-way feedbacks between the land surface and precipitation.

We further emphasize that those feedbacks (Figure 12) are likely to also be influenced by non-local conditions, with regional and large-scale changes in ocean to land flow and the in-land distance of penetration influencing local coupling. We note that climate models seem to exhibit soil moisture (and therefore evapotranspiration)- precipitation feedbacks in similar tropical regions, when averaged across models, even though individual model response varies [Koster et al., 2011; Seneviratne, 2013] (one degree pixel and monthly time scales). We emphasize that the PAR radiation product is very uncertain in the tropics [Jimenez et al., 2011] as it ultimately relies on a model to obtain surface incoming radiation, which might explain the reduced biosphere-precipitation feedback strength in the wet tropics compared to other regions. It is also likely that the bulk of the radiative feedbacks are taking place at smaller times scales such as the ones observed with MODIS (Figure 15). This shallow cloud cover is relatively steady spatially and in time, especially in the dry season.

5.2 A local view of tropical land-atmosphere interactions

A critical aspect of land-atmosphere interactions in tropical rainforests is related to shallow clouds and fog rather than deep convective clouds. Clearly, much of the focus of tropical land-atmosphere interactions has been on feedbacks involving precipitating deep convection, and the impact of surface heterogeneity on convective rainfall. On the other hand, the coupling of the land surface to radiation has been relatively understudied. Shallow clouds lead to reduced productivity and transpiration [Anber et al., 2015a], yet the latter depends on cloud thickness as cumulus clouds (shallow convection) generate more diffuse light and may consequently boost photosynthesis when they are not too

thick [Pedruzo-Bagazgoitia et al., 2017], Figure 14. Fog on the other hand, strongly diminishes the amount of incident light for ecosystems. Fog [Anber et al., 2015a] and shallow clouds [Giangrande et al., 2017] appear to be two of the primary differences between the dry and the wet season (in addition to the preferential occurrence of nighttime mesoscale convective systems in the rainy season, which are not directly relevant for land-atmosphere interactions associated with daytime processes). Low-level cloudiness largely affects the surface incoming radiation by reducing shortwave surface incoming radiation in the wet season, especially in the morning [Anber et al., 2015a; Giangrande et al., 2017], which in turn leads to strong reduction in GPP and ET. These clouds are also tightly connected to surface processes and especially the surface energy partitioning. Indeed, nighttime fog, which often persists into the early daylight hours. This fog is due to nighttime longwave cooling in very humid boundary layers, due for instance to evening rain in the wet season [Anber et al., 2015a]. Shallow clouds are themselves directly forced by surface-generated thermals, i.e. boundary layer processes, and they are modified by the sensible and latent heat flux magnitude [de Arellano et al., 2014, 2019]. Shallow convection and low-cloud cover are also tightly connected to ecosystem seasonality and to the diurnal cycle [Anber et al., 2015a; Tang et al., 2016; *Giangrande et al.*, 2017].

Historically, the study of land-atmosphere interactions in the Tropics, and tropical rainforests in particular, has emphasized effects of heterogeneity, especially due to deforestation, on the generation of deep convection through mesoscale circulations (see [Lawrence and Vandecar, 2015] for a complete review, as well as [Avissar and Pielke, 1989; Pielke and Avissar, 1990; Pielke et al., 1991; Dalu et al., 1996; Avissar and Schmidt, 1998; Taylor et al., 2007; 2009; 2011; Rieck et al., 2015; Khanna et al., 2017]). The hypothesis behind this is that deforestation reduces EF and surface roughness [Khanna et al., 2017]. The associated increased buoyancy flux over the deforested areas, mostly reflecting a shift toward increased sensible heating, induces mesoscale circulations. These circulations enhance cloudiness through local buoyancy fluxes, turbulent kinetic energy generation, and low-level moisture advection from adjacent forested areas, thus providing all the key ingredients for moist convection generation

[Rieck et al., 2014; 2015]. It seems unlikely however that momentum roughness plays a major role in this high radiation environment [Park et al., 2017], where circulations are mostly buoyancy-driven. Instead, the heat and moisture roughness lengths [Park et al., 2017] as well as leaf area index and stomatal conductance, which scales the magnitude of the evapotranspiration flux, are the main players, in addition to changes in soil moisture availability, for the circulation. The impact of the deforestation on surface fluxes and local circulation can change from buoyancy-driven to surface roughness driven as the spatial scale of the deforestation increases [Khanna et al 2017].

Induced mesoscale circulations and associated deep convection are clearly observable with remote sensing observations [Khanna et al., 2017] and are more important in the dry season [Khanna et al., 2017], when convection is more locally, and regionally, triggered [Anber et al., 2015a; Ghate and Kollias, 2016]. Once precipitation occurs, cold pools, i.e., density currents induced by ice melt and evaporating rain in downdrafts, dominate the surface-induced mesoscale circulation [Rieck et al., 2015], and reduce the surface heterogeneity signal. In the wet season, the relative contribution of local forcing to the total rainfall is small as the bulk of the precipitation is due to mesoscale convective systems or larger-scale systems propagating throughout the basin, less tightly connected to surface and boundary layer processes [Ghate and Kollias, 2016].

Even during the dry season, a large fraction of the Amazon and of Indonesia only experience minimal water stress (Figure 8 and Figure 7) so that increased radiation generates higher rates of photosynthesis (Figure 5) and ET (Figure 6) [*Anber et al.*, 2015a]. Indeed, higher transpiration in the dry season (due to the higher demand which is not entirely compensated by the slight water stress) can compensate the effect of reduced rain reevaporation intercepted by the canopy. As a result the feedback loop between precipitation and ET is weakened and the impact of the dry season on ET (and hence clouds) is strongest (Figure 14). In addition, the feedback of shallower clouds and surface radiation may be more important, Figure 14, than the feedback of deeper clouds and precipitation, as those shallow clouds are preferentially triggered over drier surfaces. Because shallow clouds have a small life cycle (typically less than 30 minutes) compared

to deep convective and mesoscale systems, they are more directly connected to the underlying surface conditions and interact more with the local conditions.

634

635

636

637

638

639

640

641

642

643

644

645

646

647

648

649

650

651

652

653

654

655

656

632

633

Fewer studies have studied changes in shallow clouds [Wang et al., 2000; Lawton et al., 2001; Chagnon et al., 2004; Ray et al., 2006; Wang et al., 2009; Pielke et al., 2011; Rieck et al., 2014; Anber et al., 2015a], even though the impact of changes in the surface energy partitioning and heterogeneity on low-level clouds is clear and spatially systematic (Figure 15). Given the importance of cloud cover on shortwave radiation and their importance for the differentiation between the dry and wet seasons over wet tropical rainforests we believe that this low-cloud feedback might be quite critical for rainforest ecosystem functioning. Indeed it was pointed out by [Morton et al., 2014; Anber et al., 2015a; Morton and Cook, 2016] that light changes between the dry and wet season due to changes in cloud cover were one of the primary reasons for changes in the seasonality of surface fluxes, in addition to leaf flush out [Lopes et al., 2016; Saleska et al., 2016]. At sub-daily scales, the shading due to low clouds reduces surface temperature and ecosystem respiration [Mahecha et al., 2010; Peterhansel and Maurino, 2011; Thornley, 2011; Hadden and Grelle, 2016; Ballantyne et al., 2017]. This reduction depends strongly on the cloud cycling and thickness. As a result, cloud-induced reductions in respiration can cancel reductions in photosynthesis, such that the net effect of cloud shading on net ecosystem exchange is unclear. Horn et al. [2015] showed that by explicitly calculating the surface coupling leads to a change in the length scales of clouds, and a reduction of the cloud life time. As a result, and although the cloud cover remains almost the same there are larger populations of smaller shallow cumuli. This responses to vegetation influence also the moisture transport and the cloud characteristics [Sikma et al, 2019].

657

658

659

660

661

662

In addition to regulating radiative energy balance at the surface, [Wright et al., 2017] have shown that shallow convection transports moisture, provided by plants' transpiration, from the atmospheric boundary layer to the lower troposphere during the late dry season and early dry to wet transition seasons (July-September) [Fu and Li, 2004]. This mechanism, referred to as the "shallow convective moisture pump", plays an

important role in priming the atmosphere for increasing deep convection (e.g., [Schiro et al., 2016; Zhuang et al., 2017]), and wet season onset over the Amazon [Wright et al., 2017].

666667

668

669

670

671

672

673

674

675

676

677

678

679

680

681

682

683

684

685

686

687

688

689

690

691

692

693

663

664

665

The results discussed until now omitted the relation between physical processes and the atmospheric composition, and more specifically the role of chemical reactions and aerosols. Over rainforests, the pristine and undisturbed conditions of the atmospheric boundary layer described in the seminal study by [Garstang and Fitzjarrald, 1999] are currently undergoing rapid changes due to atmospheric composition modifications. Their direct impact on the radiative and microphysical properties are due to biomass burning and enhancement of concentrations of secondary organic aerosol precursors. Biomass burning in Amazonia leads to increased aerosol optical depth and to abnormal distributions of the heating rate profile. Analyzing systematic experiments performed by large-eddy simulations, Feingold et al., [2005] studied the processes that lead to the suppression of clouds. Firstly, at the surface there are clear indications that the latent and sensible heat flux are reduced, yielding convective boundary layers characterized by less turbulent intensity and by delays in the morning transition [Barbaro and Vilà-Guerau de Arellano, 2014]. Both aspects tend to reduce cloud formations. Secondly, [Barbaro and Vilà-Guerau de Arellano, 2014] indicated that the vertical location of the smoke layer is crucial in determining the dynamics of the boundary layer which can delay the onset of shallow cumulus. In turn, and ass. As described by [Feingold et al., 2005], smoke confined in the well-mixed sub-cloud layer might positively benefit the cloud formation since it distributes the heat uniformly that contributes to enhance convection. On the other hand, smoke layers located within the cloud layer tend to stabilize the cloud layer and therefore decrease the possibility of cloud formation. These results are very much dependent on the aerosol optical properties defined by their heating, scattering and hygroscopic properties. As a first indicative figure, the mentioned LES study and observations by [Koren et al., 2004] stressed that smoke layers with an aerosol optical depth larger than 0.5 might already lead to cloud suppression by 50%. Yu et al. [2008] have shown observationally that the influence of aerosols on shallow clouds varies with meteorological conditions. When the ambient atmosphere is drier (relative humidity

≤60%), cloud burning effect (evaporation of cloud droplets) due to increased absorption of solar radiation by aerosols outweighs the increase of cloud droplets due to aerosol-cloud microphysical effect. The reduced shallow clouds can further enhance the surface dryness. In contrast, when the ambient atmosphere is relatively humid (relative humidity ≥60%), the aerosol-cloud microphysical effect outweighs the cloud burning effect, leading to an increase of shallow clouds and relative humidity near surface. In so doing, aerosols can amplify the original moisture anomalies near the surface. Aerosols have also shown to increase the lifetime of mesoscale convection over Congo and Amazon, due to the delay of the precipitation that enhances ice formation and increased lifetime of the mature and decay phase of deep convection [Chakraborty et al., 2016].

These modifications are not only related to the direct emission of aerosol, but also to changes in the gas phase chemistry that act as a precursor for the formation of secondary organic aerosol. Andreae et al., [2002] showed large differences in NO_x and ozone (O₃) mixing ratio throughout the Amazon from rather pristine conditions with NO_x and ozone levels below 0.1 ppb and 20 ppb, to values above 0.1 ppb and maximum levels of O₃ near 50 ppb near Manaus. Recent field experiments within the Green Ocean Amazon campaign (GoAmazon) [Fuentes et al 2016; Martin et al., 2016] corroborate these levels as well as the high levels of the bio-organic compounds, in particular isoprene and monoterpene. Closely related, these changes are accentuated by anthropogenic emissions, from Manaus. The unique distribution of aerosols in Amazonia might explain observed differences in deep convection, in particular lightning frequency, between Amazonia, the Maritime continent and the Congo basin [Williams et al. 2004]. To represent these chemistry changes and their effect on convection adequately, the dynamics that drive processes such as the entrainment of pollutants from the free troposphere need to be taken into account [Vila-Guerau de Arellano et al., 2011]. As a result of this interaction between radiation, the land surface, dynamics and chemical processes, the frequency of the clear convective vs. shallow cloudy conditions may be modified in the future. Current efforts in monitoring them and improving the parameterizations of convection are under way [Dias et al., 2014]. These efforts should include also in an integrated manner the combined role of dynamics and chemistry to quantify relevant processes Two of them are

relevant and difficult to be represented in large-scale models. First, the role of canopy in controlling the emission and deposition of the aerosol precursors on tropical rain forest [Freire et al., 2017]. Second ventilation of pollutants from the sub-cloud layer into the cloud layer, i.e. mass flux parameterizations, under representative Amazon conditions [Ouwersloot et al., 2013].

In addition to affecting cloud microphysics, biomass burning in the tropics significantly affects the global carbon budget. For example, in September and October of 2015 fires in the Maritime continent released more terrestrial carbon (11.3 Tg C) than the anthropogenic emissions of the EU (8.9 Tg C) [Huijnen et al., 2016]. The extent of forest fires in this region is tied to El Niño-induced drought conditions, and antecedent sea surface temperature (SST) patterns are closely related to burned area at the global scale, particularly in hotspots concentrated in the tropics [Chen et al., 2016]. Aerosol emissions and biomass burning exert a strong control on land-atmosphere coupling of the carbon and water cycles, and the consequences of this coupling is observable globally.

5.3 Nonlocal view of tropical land-atmosphere interactions

742 5.3.1 Moisture tracking and source attribution

A fundamental consideration in the study of the hydrologic cycle over tropical continents is where the moisture for precipitation ultimately derives. In fact, many of the seminal studies of tropical land region water cycle in the 1980s and 1990s focused on the concept of recycling, i.e., the contribution of evapotranspiration over a region of interest to precipitation in that region [Salathi et al. 1983, Brubaker et al. 1993; Eltahir and Bras, 1994; Trenberth 1999]. While these early studies typically estimated recycling used bulk formulas derived under simplifying assumptions, more sophisticated approaches for estimating recycling have emerged [van der Ent et al 2010, including comprehensive moisture tracking operating on subdaily inputs on models and reanalysis, e.g., the Dynamic Reycling Model [Dominguez et al. 2006], the Water Accounting Model (van der Ent et al. 2010), and Lagrangian approaches using parcel dispersion models such as

754 Flexpart [Gimeno et al. 2012]. Contemporary estimates of recycling ratios for the

Amazon Basin range from 25%-35% [Zemp et al. 2014].

These more sophisticated approaches have also enabled identification and quantification of upstream sources of moisture that lead to downstream rainfall over tropical land regions [Dirmeyer et al., 2007; Drumond et al., 2014; Hoyos et al., 2018; Stohl and James, 2005]. For example, by combining a Lagrangian back trajectory approach with rainfall and leaf area index data, [Spracklen et al., 2012] quantified the linkage between downstream rainfall amount and upstream air mass exposure to vegetation (Figure 17). Over more than half of the tropical land surface, Spracklen et al. estimate a twofold increase in downstream rainfall for those air masses passing over extensive vegetation compared those passing over little upstream vegetation. Based on these estimates and extrapolating current Amazonian deforestation trends into the future, these authors project wet and dry season rainfall decreases of 12 and 21%, respectively, by the year 2050. In some regions, such attributions underscore the importance of upstream land regions as moisture sources: for example, [Drumond et al., 2014] used the FLEXPART model forced with ERA-Interim reanalysis to estimate E-P along trajectories passing over the La Plata Basin in subtropical South America to establish that much of the moisture entering this region derives from the Amazon Basin to the north and west.

771772773

774

775

776

777

778

779

780

781

782

783

784

756

757

758

759

760

761

762

763

764

765

766

767

768

769

770

5.3.2 Large-scale coupling, idealized modeling

Some studies have attempted to frame tropical land-atmosphere interactions in larger-scale, and implicitly non-local, way [Zeng and Neelin 1999, Lintner et al. 2013; Berg et al. 2017; Langenbrunner et al. 2019]. For example, Lintner et al. [2013] developed an idealized prototype for diagnosing large-scale land-atmosphere coupling constructed from coupling the vertically-integrated temperature and moisture equations to a simple bucket soil moisture model. From this model, they derived analytic sensitivity of precipitation to soil moisture spatial variation along a transect to various process parameters related to convection and radiation, such as the timescale for convective adjustment and the strength of cloud-radiative feedback. Schäfli et al., [2012] developed a conceptually similar model from which an analytic expression for the ratio of evapotranspired moisture integrated along flow path to precipitation (or recycling ratio)

was obtained (Figure 16). Such idealized model frameworks, which consider tropical land-atmosphere interactions by coupling both water and energy cycles, can be helpful in interpreting and diagnosing linkages between local and non-local feedbacks.

5.4 Land-atmosphere interactions and their impact on tropical seasonality

One of the outstanding issues in the study of tropical land region climates involves controls on precipitation seasonality, particularly its regional variability. Generally, the seasonality follows the variation in maximum solar heating, but other factors, such as ocean thermal inertia, topography, dynamics and circulation, and moisture transport, as well as the state of the land surface, can exert considerable influence on the timing and amplitude of tropical land region seasonal evolution. Over the Amazon basin, seasonality exhibits marked variation in both latitude and longitude: for example, at 5S, the dry-to-wet transition proceeds from the central Amazon eastward toward the Atlantic coast [Liebmann and Marengo, 2001]. It is also worth noting a pervasive tendency for the dry-to-wet season transition to occur much more rapidly than the wet-to-dry transition, as evident in tropical monsoon systems including South Asia, West Africa, and South America.

Analyzing multiple observational and reanalysis products, [Fu and Li, 2004] identified a strong influence of surface turbulent fluxes on the dry-to-wet transition and its interannual variability over the Amazon. In particular, their results link earlier wet season onset to wetter conditions in the antecedent dry season: the higher latent fluxes at the end of a wetter dry season encourage weaker convective inhibition (CIN) and enhance CAPE, both of which are more favorable to wet season rainfall occurrence. However, these authors also underscore the participation of the large-scale circulation and its role in establishing a background environment (e.g., moisture convergence) to support wet season rainfall. Incursion of cold fronts into the southern Amazon may act as triggers for rapid initiation of wet season onset once the local thermodynamics become favorable [Li et al., 2006].

Recent research suggests that the land-atmosphere coupling is integral to the earlier occurrence of determining earlier occurrence of wet season onset over western and southern Amazonia, relative to that of eastern Amazonia. Both in situ and satellite ecological observations have consistently shown that rainforests increase their photosynthesis, and thus evapotranspiration (ET), during late dry season across Amazonia (e.g., [Huete et al., 2006; Lopes et al., 2016; Munger et al., 2016; Wehr et al., 2016]). The wet season onset over the Southern Hemisphere portion of western Amazonia occurs during September to October, about two to three months before the Atlantic ITCZ [Fu et al., 2016]. Using several satellite measurements, including the isotopic signature of deuterium in atmospheric water vapor (HDO) and SIF, Wright et al. [2017] have shown that increasing late dry season ET is the primary source of increasing water vapor in the lower troposphere that initiates the increase of deep convection and rainfall over southern Amazonia. In particular, the increase of water vapor with enriched HDO in the boundary layer and free troposphere follows the increase of photosynthesis during late dry season prior to wet season onset. During this period, the water vapor HDO is too high to be explained by transport from Atlantic Ocean, and is consistent with that from plant transpiration. Such a moistening of the atmosphere starts in western southern Amazonia, the part of Amazonia that is most remote from the Atlantic Ocean with high biomass. It then progresses towards eastern southern Amazonia. Thus, during the late dry season this appears to contribute to the timing and spatial variation of the initial moistening of the atmosphere, that ultimately lead to wet season onset over southern Amazonia.

837

838

839

840

841

842

843

844

815

816

817

818

819

820

821

822

823

824

825

826

827

828

829

830

831

832

833

834

835

836

Wet season onset over southern Amazonia has been increasingly delayed since the late 1970s [Marengo et al., 2011; Fu et al., 2013]. In addition to the influence of global circulation change, such a change has been attributed to land use. For example, [Butt et al., 2011] have compared long-term rainfall data between deforested and forested areas over part of the southern Amazonia. They observed a significant delay in wet season onset over the deforested areas, consistent with that implied by Wright et al. [2017]. In addition, [Zhang et al., 2008; 2009] have shown that biomass burning aerosols, which

peak in late dry season, can also weaken and delay dry to wet season transition by stabilizing the atmosphere, reducing clouds and rainfall.

6 Discussion – conclusions

In this review paper, we have discussed some of the important aspects of landatmosphere interactions pertaining to the tropics. While our review is by no means exhaustive, it illustrates some of the key processes in the coupled tropical landatmosphere system acting across multiple spatial and temporal scales, especially in rainforest ecosystems.

We have argued that feedbacks between the land surface and precipitation in the tropics are possibly non-local in nature (for instance due to the weak temperature gradient) and may mostly impact moisture advection from the ocean and the position of deep convection onset. Local rainfall feedback associated with mesoscale heterogeneities appear to be rather small in magnitude, at least compared to the annual-mean rainfall, and not sufficiently spatially systematic to truly affect ecosystem functioning.

Moreover, we contend that land surface-cloud feedbacks, especially those involving shallow clouds and fog, are critical in terms of regulating light (direct and diffuse), temperature, and water vapor deficit over tropical forest, but such feedbacks have received relatively less attention. Remote sensing platforms provide useful information for quantifying such feedbacks, but these need to be complemented by ground measurements. Eddy-covariance measurements may prove difficult to use, as mesoscale circulations alter the homogeneity assumption of eddy-covariance methods.

We have also discussed errors and biases in the representation of tropical continental climates in current generation climate and Earth system models. Multi-model assessments of soil moisture-precipitation feedback strength in ensembles of earth system models such as [Koster et al., 2004] manifest strong land-precipitation feedbacks in similar transitional regions as the ones observed [Green et al., 2017], which seems to be mostly related to modification of the moisture advection penetration distance from the

ocean rather than to local feedbacks. These feedbacks appear to be of relatively minor importance in the core of tropical rainforests but are more critical for more marginal rainfall regions (savanna). These regions are of critical importance for the terrestrial global carbon cycle, providing the main terrestrial sink, but might be severely impacted by climate change and droughts in particular [Laan Luijkx et al., 2015]. Whether the interannual variability in surface CO₂ flux in those regions is a zero-sum game with wet years compensating dry years still is an open question especially in the context of rising CO₂ concentration.

The core of rainforests seems to be more affected by radiation feedbacks at relatively small spatial scales (~1km), which can be dramatically influenced by land cover and land use change. Projected rates of future deforestation are poorly constrained, especially regionally, though in recent years, the Congo and Indonesia have experienced increasing deforestation while the deforestation rate in the Amazon has dropped.

Acknowledgments. PG acknowledges new investigator grant NNX14AI36G, DOE Early Career grant DE-SC0014203, NSF CAREER and GoAmazon DE-SC0011094. BRL acknowledges NSF-AGS-1505198. We would like to acknowledge high-performance computing support from Yellowstone (ark:/85065/d7wd3xhc) provided by NCAR's Computational and Information Systems Laboratory, sponsored by the National Science Foundation.

898 REFERENCES

899

- Acevedo, O. C., O. L. L. Moraes, R. da Silva, D. R. Fitzjarrald, R. K. Sakai, R. M.
- 901 Staebler, and M. J. Czikowsky, Inferring nocturnal surface fluxes from vertical
- profiles of scalars in an Amazon pasture, Global Change Biol, 10(5), 886-894,
- 903 doi:10.1111/j.1529-8817.2003.00755.x, 2004.
- Alemohammad, S. H., B. Fang, A. G. Konings, F. Aires, J. K. Green, J. Kolassa, D.
- 905 Miralles, C. Prigent, and P. Gentine, Water, Energy, and Carbon with Artificial
- Neural Networks (WECANN): a statistically based estimate of global surface
- 907 turbulent fluxes and gross primary productivity using solar-induced fluorescence,
- 908 *Biogeosciences*, 14(18), 4101–4124, doi:10.5194/bg-14-4101-2017, 2017.
- Alemohammad, S. H., B. Fang, A. G. Konings, J. K. Green, J. Kolassa, C. Prigent, F.
- Aires, D. Miralles, and P. Gentine, Water, Energy, and Carbon with Artificial Neural
- Networks (WECANN): A statistically-based estimate of global surface turbulent
- 912 fluxes using solar-induced fluorescence, 1–36, doi:10.5194/bg-2016-495, 2016.
- Alexander, J. N., J. R. Peter, and N. K. Ernest, Assimilating solar-induced chlorophyll
- fluorescence into the terrestrial biosphere model BETHY-SCOPE: Model description
- and information content, geosci-model-dev-discuss.net, doi:10.5194/gmd-2017-34,
- 916 2017.
- Anber, U., P. Gentine, S. Wang, and A. H. Sobel, Fog and rain in the Amazon,
- Proceedings of the National Academy of Sciences, 112(37), 11473–11477,
- 919 doi:10.1073/pnas.1505077112, 2015.
- Anber, U., S. Wang, and A. Sobel, Effect of Surface Fluxes versus Radiative Heating
- on Tropical Deep Convection, Journal of Atmospheric Sciences, 72(9), 3378–3388,
- 922 doi:10.1175/JAS-D-14-0253.1, 2015.
- 923 Andreae, M.O., Artaxo, P., Brandao, C., Carswell, F.E., Ciccioli, P., Da Costa, A.L.,
- 924 Culf, A.D., Esteves, J.L., Gash, J.H.C., Grace, J. and Kabat, P., Biogeochemical

- 925 cycling of carbon, water, energy, trace gases, and aerosols in Amazonia: The LBA-
- 926 EUSTACH experiments, J Geophys Res-Atmos, 107(D20),
- 927 doi:10.1029/2001JD000524, 2002.
- Andreasen, M., K. H. Jensen, D. Desilets, M. Zreda, H. Bogena, and M. C. Looms,
- Can canopy interception and biomass be inferred from cosmic-ray neutron intensity?
- 930 Results from neutron transport modeling, 1–42, doi:10.5194/hess-2016-226, 2016
- Avissar, R., and C. Nobre, Preface to special issue on the Large-Scale Biosphere-
- Atmosphere Experiment in Amazonia (LBA), J Geophys Res-Atmos, 107, -,
- 933 doi:10.1029/2002JD002507, 2002
- Avissar, R., and R. A. Pielke, A parameterization of heterogeneous land surfaces for
- atmospheric numerical models and its impact on regional meteorology, Mon Wea
- 936 Rev., 1989.
- Avissar, R., and T. Schmidt, An evaluation of the scale at which ground-surface heat
- 938 flux patchiness affects the convective boundary layer using large-eddy simulations, J
- 939 Atmos Sci, 55(16), 2666–2689, 1998.
- Avissar, R., P. Dias, M. Dias, and C. Nobre, The Large-Scale Biosphere-atmosphere
- Experiment in Amazonia (LBA): Insights and future research needs, J Geophys Res-
- 942 Atmos, 107(D20), doi:10.1029/2002JD002704, 2002.
- Baldocchi, D., Falge, E., Gu, L., Olson, R., Hollinger, D., Running, S., Anthoni, P.,
- Bernhofer, C., Davis, K., Evans, R. and Fuentes, J., FLUXNET: A new tool to study
- the temporal and spatial variability of ecosystem-scale carbon dioxide, water vapor,
- 946 and energy flux densities, *Bull. Amer. Meteor. Soc.*, 82(11), 2415–2434, 2001.
- Ballantyne, A., Smith, W., Anderegg, W., Kauppi, P., Sarmiento, J., Tans, P.,
- Shevliakova, E., Pan, Y., Poulter, B., Anav, A. and Friedlingstein, P., Accelerating
- net terrestrial carbon uptake during the warming hiatus due to reduced respiration,
- 950 Nature Climate Change, 7(2), 148–152, doi:10.1038/nclimate3204, 2017.

- Balsamo, G., A. Beljaars, K. Scipal, P. Viterbo, B. van den Hurk, M. Hirschi, and A.
- K. Betts, A Revised Hydrology for the ECMWF Model: Verification from Field Site
- 953 to Terrestrial Water Storage and Impact in the Integrated Forecast System, J
- 954 *Hydrometeorol*, 10(3), 623–643, doi:10.1175/2008JHM1068.1, 2009.
- Barbaro, E., and J. Arellano, Aerosols in the convective boundary layer: Shortwave
- radiation effects on the coupled land-atmosphere system, J of Climate,
- 957 doi:10.1002/(ISSN)2169-8996., 2014
- 958 Bechtold, P., N. Semane, P. Lopez, J.-P. Chaboureau, A. Beljaars, and N. Bormann,
- Representing equilibrium and non-equilibrium convection in large-scale models, J
- 960 Atmos Sci, 71(2), 130919100122007–753, doi:10.1175/JAS-D-13-0163.1, 2013.
- Bechtold, P., N. Semane, P. Lopez, J.-P. Chaboureau, A. Beljaars, and N. Bormann,
- Representing Equilibrium and Nonequilibrium Convection in Large-Scale Models, J
- 963 Atmos Sci, 71(2), 734–753, doi:10.1175/JAS-D-13-0163.1, 2014.
- Berg, A.M, B.R. Lintner, K.L. Findell, and A. Giannini, (2017), Soil moisture
- 965 influence on seasonality and large-scale circulation in simulations of the West
- 966 African monsoon. J. Clim., 30, 2295–2317, doi:10.1175/JCLI-D-0877.1.
- 967 Betts, A. K., and M. A. F. Silva Dias, Progress in understanding land-surface-
- atmosphere coupling from LBA research, J. Adv. Model. Earth Syst., 2, 6,
- 969 doi:10.3894/JAMES.2010.2.6, 2010.
- 970 Betts, A. K., L. V. Gatti, and A. M. Cordova, Transport of ozone to the surface by
- onvective downdrafts at night, *J of Climate*, 2002.
- Boisier, J. P., P. Ciais, A. Ducharne, and M. Guimberteau, Projected strengthening of
- 973 Amazonian dry season by constrained climate model simulations, *Nature Climate*
- 974 *Change*, 5(7), 656–660, doi:10.1038/nclimate2658, 2015.

- Bonan, G. B., K. W. Oleson, and R. A. Fisher, Reconciling leaf physiological traits
- and canopy flux data: Use of the TRY and FLUXNET databases in the Community
- 977 Land Model version 4, *J of Climate*, 2012.
- Bonan, G. B., P. J. Lawrence, K. W. Oleson, S. Levis, M. Jung, M. Reichstein, D. M.
- Lawrence, and S. C. Swenson, Improving canopy processes in the Community Land
- 980 Model version 4 (CLM4) using global flux fields empirically inferred from
- 981 FLUXNET data, *J Geophys Res-Biogeo*, 116, 1–22, doi:10.1029/2010JG001593,
- 982 2011.
- Boone, A., De Rosnay, P., Balsamo, G., Beljaars, A., Chopin, F., Decharme, B.,
- Delire, C., Ducharne, A., Gascoin, S., Grippa, M. and Guichard, F., The AMMA
- Land Surface Model Intercomparison Project (ALMIP), Bull. Amer. Meteor. Soc.,
- 986 90(12), 1865–1880, doi:10.1175/2009BAMS2786.1, 2009.
- Boone, A., A. Getirana, J. Demarty, and B. Cappelaere, The African Monsoon
- 988 Multidisciplinary Analyses (AMMA) Land surface Model Intercomparison Project
- 989 Phase 2 (ALMIP2), *GEWEX News*, 2009
- Boulet, G., A. Chehbouni, P. Gentine, B. Duchemin, J. Ezzahar, and R. Hadria,
- Monitoring water stress using time series of observed to unstressed surface
- 992 temperature difference, Agr Forest Meteorol, 146, 159–172,
- 993 doi:10.1016/j.agrformet.2007.05.012, 2007.
- Böing, S. J., H. J. J. Jonker, A. P. Siebesma, and W. W. Grabowski, Influence of the
- Subcloud Layer on the Development of a Deep Convective Ensemble, J Atmos Sci,
- 996 69(9), 2682–2698, doi:10.1175/JAS-D-11-0317.1, 2012.
- 997 Bretherton, C. S., and S. Park, A New Moist Turbulence Parameterization in the
- 998 Community Atmosphere Model, J Climate, 22(12), 3422–3448,
- 999 doi:10.1175/2008JCLI2556.1, 2009.

- Brodribb, T. J. Stomatal Closure during Leaf Dehydration, Correlation with Other
- 1001 Leaf Physiological Traits, Plant Physiol, 132(4), 2166–2173,
- doi:10.1104/pp.103.023879, 2003.
- Butt, N., P. A. de Oliveira, and M. H. Costa, Evidence that deforestation affects the
- onset of the rainy season in Rondonia, Brazil, Journal of Geophysical Research:
- 1005 Atmospheres (1984–2012), 116(D11), 407, doi:10.1029/2010JD015174, 2011.
- Byrne, M. P., and P. A. O'Gorman, The Response of Precipitation Minus
- 1007 Evapotranspiration to Climate Warming: Why the "Wet-Get-Wetter, Dry-Get-
- Drier" Scaling Does Not Hold over Land, J Climate, doi:10.1175/JCLI-D-15-
- 1009 0369.s1, 2015.
- 1010 Campos, J. G., O. C. Acevedo, J. Tota, and A. O. Manzi, On the temporal scale of the
- turbulent exchange of carbon dioxide and energy above a tropical rain forest in
- 1012 Amazonia, J Geophys Res, 114(D8), D08124–10, doi:10.1029/2008JD011240., 2009
- Canal, N., J. C. Calvet, B. Decharme, D. Carrer, S. Lafont, and G. Pigeon, Evaluation
- of root water uptake in the ISBA-A-gs land surface model using agricultural yield
- statistics over France, *Hydrol Earth Syst Sc*, 18(12), 4979–4999, doi:10.5194/hess-18-
- 1016 4979-2014-supplement, 2014.
- 1017 Chagnon, F. J. F., R. L. Bras, and J. Wang, Climatic shift in patterns of shallow
- 1018 clouds over the Amazon, Geophys Res Lett, 31(24), L24212,
- 1019 doi:10.1029/2004GL021188, 2004.
- 1020 Chaney, N. W., J. D. Herman, M. B. Ek, and E. F. Wood, Deriving Global Parameter
- 1021 Estimates for the Noah Land Surface Model using FLUXNET and Machine Learning,
- 1022 *J Geophys Res-Atmos*, 1–41, doi:10.1002/2016JD024821, 2016.
- 1023 Chen, Y., Ryder, J., Bastrikov, V., McGrath, M.J., Naudts, K., Otto, J., Ottlé, C.,
- Peylin, P., Polcher, J., Valade, A. and Black, A., Evaluating the performance of land
- surface model ORCHIDEE-CAN v1.0 on water and energy flux estimation with a

- single- and multi-layer energy budget scheme, Geosci Model Dev, 9(9), 2951–2972,
- doi:10.5194/gmd-9-2951-2016, 2016.
- 1028 Chiang, J. C. H., & Sobel, A. H. (2002). Tropical tropospheric temperature variations
- caused by ENSO and their influence on the remote tropical climate. *Journal of*
- 1030 *Climate*, 15(18), 2616–2631. <u>https://doi.org/10.1175/1520-</u>
- 1031 0442(2002)015<2616:TTTVCB>2.0.CO;2
- 1032 Chor, T. L., N. L. Dias, A. Araújo, S. Wolff, E. Zahn, A. Manzi, I. Trebs, M. O. Sá,
- P. R. Teixeira, and M. Sörgel, Flux-variance and flux-gradient relationships in the
- roughness sublayer over the Amazon forest, Agr Forest Meteorol, 239, 213–222,
- doi:10.1016/j.agrformet.2017.03.009, 2017.
- 1036 Cook, B. I., S. P. Shukla, M. J. Puma, and L. S. Nazarenko, Irrigation as an historical
- 1037 climate forcing, Climate dynamics, 44(5-6), 1715–1730, doi:10.1007/s00382-014-
- 1038 2204-7, 2014.
- Couvreux, F., Roehrig, R., Rio, C., Lefebvre, M.P., Caian, M., Komori, T.,
- Derbyshire, S., Guichard, F., Favot, F., D'Andrea, F. and Bechtold, P., Representation
- of daytime moist convection over the semi-arid Tropics by parametrizations used in
- climate and meteorological models, Q J Roy Meteor Soc, 141(691), 2220–2236,
- 1043 doi:10.1002/qj.2517, 2015.
- 1044 Couvreux, F., C. Rio, and F. Guichard, Initiation of daytime local convection in a
- semi-arid region analysed with high-resolution simulations and AMMA observations
- Quarterly Journal of the Royal Meteorological Society, 2011
- 1047 Couvreux, F., C. Rio, F. Guichard, M. Lothon, G. Canut, D. Bouniol, and A. Gounou,
- Initiation of daytime local convection in a semi-arid region analysed with high-
- resolution simulations and AMMA observations, *Q J Roy Meteor Soc*, 138(662), 56–
- 1050 71, doi:10.1002/qj.903, 2011.

- Cox, P.M., Betts, R.A., Collins, M., Harris, P.P., Huntingford, C. and Jones, C.D.,
- 1053 2004. Amazonian forest dieback under climate-carbon cycle projections for the 21st
- 1054 century. *Theoretical and applied climatology*, 78(1-3), 137-156.
- Da Rocha, H. R. et al., Patterns of water and heat flux across a biome gradient from
- tropical forest to savanna in Brazil, J Geophys Res, 114, G00B12,
- 1057 doi:10.1029/2007JG000640, 2009.
- Daleu, C. L., S. J. Woolnough, and R. S. Plant (2012), Cloud-Resolving Model
- Simulations with One- and Two-Way Couplings via the Weak Temperature Gradient
- 1060 Approximation, J Atmos Sci, 69(12), 3683–3699, doi:10.1175/JAS-D-12-058.1.
- Daleu, C. L., S. J. Woolnough, and R. S. Plant, Transition from suppressed to active
- convection modulated by a weak-temperature gradient derived large-scale circulation,
- 1063 J Atmos Sci, 141023140130007, doi:10.1175/JAS-D-14-0041.1, 2014.
- Dalu, G. A., R. A. Pielke, M. Baldi, and X. Zeng, Heat and momentum fluxes
- induced by thermal inhomogeneities with and without large-scale flow, *Journal of the*
- 1066 atmospheric Science, 1996.
- Davidson, E.A., de Araújo, A.C., Artaxo, P., Balch, J.K., Brown, I.F., Bustamante,
- 1068 M.M., Coe, M.T., DeFries, R.S., Keller, M., Longo, M. and Munger, J.W., The
- Amazon basin in transition, *Nature*, 481(7381), 321–328, doi:10.1038/nature10717,
- 1070 2012
- Dawson, T. E. (1993). Hydraulic lift and water use by plants implications for water
- balance, performance and plant-plant interactions. *Oecologia (Berl)*, 95(4), 565–574
- de Arellano, J. V.-G., H. G. Ouwersloot, D. Baldocchi, and C. M. J. Jacobs, Shallow
- 1074 cumulus rooted in photosynthesis, *Geophys Res Lett*, doi:10.1002/2014GL059279,
- 1075 2014.
- De Kauwe, M. G., J. Kala, Y. S. Lin, A. J. Pitman, B. E. Medlyn, R. A. Duursma, G.
- Abramowitz, Y. P. Wang, and D. G. Miralles, A test of an optimal stomatal

- 1078 conductance scheme within the CABLE land surface model, Geosci Model Dev, 8(2),
- 1079 431–452, doi:10.5194/gmd-8-431-2015, 2015.
- Del Genio, A. D., and J. Wu, The Role of Entrainment in the Diurnal Cycle of
- 1081 Continental Convection, J Climate, 23(10), 2722–2738,
- 1082 doi:10.1175/2009JCLI3340.1, 2010.
- Dirmeyer, P., 2011: The terrestrial segment of soil moisture-climate coupling. *Geo*
- 1084 Res Letters, 38, L16702, doi:10.1029/2011GL048268, 2011, L16702
- Dirmeyer, Paul A., and Kaye L. Brubaker, 2007: Characterization of the global
- hydrologic cycle from a back-trajectory analysis of atmospheric water vapor. *Journal*
- 1087 of Hydrometeorology 8.1 (2007): 20-37.
- Domec, J.-C., J. S. King, A. Noormets, E. Treasure, M. J. Gavazzi, G. Sun, and S. G.
- McNulty, (2010), Hydraulic redistribution of soil water by roots affects whole-stand
- evapotranspiration and net ecosystem carbon exchange, New Phytologist, 187(1),
- 1091 171–183, doi:10.1111/j.1469-8137.2010.03245.x,
- Dominguez, F., P. Kumar, X. Liang, and M. Ting, (2006) Impact of atmospheric
- moisture storage on precipitation recycling. *J. Climate*, 19, 1513–1530.
- Doughty, C.E., Metcalfe, D.B., Girardin, C.A.J., Amézquita, F.F., Cabrera, D.G.,
- Huasco, W.H., Silva-Espejo, J.E., Araujo-Murakami, A., Da Costa, M.C., Rocha, W.
- and Feldpausch, T.R., Drought impact on forest carbon dynamics and fluxes in
- 1097 Amazonia, *Nature*, 519(7541), 78–82, doi:10.1038/nature14213, 2015.
- Drager, A. J., and S. C. van den Heever, Characterizing convective cold pools, *J. Adv.*
- 1099 *Model. Earth Syst.*, 1–55, doi:10.1002/2016MS000788, 2017.
- 1100 Drumond, A., J. Marengo, T. Ambrizzi, R. Nieto, L. Moreira, and L. Gimeno, The
- role of the Amazon Basin moisture in the atmospheric branch of the hydrological
- 1102 cycle: a Lagrangian analysis, Hydrol Earth Syst Sc, 18(7), 2577–2598,
- doi:10.5194/hess-18-2577-2014, 2014.

- Du, S., L. Liu, X. Liu, and J. Hu, Response of Canopy Solar-Induced Chlorophyll
- Fluorescence to the Absorbed Photosynthetically Active Radiation Absorbed by
- 1106 Chlorophyll, *Remote Sensing*, *9*(9), 911–19, doi:10.3390/rs9090911, 2017.
- Duveiller, G., and A. Cescatti, Spatially downscaling sun-induced chlorophyll
- fluorescence leads to an improved temporal correlation with gross primary
- productivity, Remote Sensing of Environment, 182(C), 72–89,
- doi:10.1016/j.rse.2016.04.027, 2016.
- D'Andrea, F., P. Gentine, and A. K. Betts, Triggering deep convection with a
- probabilistic plume model, *J Atmos Sci*, 71(11), 3881–3901, doi:10.1175/JAS-D-13-
- 1113 0340.1, 2014.
- 1114 Ek, M. B., Implementation of Noah land surface model advances in the National
- 1115 Centers for Environmental Prediction operational mesoscale Eta model, J Geophys
- 1116 Res, 108(D22), 8851, doi:10.1029/2002JD003296, 2003.
- Eltahir, E.A.B., and R.L. Bras (1994): Precipitation Recycling in the Amazon Basin.
- 1118 Quarterly Journal of the Royal Meteorological Society, 120: 861-880
- Engerer, N. A., D. J. Stensrud, and M. C. Coniglio, Surface Characteristics of
- 1120 Observed Cold Pools, *Mon Wea Rev*, 136(12), 4839–4849,
- doi:10.1175/2008MWR2528.1, 2008.
- Fan, Y., Miguez-Macho, G., Jobbágy, E. G., Jackson, R. B., & Otero-Casal, C.
- 1123 (2017). Hydrologic regulation of plant rooting depth. *Proceedings of the National*
- 1124 Academy of Sciences, 114(40), 10572-10577.
- Feingold, G., H. L. Jiang, and J. Y. Harrington, On smoke suppression of clouds in
- Amazonia, Geophys Res Lett, 32(2), doi:10.1029/2004GL021369, 2005.
- Feng, Z., S. Hagos, A. K. Rowe, C. D. Burleyson, M. N. Martini, and S. P. de Szoeke,
- Mechanisms of convective cloud organization by cold pools over tropical warm
- ocean during the AMIE/DYNAMO field campaign, J. Adv. Model. Earth Syst., 7(2),
- 1130 357–381, doi:10.1002/2014MS000384, 2015.

- Fisher, J.B., Malhi, Y., Bonal, D., Da Rocha, H.R., De Araujo, A.C., Gamo, M.,
- Goulden, M.L., Hirano, T., Huete, A.R., Kondo, H. and Kumagai, T.O., The land-
- atmosphere water flux in the tropics, Global Change Biol, 15(11), 2694–2714,
- doi:10.1111/j.1365-2486.2008.01813.x, 2009.
- Fisher, R. A., M. Williams, R. L. Do Vale, A. L. Da Costa, and P. Meir, Evidence
- from Amazonian forests is consistent with isohydric control of leaf water potential,
- 1137 Plant Cell Environ, 29(2), 151–165, 2006.
- Fitzjarrald, D. R., Turbulent trasnport just above the Amazon, J Geophys Res-Atmos,
- 1139 1–13, 2007.
- Frankenberg, C., Fisher, J.B., Worden, J., Badgley, G., Saatchi, S.S., Lee, J.E., Toon,
- G.C., Butz, A., Jung, M., Kuze, A. and Yokota, T., New global observations of the
- terrestrial carbon cycle from GOSAT: Patterns of plant fluorescence with gross
- primary productivity, Geophys Res Lett, 38(17), n/a-n/a,
- doi:10.1029/2011GL048738, 2011.
- Frankenberg, C., C. O'Dell, J. Berry, L. Guanter, J. Joiner, P. Köhler, R. Pollock, and
- 1146 T. E. Taylor, Prospects for chlorophyll fluorescence remote sensing from the Orbiting
- 1147 Carbon Observatory-2, Remote Sensing of Environment, 147(C), 1–12,
- 1148 doi:10.1016/j.rse.2014.02.007, 2014.
- Frankenberg, C., C. O'Dell, L. Guanter, and J. McDuffie, Remote sensing of near-
- infrared chlorophyll fluorescence from space in scattering atmospheres: implications
- for its retrieval and interferences with atmospheric CO₂ retrievals, *Atmos Meas Tech*,
- 5(8), 2081–2094, doi:10.5194/amt-5-2081-2012, 2012.
- Fu, R., and W. Li, The influence of the land surface on the transition from dry to wet
- season in Amazonia, *Theor Appl Climatol*, 78(1-3), 97–110, doi:10.1007/s00704-004-
- 1155 0046-7., 2004
- Fu, R., L. Yin, W. Li, and P. A. Arias, Increased dry-season length over southern
- Amazonia in recent decades and its implication for future climate projection, 2013.

- Fu, R., P. A. Arias, and H. Wang, The Connection Between the North and South
- American Monsoons, *The Monsoons and Climate Change*, 2016
- Garstang, M., and D. R. Fitzjarrald, Observations of surface to atmosphere
- interactions in the tropics., 1999
- Gatti, L.V., Gloor, M., Miller, J.B., Doughty, C.E., Malhi, Y., Domingues, L.G.,
- Basso, L.S., Martinewski, A., Correia, C.S.C., Borges, V.F. and Freitas, S., Drought
- sensitivity of Amazonian carbon balance revealed by atmospheric measurements,
- *Nature*, 506(7486), 76–80, doi:10.1038/nature12957, 2015.
- Gentine, P., A. Garelli, S. B. Park, and J. Nie, Role of surface heat fluxes underneath
- 1167 cold pools, Geo Res Letters, 43(2), 874–883, doi:10.1002/2015GL067262, 2016.
- Gentine, P., A. Holtslag, and F. D'Andrea, Surface and atmospheric controls on the
- onset of moist convection over land, J Hydrometeorol, 14(5), 1443–1462,
- 1170 doi:10.1175/JHM-D-12-0137.1, 2013.
- Gentine, P., C. R. Ferguson, and A. A. M. Holtslag, Diagnosing evaporative fraction
- over land from boundary-layer clouds, J Geophys Res-Atmos, 118(15), 8185–8196,
- 1173 doi:10.1002/jgrd.50416, 2013.
- Gentine, P., D. Entekhabi, A. Chehbouni, G. Boulet, and B. Duchemin, Analysis of
- evaporative fraction diurnal behaviour, Agr Forest Meteorol, 143, 13–29,
- doi:10.1016/j.agrformet.2006.11.002, 2007.
- Gerken, T., Ruddell, B.L., Fuentes, J.D., Araújo, A., Brunsell, N.A., Maia, J., Manzi,
- A., Mercer, J., dos Santos, R.N., von Randow, C. and Stoy, P.C., Investigating the
- mechanisms responsible for the lack of surface energy balance closure in a central
- 1180 Amazonian tropical rainforest, Agr Forest Meteorol, 1-0,
- doi:10.1016/j.agrformet.2017.03.023, 2017.
- Ghate, V. P., and P. Kollias, On the controls of daytime precipitation in the
- Amazonian dry season, J Hydrometeorol, JHM-D-16-0101.1-55, doi:10.1175/JHM-
- 1184 D-16-0101.1, 2016.

- Giangrande, S. E. et al., Cloud Characteristics, Thermodynamic Controls and
- Radiative Impacts During the Observations and Modeling of the Green Ocean
- Amazon (GoAmazon2014/5) Experiment, Atmos. Chem. Phys. Discuss., 1-41,
- doi:10.5194/acp-2017-452, 2017.
- Gimeno, L., and Coauthors, (2012), Oceanic and terrestrial sources of continental
- precipitation. Rev. Geophys., 50, doi:https://doi.org/10.1029/2012RG000389.
- Goulden, M. L., S. D. Miller, and H. R. da Rocha, Diel and seasonal patterns of
- tropical forest CO2 exchange, *Ecological*, 2004
- Green, J. K., A. G. Konings, S. H. Alemohammad, J. Berry, D. Entekhabi, J. Kolassa,
- J.-E. Lee, and P. Gentine, Regionally strong feedbacks between the atmosphere and
- terrestrial biosphere, *Nat Geosci*, 48, 1–12, doi:10.1038/ngeo2957, 2017.
- Green, J., Seneviratne, S. I., Berg, A. A., Findell, K. L., Hagemann, S., Lawrence, D.
- 1197 M., & Gentine, Pierre. (2019). Large influence of soil moisture on long-term
- terrestrial carbon uptake. *Nature*, 565(7740), 476.
- 1199
- Greve, P., B. Orlowsky, B. Mueller, J. Sheffield, M. Reichstein, and S. I. Seneviratne,
- Global assessment of trends in wetting and drying over land, *Nat Geosci*, 7(10), 716–
- 1202 721, doi:10.1038/ngeo2247, 2014.
- Guanter, L., Zhang, Y., Jung, M., Joiner, J., Voigt, M., Berry, J.A., Frankenberg, C.,
- Huete, A.R., Zarco-Tejada, P., Lee, J.E. and Moran, Global and time-resolved
- monitoring of crop photosynthesis with chlorophyll fluorescence, *PNAS*, 111(14),
- 1206 E1327–E1333, doi:10.1073/pnas.1320008111, 2014.
- Guichard, F., Petch, J.C., Redelsperger, J.L., Bechtold, P., Chaboureau, J.P., Cheinet,
- 1208 S., Grabowski, W., Grenier, H., Jones, C.G., Köhler, M. and Piriou, J.M., Modelling
- the diurnal cycle of deep precipitating convection over land with cloud-resolving
- models and single-column models, Q J Roy Meteor Soc, 130(604), 3139-3172,
- 1211 doi:10.1256/qj.03.145, 2004.

- Guillod, B.P., Orlowsky, B., Miralles, D., Teuling, A.J., Blanken, P.D., Buchmann,
- N., Ciais, P., Ek, M., Findell, K.L., Gentine, P. and Lintner, B.R., Land-surface
- controls on afternoon precipitation diagnosed from observational data: uncertainties
- and confounding factors, *Atmos. Chem. Phys*, 14(16), 8343–8367, doi:10.5194/acp-
- 1216 14-8343-2014-supplement, 2014.
- Guillod, B. P., B. Orlowsky, D. G. Miralles, A. J. Teuling, and S. I. Seneviratne,
- Reconciling spatial and temporal soil moisture effects on afternoon rainfall, *Nat*
- 1219 *Comms*, 6, 6443, doi:10.1038/ncomms7443, 2015.
- Ouwersloot H.G., M. Sikma, C. M. J. Jacobs, J. V.-G. de Arellano, X. Pedruzo-
- Bagazgoitia, M. Sikma, and C. C. van Heerwaarden, Direct and Diffuse Radiation in
- the Shallow Cumulus-Vegetation System: Enhanced and Decreased
- Evapotranspiration Regimes, J Hydrometeorol, 18(6), 1731–1748, doi:10.1175/JHM-
- 1224 D-16-0279.1, 2017.
- Hadden, D., and A. Grelle, Changing temperature response of respiration turns boreal
- forest from carbon sink into carbon source, Agr Forest Meteorol, 223, 30-38,
- doi:10.1016/j.agrformet.2016.03.020, 2016.
- Hamada, J.-I., M. D. Yamanaka, S. Mori, Y. I. Tauhid, and T. Sribimawati,
- Differences of Rainfall Characteristics between Coastal and Interior Areas of Central
- Western Sumatera, Indonesia, Journal of the Meteorological Society of Japan. Ser. II,
- 1231 86(5), 593–611, doi:10.2151/jmsj.86.593, 2008.
- Han, X., H.-J. H. Franssen, C. Montzka, and H. Vereecken, Soil moisture and soil
- properties estimation in the Community Land Model with synthetic brightness
- temperature observations, Water resources Research, n/a-n/a,
- doi:10.1002/2013WR014586, 2014.
- Harris P. P., C. Huntingford, P. M. Cox, J. H. C. Gash, Y. Malhi, Effect of soil
- moisture on canopy conductance of Amazonian rainforest. Agricultural and Forest
- Meteorology 122, 215-227 (2004); published online EpubApr 20
- 1239 (10.1016/j.agrformet.2003.09.006).

- Haverd, V., M. Cuntz, L. P. Nieradzik, and I. N. Harman, Improved representations
- of coupled soil-canopy processes in the CABLE land surface model, Geosci. Model
- 1242 Dev. Discuss., 1–24, doi:10.5194/gmd-2016-37, 2016.
- Grant, L. D., & van den Heever, S. C., Cold pool dissipation. *Journal of Geophysical*
- 1244 Research: Atmospheres, 121(3), 1138-1155, 2016.
- Heroult, A., Y. LIN, and A. Bourne, Optimal stomatal conductance in relation to
- photosynthesis in climatically contrasting Eucalyptus species under drought, *Plant*
- 1247 *Cell and Env*, doi:10.1111/j.1365-3040.2012.02570.x, 2013.
- Hidayat, R., and S. Kizu, Influence of the Madden-Julian Oscillation on Indonesian
- rainfall variability in austral summer, Int J Climatol, 23(12), n/a-n/a,
- 1250 doi:10.1002/joc.2005, 2009.
- Hilker, T., A. I. Lyapustin, C. J. Tucker, F. G. Hall, R. B. Myneni, Y. Wang, J. Bi, Y.
- Mendes de Moura, and P. J. Sellers, Vegetation dynamics and rainfall sensitivity of
- the Amazon, Proceedings of the National Academy of Sciences, 111(45), 16041–
- 1254 16046, doi:10.1073/pnas.1404870111, 2014.
- Hohenegger, C., and C. S. Bretherton, Simulating deep convection with a shallow
- 1256 convection scheme, Atmos. Chem. Phys, 11(20), 10389–10406, doi:10.5194/acp-11-
- 1257 10389-2011, 2011.
- Horn, G. L., H. G. Ouwersloot, J. V.-G. de Arellano, and M. Sikma, Cloud Shading
- 1259 Effects on Characteristic Boundary-Layer Length Scales, *Bound-Lay Meteorol*,
- 1260 157(2), 237–263, doi:10.1007/s10546-015-0054-4, 2015.
- Hoyos, I., Dominguez, F., Cañón-Barriga, J., Martínez, J. A., Nieto, R., Gimeno, L.,
- 262 & Dirmeyer, P. A. (2018). Moisture origin and transport processes in Colombia,
- northern South America. *Climate dynamics*, 50(3-4), 971-990.

- Huang, R., and F. Sun, Impacts of the Tropical Western Pacific on the East Asian
- Summer Monsoon, Journal of the Meteorological Society of Japan. Ser. II, 70(1B),
- 1267 243–256, doi:10.2151/jmsj1965.70.1B 243, 1992.
- Huete, A. R., K. Didan, Y. E. Shimabukuro, P. Ratana, S. R. Saleska, L. R. Hutyra,
- W. Yang, R. R. Nemani, and R. Myneni (2006), Amazon rainforests green-up with
- sunlight in dry season, Geophys Res Lett, 33(6), L06405,
- doi:10.1029/2005GL025583, 2006.
- Huffman, G. J., R. F. Adler, M. M. Morrissey, D. T. Bolvin, S. Curtis, R. Joyce, B.
- McGavock, and J. Susskind, Global precipitation at one-degree daily resolution from
- multisatellite observations, J Hydrometeorol, 2(1), 36–50, doi:10.1175/1525-
- 7541(2001)002<0036:GPAODD>2.0.CO;2, 2001.
- Huijnen, V., M. J. Wooster, J. W. Kaiser, D. L. A. Gaveau, J. Flemming, M.
- Parrington, A. Inness, D. Murdiyarso, B. Main, and M. van Weele, Fire carbon
- emissions over maritime southeast Asia in 2015 largest since 1997, Sci. Rep., 1–8,
- 1279 doi:10.1038/srep26886, 2016.
- Jardine, K., Chambers, J., Alves, E.G., Teixeira, A., Garcia, S., Holm, J., Higuchi, N.,
- Manzi, A., Abrell, L., Fuentes, J.D. and Nielsen, L.K., Dynamic Balancing of
- 1282 Isoprene Carbon Sources Reflects Photosynthetic and Photorespiratory Responses to
- Temperature Stress, *Plant Physiol*, 166(4), 2051–2064, doi:10.1104/pp.114.247494,
- 1284 2014.
- Jimenez, C., Prigent, C., Mueller, B., Seneviratne, S.I., McCabe, M.F., Wood, E.F.,
- Rossow, W.B., Balsamo, G., Betts, A.K., Dirmeyer, P.A. and Fisher, J.B., Global
- intercomparison of 12 land surface heat flux estimates, J Geophys Res, 116(D2),
- 1288 1147–27, doi:10.1029/2010JD014545, 2011.
- Joiner, J., A. P. Vasilkov, Y. Yoshida, L. A. Corp, and E. M. Middleton, First
- observations of global and seasonal terrestrial chlorophyll fluorescence from space,
- 1291 Biogeosciences, 8(3), 637–651, doi:10.5194/bg-8-637-2011, 2011.

- Joiner, J., L. Guanter, R. Lindstrot, M. Voigt, A. P. Vasilkov, E. M. Middleton, K. F.
- Huemmrich, Y. Yoshida, and C. Frankenberg, Global monitoring of terrestrial
- 1294 chlorophyll fluorescence from moderate-spectral-resolution near-infrared satellite
- measurements: methodology, simulations, and application to GOME-2, Atmos Meas
- 1296 *Tech*, 6(10), 2803–2823, doi:10.5194/amt-6-2803-2013, 2013.
- Juárez, R. I. N., M. G. Hodnett, R. Fu, M. L. Goulden, and C. von Randow, Control
- of Dry Season Evapotranspiration over the Amazonian Forest as Inferred from
- Observations at a Southern Amazon Forest Site, J Climate, 20(12), 2827–2839,
- 1300 doi:10.1175/JCLI4184.1, 2007.
- Jung, M., Reichstein, M., Schwalm, C.R., Huntingford, C., Sitch, S., Ahlström, A.,
- Arneth, A., Camps-Valls, G., Ciais, P., Friedlingstein, P. and Gans, F., Compensatory
- water effects link yearly global land CO2 sink changes to temperature,, 541(7638),
- 1304 516–520, doi:10.1038/nature20780, 2017.
- Kato, S., N. G. Loeb, F. G. Rose, D. R. Doelling, D. A. Rutan, T. E. Caldwell, L. Yu,
- and R. A. Weller, Surface Irradiances Consistent with CERES-Derived Top-of-
- Atmosphere Shortwave and Longwave Irradiances, J Climate, 26(9), 2719–2740,
- 1308 doi:10.1175/JCLI-D-12-00436.1, 2013.
- Keller, M., Alencar, A., Asner, G.P., Braswell, B., Bustamante, M., Davidson, E.,
- Feldpausch, T., Fernandes, E., Goulden, M., Kabat, P. and Kruijt, B., Ecological
- Research in the Large-Scale Biosphere– Atmosphere Experiment in Amazonia: Early
- 1312 Results, *Ecol Appl*, *14*(sp4), 3–16, 2004.
- Kennedy, D., Swenson, S., Oleson, K. W., Lawrence, D. M., Fisher, R., Lola da
- Costa, A. C., & Gentine, P. Implementing plant hydraulics in the Community Land
- Model, version 5. Journal of Advances in Modeling Earth Systems, 11(2), 485-513,
- 1316 2019.
- Khairoutdinov, M., and D. Randall, High-resolution simulation of shallow-to-deep
- 1318 convection transition over land, *J Atmos Sci*, 63(12), 3421–3436, 2006.

- Khanna, J., D. Medvigy, S. Fueglistaler, and R. Walko, Regional dry-season climate
- changes due to three decades of Amazonian deforestation, *Nature Climate Change*,
- 7(3), 200–204, doi:10.1038/nclimate3226, 2017.
- Knox, R. G., M. Longo, A. L. S. Swann, K. Zhang, N. M. Levine, P. R. Moorcroft,
- and R. L. Bras, Hydrometeorological effects of historical land-conversion in an
- ecosystem-atmosphere model of Northern South America, Hydrol Earth Syst Sc,
- 1325 19(1), 241–273, doi:10.5194/hess-19-241-2015, 2015.
- Konings, A. G., and P. Gentine, Global variations in ecosystem-scale isohydricity,
- 1327 *Global Change Biol*, doi:10.1111/gcb.13389, 2016.
- Koren, I., Y. J. Kaufman, L. A. Remer, and J. V. Martins, Measurement of the effect
- of Amazon smoke on inhibition of cloud formation, *Science*, 303(5662), 1342–1345,
- 1330 doi:10.1126/science.1089424, 2004.
- Koster, R.D., Dirmeyer, P.A., Guo, Z., Bonan, G., Chan, E., Cox, P., Gordon, C.T.,
- Kanae, S., Kowalczyk, E., Lawrence, D. and Liu, P., Regions of strong coupling
- between soil moisture and precipitation, *Science*, 305(5687), 1138–1140, 2004.
- Koster, R.D., Dirmeyer, P.A., Guo, Z., Bonan, G., Chan, E., Cox, P., Gordon, C.T.,
- Kanae, S., Kowalczyk, E., Lawrence, D. and Liu, P., The Second Phase of the Global
- 1336 Land–Atmosphere Coupling Experiment: Soil Moisture Contributions to Subseasonal
- Forecast Skill, J Hydrometeorol, 12(5), 805–822, doi:10.1175/2011JHM1365.1,
- 1338 2011.
- Köppen, W., The thermal zones of the Earth according to the duration of hot,
- moderate and cold periods and of the impact of heat on the organic world.(translated
- and ..., Meteorologische Zeitschrift, 1884.
- Krakauer, N. Y., M. J. Puma, B. I. Cook, P. Gentine, and L. Nazarenko, Ocean-
- atmosphere interactions modulate irrigation's climate impacts,, 1–16,
- 1344 doi:10.5194/esd-2016-23, 2016.

- Kuang, Z., Linear response functions of a cumulus ensemble to temperature and
- moisture perturbations and implications for the dynamics of convectively coupled
- 1347 waves, *J Atmos Sci*, 2010.
- Kuang, Z., A Moisture-Stratiform Instability for Convectively Coupled Waves,
- Journal of Atmospheric Sciences, 65(3), 834–854, doi:10.1175/2007JAS2444.1,
- 1350 2008.
- Laan-Luijkx, I.T., Velde, I.R., Krol, M.C., Gatti, L.V., Domingues, L.G., Correia,
- 1352 C.S.C., Miller, J.B., Gloor, M., Leeuwen, T.T., Kaiser, J.W. and Wiedinmyer, C.,
- 1353 Response of the Amazon carbon balance to the 2010 drought derived with
- 1354 CarbonTracker South America, Global Biogeochem Cy, 29(7), 1092–1108,
- doi:10.1002/2014GB005082, 2015.
- Laurent, H., L. Machado, and C. A. Morales, Characteristics of the Amazonian
- mesoscale convective systems observed from satellite and radar during the
- WETAMC/LBA experiment, *J of Climate*, 2002.
- Lawrence, D. M., K. W. Oleson, and M. G. Flanner, Parameterization improvements
- and functional and structural advances in Version 4 of the Community Land Model,
- 1361 *JAMES*, 2011
- Lawrence, D., and K. Vandecar, Effects of tropical deforestation on climate and
- agriculture, *Nature Climate Change*, 5(1), 27–36, doi:10.1038/nclimate2430, 2015.
- Lawton, R. O., U. S. Nair, R. A. Pielke Sr, and R. M. Welch, Climatic Impact of
- 1365 Tropical Lowland Deforestation on Nearby Montane Cloud Forests, Science, 294,
- 1366 584–587, 2001.
- Lebel, T., Cappelaere, B., Galle, S., Hanan, N., Kergoat, L., Levis, S., Vieux, B.,
- Descroix, L., Gosset, M., Mougin, E. and Peugeot, C., AMMA-CATCH studies in the
- Sahelian region of West-Africa: An overview, *Journal of Hydrology*, 375(1-2), 3–13,
- doi:10.1016/j.jhydrol.2009.03.020, 2009.

- Lee, J. E., R. S. Oliveira, T. E. Dawson, and I. Fung, Root functioning modifies
- seasonal climate, *P Natl Acad Sci Usa*, 102(49), 17576–17581, 2005.
- Lee, J.-E., J. A. Berry, C. van der Tol, X. Yang, L. Guanter, A. Damm, I. Baker, and
- 1374 C. Frankenberg, Simulations of chlorophyll fluorescence incorporated into the
- 1375 Community Land Model version 4, Global Change Biol, n/a-n/a,
- 1376 doi:10.1111/gcb.12948, 2015.
- Lemordant, L., Modification of land-atmosphere interactions by CO₂ effects:
- 1378 Implications for summer dryness and heat wave amplitude, Geo Res Letters, 43(19),
- 1379 10–240–10–248, doi:10.1002/2016GL069896, 2016.
- Leuning, R., A critical appraisal of a combined stomatal-photosynthesis model for C3
- plants, Plant Cell and Env, 1995.
- Leuning, R., F. M. Kelliher, D. G. G. PURY, and E. D. Schulze, Leaf nitrogen,
- photosynthesis, conductance and transpiration: scaling from leaves to canopies, *Plant*
- 1384 *Cell Environ*, 18(10), 1183–1200, doi:10.1111/j.1365-3040.1995.tb00628.x, 1995.
- Levy, M. C., A. Cohn, A. V. Lopes, and S. E. Thompson, Addressing rainfall data
- selection uncertainty using connections between rainfall and streamflow, Sci. Rep.,
- 7(1), 1–12, doi:10.1038/s41598-017-00128-5, 2017.
- Li, W., R. Fu, and R. E. Dickinson, Rainfall and its seasonality over the Amazon in
- the 21st century as assessed by the coupled models for the IPCC AR4, Journal of
- 1390 Geophysical Research, 2006.
- Liebmann, B., and J. A. Marengo, Interannual variability of the rainy season and
- rainfall in the Brazilian Amazon basin, *J Climate*, 14(22), 4308–4318, 2001.
- Lintner, B. R., and J. Chiang, Reorganization of tropical climate during El Nino: A
- weak temperature gradient approach, *J Climate*, 18(24), 5312–5329, 2005.
- Lintner, B. R., and J. D. Neelin, A prototype for convective margin shifts, *Geophys*
- 1396 Res Lett, 34(5), L05812, doi:10.1029/2006GL027305, 2007.

- Lintner, B. R., and J. D. Neelin, Soil Moisture Impacts on Convective Margins, J
- 1398 *Hydrometeorol*, 10(4), 1026–1039, doi:10.1175/2009JHM1094.1, 2009.
- Lintner, B. R., P. Gentine, K. L. Findell, and G. D. Salvucci, The Budyko and
- 1400 complementary relationships in an idealized model of large-scale land-atmosphere
- 1401 coupling, *Hydrol Earth Syst Sc*, 19(5), 2119–2131, doi:10.5194/hess-19-2119-2015,
- 1402 2015.
- Lintner, B. R., P. Gentine, K. L. Findell, F. D'Andrea, A. H. Sobel, and G. D.
- Salvucci, An idealized prototype for large-scale land-atmosphere coupling, *J Climate*,
- 1405 26(7), 2379–2389, doi:10.1175/JCLI-D-11-00561.1, 2013.
- Liu, L., L. Guan, and X. Liu, Directly estimating diurnal changes in GPP for C3 and
- 1407 C4 crops using far-red sun-induced chlorophyll fluorescence, Agr Forest Meteorol,
- 1408 232, 1–9, doi:10.1016/j.agrformet.2016.06.014, 2017.
- Lohou, F., F. Said, M. Lothon, P. Durand, and D. Serça, Impact of Boundary-Layer
- Processes on Near-Surface Turbulence Within the West African Monsoon, *Bound*-
- 1411 *Lay Meteorol*, 136(1), 1–23, doi:10.1007/s10546-010-9493-0, 2010.
- Lopes, A. P., B. W. Nelson, J. Wu, P. M. L. de Alencastro Graça, J. V. Tavares, N.
- 1413 Prohaska, G. A. Martins, and S. R. Saleska, Leaf flush drives dry season green-up of
- the Central Amazon, Remote Sensing of Environment, 182(C), 90–98,
- 1415 doi:10.1016/j.rse.2016.05.009, 2016.
- Machado, L.A., Silva Dias, M.A., Morales, C., Fisch, G., Vila, D., Albrecht, R.,
- Goodman, S.J., Calheiros, A.J., Biscaro, T., Kummerow, C. and Cohen, J.. The
- 1418 CHUVA project: How does convection vary across Brazil?. Bulletin of the American
- 1419 *Meteorological Society*, *95*(9), 1365-1380, 2014.
- Machado, L., and H. Laurent, Diurnal march of the convection observed during
- 1421 TRMM-WETAMC/LBA, J Geo Res: Atmo, 2002.

- Mahecha, M. D. et al., Global convergence in the temperature sensitivity of
- respiration at ecosystem level, Science, 329(5993), 838–840,
- doi:10.1126/science.1189587, 2010.
- Malhi Y., A. D. Nobre, J. Grace, B. Kruijt, M. G. P. Pereira, A. Culf, S. Scott, Carbon
- dioxide transfer over a Central Amazonian rain forest. Journal of Geophysical
- Research-Atmospheres 103, 31593-31612 (1998); published online EpubDec 27
- 1428 (10.1029/98jd02647).
- Marengo, J. A., J. Tomasella, L. M. Alves, W. R. Soares, and D. A. Rodriguez, The
- drought of 2010 in the context of historical droughts in the Amazon region, *Geophys*
- 1431 Res Lett, 38(12), n/a–n/a, doi:10.1029/2011GL047436, 2011.
- Martin, S.T., Artaxo, P., Machado, L.A.T., Manzi, A.O., Souza, R.A.F., Schumacher,
- 1433 C., Wang, J., Andreae, M.O., Barbosa, H.M.J., Fan, J. and Fisch, G., Introduction:
- Observations and Modeling of the Green Ocean Amazon (GoAmazon2014/5), *Atmos.*
- 1435 Chem. Phys, 16(8), 4785–4797, doi:10.5194/acp-16-4785-2016, 2016.
- Martin, S. T. et al., The Green Ocean Amazon Experiment (GoAmazon2014/5)
- Observes Pollution Affecting Gases, Aerosols, Clouds, and Rainfall over the Rain
- 1438 Forest, Bull. Amer. Meteor. Soc., 98(5), 981–997, doi:10.1175/BAMS-D-15-00221.1,
- 1439 2017.
- Martinez-Vilalta, J., and N. Garcia-Forner, Water potential regulation, stomatal
- behaviour and hydraulic transport under drought: deconstructing the iso/anisohydric
- 1442 concept, *Plant Cell Environ*, 40(6), 962–976, doi:10.1111/pce.12846, 2016.
- Martinez-Vilalta, J., R. Poyatos, D. Aguadé, J. Retana, and M. Mencuccini, A new
- look at water transport regulation in plants, New Phytologist, doi:10.1111/nph.12912,
- 1445 2014.
- Maxwell, R. M., & Condon, L. E. (2016). Connections between groundwater flow
- and transpiration partitioning. *Science*, *353*(6297), 377-380.

- Medlyn, B. E., R. A. Duursma, D. Eamus, D. S. Ellsworth, I. C. Prentice, C. V. M.
- Barton, K. Y. Crous, P. De Angelis, M. Freeman, and L. Wingate, Reconciling the
- optimal and empirical approaches to modelling stomatal conductance, Global Change
- 1451 *Biol*, 17(6), 2134–2144, doi:10.1111/j.1365-2486.2010.02375.x, 2011.
- Medlyn, B. E., R. A. Duursma, D. Eamus, D. S. Ellsworth, I. Colin Prentice, C. V. M.
- Barton, K. Y. Crous, P. Angelis, M. Freeman, and L. Wingate, Reconciling the
- optimal and empirical approaches to modelling stomatal conductance, Global Change
- 1455 *Biol*, 18(11), 3476–3476, doi:10.1111/j.1365-2486.2012.02790.x, 2012.
- Medvigy, D., R. L. Walko, and R. Avissar, Effects of Deforestation on
- Spatiotemporal Distributions of Precipitation in South America, J Climate, 24, 2147–
- 1458 2163, 2011.
- Miralles, D. G., J. H. Gash, T. R. H. Holmes, R. A. M. de Jeu, and A. J. Dolman,
- Global canopy interception from satellite observations, J Geophys Res, 115(D16),
- 1461 237, doi:10.1029/2009JD013530, 2010.
- Morton, D. C., and B. D. Cook, Amazon forest structure generates diurnal and
- seasonal variability in light utilization, *Biogeosciences*, 13(7), 2195–2206,
- 1464 doi:10.5194/bg-13-2195-2016, 2016.
- Morton, D. C., J. Nagol, C. C. Carabajal, J. Rosette, M. Palace, B. D. Cook, E. F.
- 1466 Vermote, D. J. Harding, and P. R. J. North, Amazon forests maintain consistent
- canopy structure and greenness during the dry season, *Nature*, 506(7487), 221–224,
- 1468 doi:10.1038/nature13006, 2014.
- Mueller, B., Seneviratne, S.I., Jimenez, C., Corti, T., Hirschi, M., Balsamo, G., Ciais,
- P., Dirmeyer, P., Fisher, J.B., Guo, Z. and Jung, M., Evaluation of global
- observations-based evapotranspiration datasets and IPCC AR4 simulations, Geophys
- 1472 Res Lett, 38, -, doi:10.1029/2010GL046230, 2011.
- Munger, J. W., J. B. McManus, D. D. Nelson, M. S. Zahniser, E. A. Davidson, S. C.
- Wofsy, R. Wehr, and S. R. Saleska, Seasonality of temperate forest photosynthesis

- and daytime respiration, *Nature*, 534(7609), 680–683, doi:10.1038/nature17966,
- 1476 2016.
- Nakicenovic, N., IPCC Special Report on Emissions Scenarios, 2000
- Naudts, K., Ryder, J., McGrath, M.J., Otto, J., Chen, Y., Valade, A., Bellasen, V.,
- Berhongaray, G., Bönisch, G., Campioli, M. and Ghattas, J., A vertically discretised
- canopy description for ORCHIDEE (SVN r2290) and the modifications to the energy,
- water and carbon fluxes, Geosci. Model Dev. Discuss., 7(6), 8565-8647,
- doi:10.5194/gmdd-7-8565-2014, 2014.
- 1483 Ngo-Duc, T., K. Laval, G. Ramillien, J. Polcher, and A. Cazenave, Validation of the
- land water storage simulated by Organising Carbon and Hydrology in Dynamic
- 1485 Ecosystems (ORCHIDEE) with Gravity Recovery and Climate Experiment (GRACE)
- data, Water resources Research, 43(4), -, doi:10.1029/2006WR004941, 2007.
- Nicholson, S., Land surface processes and Sahel climate, Rev Geophys, 38(1), 117–
- 1488 139, 2000.
- Nitta, T., Convective Activities in the Tropical Western Pacific and Their Impact on
- the Northern Hemisphere Summer Circulation, *Journal of the Meteorological Society*
- 1491 of Japan. Ser. II, 65(3), 373–390, doi:10.2151/jmsj1965.65.3 373, 1987.
- Naudts, K., Ryder, J., McGrath, M.J., Otto, J., Chen, Y., Valade, A., Bellasen, V.,
- Berhongaray, G., Bönisch, G., Campioli, M. and Ghattas, J., The community Noah
- land surface model with multiparameterization options (Noah-MP): 1. Model
- description and evaluation with local-scale measurements, J Geophys Res-Atmos,
- 1496 116, -, doi:10.1029/2010JD015139, 2011.
- Noilhan, J., and S. Planton, A simple parameterization of land surface processes for
- meteorological models, Mon Wea Rev, 1989.
- Oleson, K.W., Niu, G.Y., Yang, Z.L., Lawrence, D.M., Thornton, P.E., Lawrence,
- 1500 P.J., Stöckli, R., Dickinson, R.E., Bonan, G.B., Levis, S. and Dai, A., Improvements
- to the Community Land Model and their impact on the hydrological cycle, *J Geophys*

- 1502 Res-Biogeo, 113, -, doi:10.1029/2007JG000563, 2008.Oliveira, R. S., T. E. Dawson,
- S. S. O. Burgess, and D. C. Nepstad, Hydraulic redistribution in three Amazonian
- trees, *Oecologia*, 145(3), 354–363, doi:10.1007/s00442-005-0108-2, 2005.
- Liu, H., Gleason, S. M., Hao, G., Hua, L., He, P., Goldstein, G., & Ye, Q. (2019).
- Hydraulic traits are coordinated with maximum plant height at the global scale.
- 1507 Science Advances, 5(2), eaav1332. https://doi.org/10.1126/sciadv.aav1332
- 1508 Oliveira, R.S., Dawson, T.E., Burgess, S.S.O. (2005) *Oecologia* 145: 354.
- 1509 https://doi.org/10.1007/s00442-005-0108-2
- Ometto, J. P. H. B., Ehleringer, J. R., Domingues, T. F., Berry, J. A., Ishida, F. Y.,
- Mazzi, E., et al. (2006). The stable carbon and nitrogen isotopic composition of
- vegetation in tropical forests of the Amazon Basin, Brazil. *Biogeochemistry*, 79(1–2),
- 1513 251–274. https://doi.org/10.1007/s10533-006-9008-8
- Ouwersloot, H. G., J. V.-G. de Arellano, B. J. H. van Stratum, M. C. Krol, and J.
- Lelieveld, Quantifying the transport of sub-cloud layer reactants by shallow cumulus
- clouds over the Amazon, J Geophys Res-Atmos, n/a-n/a, doi:10.1002/2013JD020431,
- 1517 2013.
- 1518 Pagán, B. R., Maes, W. H., Gentine, P., Martens, B., & Miralles, D. G. (2019).
- Exploring the Potential of Satellite Solar-Induced Fluorescence to Constrain Global
- 1520 Transpiration Estimates. Remote Sensing, 11(4), 413.
- 1521 https://doi.org/10.3390/rs11040413
- Park, S., and C. S. Bretherton, The University of Washington Shallow Convection
- and Moist Turbulence Schemes and Their Impact on Climate Simulations with the
- 1524 Community Atmosphere Model, J Climate, 22(12), 3449–3469,
- 1525 doi:10.1175/2008JCLI2557.1, 2009.
- Park, S.-B., S. Boeing, and P. Gentine, Role of shear on shallow convection (in
- press), J Atmos Science, 2018.

- Perduzo-Bagazgoitia X., Ouwersloot H.G., Sikma M., van Heerwaarden C.C., Jacobs
- 1529 C. M. and Vilà-Guerau de Arellano J (2017) Direct and diffuse radiation in the
- shallow cumulus-vegetation system: enhanced and decreased evapotranspiration
- regimes. J. Hydrometeorology 18, 1731-1748.

- 1533 Peterhansel, C., and V. G. Maurino, Photorespiration Redesigned, *Plant Physiol*,
- 1534 155(1), 49–55, doi:10.1104/pp.110.165019, 2011.
- Phillips, N. G., R. Oren, J. Licata, and S. Linder, Time series diagnosis of tree
- hydraulic characteristics, *Tree Physiol*, 879–890, 2004.
- Phillips, N. G., T. N. Buckley, and D. T. Tissue, Capacity of Old Trees to Respond to
- 1538 Environmental Change, Journal of Integrative Plant Biology, 50(11), 1355–1364,
- doi:10.1111/j.1744-7909.2008.00746.x, 2008.
- Phillips, N., A. Nagchaudhuri, R. Oren, and G. Katul, Time constant for water
- transport in loblolly pine trees estimated from time series of evaporative demand and
- stem sapflow, *Trees*, 11(7), 412–419, 1997.
- Pielke Sr, R.A., Pitman, A., Niyogi, D., Mahmood, R., McAlpine, C., Hossain, F.,
- Goldewijk, K.K., Nair, U., Betts, R., Fall, S. and Reichstein, M., Land use/land cover
- 1545 changes and climate: modeling analysis and observational evidence, Wires Clim
- 1546 *Change*, 2(6), 828–850, doi:10.1002/wcc.144, 2011.
- Pielke, R. A., Sr, R. Mahmood, and C. McAlpine, Land's complex role in climate
- 1548 change, *Physics Today*, 69(11), 40–46, doi:10.1063/PT.3.3364, 2016.
- Pielke, R., and R. Avissar, Influence of landscape structure on local and regional
- 1550 climate, *Landscape Ecology*, 4(2/3), 133–155, 1990.
- Pielke, R., G. DALU, J. SNOOK, T. LEE, and T. KITTEL, Nonlinear Influence of
- Mesoscale Land-Use on Weather and Climate, J Climate, 4(11), 1053–1069, 1991.

- Pons, T. L., and R. Welschen, Midday depression of net photosynthesis in the tropical
- rainforest tree Eperua grandiflora: contributions of stomatal and internal
- 1555 conductances, respiration and Rubisco functioning, *Tree Physiol*, 23(14), 937–947,
- 1556 2003.
- Poulter, B., Frank, D., Ciais, P., Myneni, R.B., Andela, N., Bi, J., Broquet, G.,
- 1558 Canadell, J.G., Chevallier, F., Liu, Y.Y. and Running, S.W., Contribution of semi-
- arid ecosystems to interannual variability of the global carbon cycle, *Nature*,
- 509(7502), 600–603, doi:10.1038/nature13376, 2014.
- Powell, T.L., Galbraith, D.R., Christoffersen, B.O., Harper, A., Imbuzeiro, H.M.,
- Rowland, L., Almeida, S., Brando, P.M., da Costa, A.C.L., Costa, M.H. and Levine,
- N.M., Confronting model predictions of carbon fluxes with measurements of Amazon
- forests subjected to experimental drought, New Phytologist, 200(2), 350–365,
- doi:10.1111/nph.12390, 2013.
- 1566 Pradipta, P., A. Giannini, P. Gentine, and U. Lall, Resolving Contrasting Regional
- Rainfall Responses to El Niño over Tropical Africa, J Climate, 29(4), 1461–1476,
- 1568 doi:10.1175/JCLI-D-15-0071.1, 2016.
- Prieto, I., and R. J. Ryel, Internal hydraulic redistribution prevents the loss of root
- 1570 conductivity during drought, Tree Physiol, 34(1), 39–48,
- doi:10.1093/treephys/tpt115, 2014.
- Ray, D. K., U. S. Nair, R. O. Lawton, R. M. Welch, and R. A. Pielke Sr. Impact of
- land use on Costa Rican tropical montane cloud forests: Sensitivity of orographic
- 1574 cloud formation to deforestation in the plains, J Geophys Res, 111(D2), D02108,
- 1575 doi:10.1029/2005JD006096, 2006.
- Raymond, D. J., and X. Zeng, Modelling tropical atmospheric convection in the
- 1577 context of the weak temperature gradient approximation, Q J Roy Meteor Soc,
- 1578 131(608), 1301–1320, doi:10.1256/qj.03.97, 2005.

- Redelsperger, J.-L., C. D. Thorncroft, A. Diedhiou, T. Lebel, D. J. Parker, and J.
- Polcher African monsoon multidisciplinary analysis An international research
- project and field campaign, Bull. Amer. Meteor. Soc., 87(12), 1739-+,
- 1582 doi:10.1175/BAMS-87-12-1739, 2006.
- Restrepo-Coupe, N., da Rocha, H.R., Hutyra, L.R., da Araujo, A.C., Borma, L.S.,
- 1584 Christoffersen, B., Cabral, O.M., de Camargo, P.B., Cardoso, F.L., da Costa, A.C.L.
- and Fitzjarrald, D.R., What drives the seasonality of photosynthesis across the
- Amazon basin? A cross-site analysis of eddy flux tower measurements from the
- 1587 Brasil flux network, Agr Forest Meteorol, 182-183, 128-144,
- 1588 doi:10.1016/j.agrformet.2013.04.031, 2013.
- Rickenbach, T. M., Ferreira, R. N., Halverson, J. B., Herdies, D. L., & Dias, M. A. S.
- 1590 (2002). Modulation of convection in the southwestern Amazon basin by extratropical
- stationary fronts. *Journal of Geophysical Research: Atmospheres*, 107(D20), LBA-7.
- Rieck, M., C. Hohenegger, and C. C. van Heerwaarden, The influence of land surface
- heterogeneities on cloud size development, Mon Wea Rev, 140611124045000,
- doi:10.1175/MWR-D-13-00354.1, 2014.
- Rieck, M., C. Hohenegger, and P. Gentine, The effect of moist convection on
- thermally induced mesoscale circulations, *Q J Roy Meteor Soc*, 141(691), 2418–2428,
- 1597 doi:10.1002/qj.2532, 2015.
- Rio, C., F. Hourdin, J. Y. Grandpeix, and J. P. Lafore, Shifting the diurnal cycle of
- parameterized deep convection over land, Geophys Res Lett, 36, -,
- doi:10.1029/2008GL036779, 2009.
- Rochetin, N., F. Couvreux, J.-Y. Grandpeix, and C. Rio, Deep Convection Triggering
- by Boundary Layer Thermals. Part I: LES Analysis and Stochastic Triggering
- Formulation, J Atmos Sci, 71(2), 496–514, doi:10.1175/JAS-D-12-0336.1, 2014.

- Rochetin, N., J.-Y. Grandpeix, C. Rio, and F. Couvreux, Deep Convection Triggering
- by Boundary Layer Thermals. Part II: Stochastic Triggering Parameterization for the
- 1606 LMDZ GCM, J Atmos Sci, 71(2), 515–538, doi:10.1175/JAS-D-12-0337.1, 2014.
- 1607 Romps, D. M., Numerical tests of the weak pressure gradient approximation, *J Atmos*
- 1608 Sci, 69(9), 2846–2856, doi:10.1175/JAS-D-11-0337.1, 2012.
- Romps, D. M., Weak Pressure Gradient Approximation and Its Analytical Solutions,
- 1610 J Atmos Sci, 69(9), 2835–2845, doi:10.1175/JAS-D-11-0336.1, 2012.
- Roy, S., C. Weaver, D. Nolan, and R. Avissar, A preferred scale for landscape forced
- mesoscale circulations? J Geophys Res-Atmos, 108(D22), 8854,
- 1613 doi:10.1029/2002JD003097, 2003.
- Saatchi, S., S. Asefi-Najafabady, Y. Malhi, L. E. O. C. Aragao, L. O. Anderson, R. B.
- Myneni, and R. Nemani, Persistent effects of a severe drought on Amazonian forest
- 1616 canopy, *PNAS*, 110(2), 565–570, doi:10.1073/pnas.1204651110, 2013.
- Saleska, S. R., J. Wu, K. Guan, A. C. Araujo, and A. Huete, Dry-season greening of
- Amazon forests, *Nature*, doi:10.1038/nature16457, 2016.
- Schaefli, B., R. J. van der Ent, R. Woods, and H. H. G. Savenije, An analytical model
- for soil-atmosphere feedback, Hydrol Earth Syst Sc, 16(7), 1863–1878,
- doi:10.5194/hess-16-1863-2012, 2012.
- Schiro, K. A., J. D. Neelin, D. K. Adams, and B. R. Lintner, Deep Convection and
- 1623 Column Water Vapor over Tropical Land versus Tropical Ocean: A Comparison
- between the Amazon and the Tropical Western Pacific, Journal of Atmospheric
- 1625 Sciences, 73(10), 4043–4063, doi:10.1175/JAS-D-16-0119.1, 2016.
- 1626 Scholz, F., N. Phillips, and S. Bucci, Hydraulic capacitance: biophysics and
- functional significance of internal water sources in relation to tree size, Size- and Age-
- Related Changes in Tree Structure, 341–361, 2011.

- Scott, R., D. Entekhabi, R. D. Koster, and M. Suarez, Timescales of land surface
- 1630 evapotranspiration response, *J Climate*, *10*(4), 559–566, 1997.
- Sellers, P. J., C. J. Tucker, G. J. Collatz, S. O. Los, C. O. Justice, D. A. Dazlich, and
- D. A. Randall, A Revised Land Surface Parameterization (SiB2) for Atmospheric
- 1633 GCMS. Part II: The Generation of Global Fields of Terrestrial Biophysical
- Parameters from Satellite Data, *J Climate*, 9(4), 706–737, doi:10.1175/1520-
- 1635 0442(1996)009<0706:ARLSPF>2.0.CO;2, 1996.
- Sellers, P., D. A. Randall, G. Collatz, J. Berry, C. Field, D. Dazlich, C. Zhang, G.
- 1637 Collelo, and L. Bounoua, A Revised Land Surface Parameterization (SiB2) for
- Atmospheric GCMS. Part I: Model Formulation, *J Climate*, 9(4), 676–705, 1996.
- Seneviratne, S., Impact of soil moisture-climate feedbacks on CMIP5 projections:
- First results from the GLACE-CMIP5 experiment, Geophys Res Lett, 40(19), 5212–
- 1641 5217, doi:10.1002/grl.50956, 2013.
- Sentić, S., and S. L. Sessions, Idealized modeling of convective organization with
- 1643 Changing Sea surface temperatures using multiple equilibria in weak temperature
- gradient simulations, J. Adv. Model. Earth Syst., 1–65, doi:10.1002/2016MS000873,
- 1645 2017.
- Stohl, A., & James, P. (2005). A Lagrangian analysis of the atmospheric branch of the
- global water cycle. Part II: Moisture transports between earth's ocean basins and river
- 1648 catchments. *Journal of Hydrometeorology*, 6(6), 961-984.
- Sobel, A. H., and C. S. Bretherton, Large-scale waves interacting with deep
- 1650 convection in idealized mesoscale model simulations, Tellus Series A-Dynamic
- 1651 *Meteorology And Oceanography*, 55(1), 45–60, doi:10.1034/j.1600-
- 1652 0870.2003.201421.x, 2003.
- Sobel, A. H., G. Bellon, and J. Bacmeister, Multiple equilibria in a single-column
- model of the tropical atmosphere, Geophys Res Lett, 34(22), L22804,
- doi:10.1029/2007GL031320, 2007.

- Sobel, A. H., J. Nilsson, and L. Polvani, The weak temperature gradient
- approximation and balanced tropical moisture waves, J Atmos Sci, 58(23), 3650-
- 1658 3665, 2001.
- Spracklen, D. V., S. R. Arnold, and C. M. Taylor, Observations of increased tropical
- rainfall preceded by air passage over forests, *Nature*, 489(7415), 282–285,
- doi:10.1038/nature11390, 2012.
- Stevens, B., and S. Bony, What Are Climate Models Missing? *Science*, 340(6136),
- 1663 1053–1054, doi:10.1126/science.1237554, 2013.
- Stoeckli, R., D. M. Lawrence, G. Y. Niu, K. W. Oleson, P. E. Thornton, Z. L. Yang,
- 1665 G. B. Bonan, A. S. Denning, and S. W. Running, Use of FLUXNET in the
- 1666 Community Land Model development, J Geophys Res, 113(G1), G01025,
- doi:10.1029/2007JG000562, 2008.
- Sutanto, S. J., J. Wenninger, A. M. J. Coenders-Gerrits, and S. Uhlenbrook,
- Partitioning of evaporation into transpiration, soil evaporation and interception: a
- 1670 comparison between isotope measurements and a HYDRUS-1D model, *Hydrol Earth*
- 1671 Syst Sc, 16(8), 2605–2616, doi:10.5194/hess-16-2605-2012, 2012.
- Swann, A. L. S., M. Longo, R. G. Knox, E. Lee, and P. R. Moorcroft, Future
- deforestation in the Amazon and consequences for South American climate, Agr
- 1674 Forest Meteorol, 214-215, 12-24, doi:10.1016/j.agrformet.2015.07.006, 2015.
- Tang, S., Xie, S., Zhang, Y., Zhang, M., Schumacher, C., Upton, H., Jensen, M.P.,
- Johnson, K.L., Wang, M., Ahlgrimm, M. and Feng, Z., Large-scale vertical velocity,
- diabatic heating and drying profiles associated with seasonal and diurnal variations of
- 1678 convective systems observed in the GoAmazon2014/5 experiment, Atmos. Chem.
- 1679 Phys, 16(22), 14249–14264, doi:10.5194/acp-16-14249-2016, 2016.
- Tawfik, A. B., & Dirmeyer, P. A. (2014). A process-based framework for quantifying
- the atmospheric preconditioning of surface-triggered convection. Geophysical
- 1682 Research Letters, 41(1), 173-178.

- Tawfik, A. B., Dirmeyer, P. A., & Santanello Jr, J. A. (2015). The heated
- 1684 condensation framework. Part I: Description and Southern Great Plains case study.
- 1685 *Journal of Hydrometeorology*, 16(5), 1929-1945.
- Tawfik, A. B., Dirmeyer, P. A., & Santanello Jr, J. A. (2015). The heated
- 1687 condensation framework. Part II: Climatological behavior of convective initiation and
- land-atmosphere coupling over the conterminous United States. Journal of
- 1689 *Hydrometeorology*, 16(5), 1946-1961.
- Taylor, C. M., C. E. Birch, D. J. Parker, N. Dixon, F. Guichard, G. Nikulin, and G.
- M. S. Lister, New perspectives on land-atmosphere feedbacks from the African
- Monsoon Multidisciplinary Analysis, Atmos Sci Lett, 12(1), 38-44,
- 1693 doi:10.1002/asl.336, 2011.
- Taylor, C. M., C. E. Birch, D. J. Parker, N. Dixon, F. Guichard, G. Nikulin, and G.
- 1695 M. S. Lister, Modelling soil moisture precipitation feedbacks in the Sahel:
- importance of spatial scale versus convective parameterization, Geophys Res Lett,
- 1697 40(23), 6213–6218, doi:10.1002/2013GL058511, 2013.
- Taylor, C. M., D. J. Parker, and P. P. Harris, An observational case study of
- mesoscale atmospheric circulations induced by soil moisture, Geophys Res Lett,
- 1700 34(15), L15801, doi:10.1029/2007GL030572, 2007.
- Taylor, C. M., P. P. Harris, and D. J. Parker, Impact of soil moisture on the
- development of a Sahelian mesoscale convective system: a case-study from the
- 1703 AMMA Special Observing Period, Q J Roy Meteor Soc, 136(S1), 456-470,
- 1704 doi:10.1002/qj.465, 2009.
- Thiery, W., E. L. Davin, D. M. Lawrence, A. L. Hirsch, M. Hauser, and S. I.
- 1706 Seneviratne, Present-day irrigation mitigates heat extremes, J Geophys Res-Atmos,
- 1707 122(3), 1403–1422, doi:10.1002/2016JD025740, 2017.
- Thornley, J. H. M., Plant growth and respiration re-visited: maintenance respiration
- defined it is an emergent property of, not a separate process within, the system and

- why the respiration: photosynthesis ratio is conservative, *Annals of Botany*, 108(7),
- 1711 1365–1380, doi:10.1093/aob/mcr238, 2011.
- Thum, T., Zaehle, S., Köhler, P., Aalto, T., Aurela, M., Guanter, L., Kolari, P.,
- Laurila, T., Lohila, A., Magnani, F. and Tol, C.V.D., Modelling sun-induced
- fluorescence and photosynthesis with a land surface model at local and regional
- scales in northern Europe, *Biogeosciences*, 14(7), 1969–1987, doi:10.5194/bg-14-
- 1716 1969-2017, 2017.
- 1717 Torri, G., Z. Kuang, and Y. Tian, Mechanisms for convection triggering by cold
- pools, Geophys Res Lett, 42(6), 1943–1950, doi:10.1002/2015GL063227, 2015.
- 1719 Trenberth, Kevin E. (1999). Atmospheric Moisture Recycling: Role of Advection and
- 1720 Local Evaporation. Journal of Climate. 12 (5): 1368–1381. doi:10.1175/1520-
- 1721 0442(1999)012<1368:amrroa>2.0.co;2
- van der Ent, R. J., and O. A. Tuinenburg, The residence time of water in the
- 1723 atmosphere revisited, *Hydrol Earth Syst Sc*, 21(2), 779–790, doi:10.5194/hess-21-
- 1724 779-2017, 2017.
- van der Ent, R. J., H. H. G. Savenije, B. Schaefli, and S. C. Steele-Dunne, Origin and
- fate of atmospheric moisture over continents, Water resources Research, 46(9),
- 1727 doi:10.1029/2010WR009127, 2010.
- van Dijk, A.I., Gash, J.H., van Gorsel, E., Blanken, P.D., Cescatti, A., Emmel, C.,
- Gielen, B., Harman, I.N., Kiely, G., Merbold, L. and Montagnani, L., Rainfall
- interception and the coupled surface water and energy balance, Agr Forest Meteorol,
- 1731 214-215, 402-415, doi:10.1016/j.agrformet.2015.09.006, 2015.
- 1732 Vila-Guerau de Arellano, J., E. G. Patton, T. Karl, K. van den Dries, M. C. Barth, and
- J. J. Orlando, The role of boundary layer dynamics on the diurnal evolution of
- isoprene and the hydroxyl radical over tropical forests, J Geophys Res-Atmos,
- 1735 116(D7), 8032, doi:10.1029/2010JD014857, 2011.

- Vogel, M. M., R. Orth, F. Cheruy, S. Hagemann, R. Lorenz, B. J. J. M. van den Hurk,
- and S. I. Seneviratne, Regional amplification of projected changes in extreme
- temperatures strongly controlled by soil moisture-temperature feedbacks, *Geophys*
- 1739 Res Lett, 44(3), 1511–1519, doi:10.1002/2016GL071235, 2017.
- 1740 Vourlitis, G., et al., 2001: Seasonal variations in the net ecosystem CO exchange of a
- mature Amazonian transitional tropical forest (cerradão). Functional Ecology 2001
- 1742 15, 388–395
- Vourlitis, G., et al., 2002: Seasonal variations in the evapotranspiration of a
- transitional tropical forest of Mato Grosso, Brazil. Water resources research, 38, 6,
- 1745 1094, 10.1029/2000WR000122
- 1746 Vourlitis et al., 2008: Energy balance and canopy conductance of a tropical semi-
- deciduous forest of the southern Amazon Basin. Water resources research, 44,
- 1748 W03412, doi:10.1029/2006WR005526
- 1749 Vourlitis, G., et al., 2004: EFFECTS OF METEOROLOGICAL VARIATIONS ON
- 1750 THE CO₂ EXCHANGE OF A BRAZILIAN TRANSITIONAL TROPICAL
- 1751 FOREST. Ecological Applications, 14(4) 2004, S89–S100
- 1752
- 1753 Vourlitis et al., 2005: The Sensitivity of Diel CO₂ and H₂O Vapor Exchange of a
- 1754 Tropical Transitional Forest to Seasonal Variation in Meteorology and Water
- 1755 Availability. Earth Interactions 9 27
- Wang, J., F. J. F. Chagnon, E. R. Williams, A. K. Betts, N. O. Renno, L. A. T.
- Machado, G. Bisht, R. Knox, and R. L. Bras, Impact of deforestation in the Amazon
- 1758 basin on cloud climatology, *PNAS*, 106(10), 3670–3674,
- 1759 doi:10.1073/pnas.0810156106, 2009.
- Wang, J., R. L. Bras, and E. Eltahir, The impact of observed deforestation on the
- mesoscale distribution of rainfall and clouds in Amazonia, J Hydrometeorol, 1(3),
- 1762 267–286, 2000.
- Wang, S., A. H. Sobel, and Z. Kuang, Cloud-resolving simulation of TOGA-COARE
- using parameterized large-scale dynamics, J Geophys Res-Atmos, 118(12), 6290–
- 1765 6301, doi:10.1002/jgrd.50510, 2013.

- Wang, Y. P., and R. Leuning, A two-leaf model for canopy conductance,
- photosynthesis and partitioning of available energy I:, Agr Forest Meteorol, 91(1-2),
- 1768 89–111, doi:10.1016/S0168-1923(98)00061-6, 1998.
- Washington, R., R. James, H. Pearce, W. M. Pokam, and W. Moufouma-Okia, Congo
- Basin rainfall climatology: can we believe the climate models? *Philos T R Soc B*,
- 368(1625), 20120296–20120296, doi:10.1098/rstb.2012.0296, 2013.
- Wehr, R., R. Commane, J. W. Munger, J. B. McManus, D. D. Nelson, M. S. Zahniser,
- 1773 S. R. Saleska, and S. C. Wofsy, Dynamics of canopy stomatal conductance,
- transpiration, and evaporation in a temperate deciduous forest, validated by carbonyl
- sulfide uptake, 1–17, doi:10.5194/bg-2016-365, 2016.
- Werth, D., and R. Avissar, The local and global effects of Amazon deforestation, J
- 1777 Geophys Res-Atmos, 107(D20), 8087, doi:10.1029/2001JD000717, 2002.
- Williams M., Y. Malhi, A. D. Nobre, E. B. Rastetter, J. Grace, M. G. P. Pereira, Seasonal
- variation in net carbon exchange and evapotranspiration in a Brazilian rain forest: a
- modelling analysis. Plant Cell and Environment 21, 953-968 (1998); published online
- 1781 EpubOct (10.1046/j.1365-3040.1998.00339.x).
- 1782
- Wills, R. C., M. P. Byrne, and T. Schneider, Thermodynamic and dynamic controls
- on changes in the zonally anomalous hydrological cycle, Geo Res Letters, 43(9),
- 1785 4640–4649, doi:10.1002/2016GL068418, 2016.
- Wright, J. S., R. Fu, J. R. Worden, S. Chakraborty, N. E. Clinton, C. Risi, Y. Sun, and
- 1787 L. Yin, Rainforest-initiated wet season onset over the southern Amazon, *PNAS*,
- 1788 114(32), 8481–8486, doi:10.1073/pnas.1621516114, 2017.
- Wu, C.-M., B. Stevens, and A. Arakawa, What Controls the Transition from Shallow
- to Deep Convection? *J Atmos Sci*, 66(6), 1793–1806, doi:10.1175/2008JAS2945.1,
- 1791 2009.

- 1792 Xu, X., D. Medvigy, J. S. Powers, J. M. Becknell, and K. Guan, Diversity in plant
- hydraulic traits explains seasonal and inter-annual variations of vegetation dynamics
- in seasonally dry tropical forests, New Phytologist, 1–16, doi:10.1111/nph.14009,
- 1795 2016.
- Yano, J. I., and R. S. Plant, Convective quasi-equilibrium, Rev Geophys, 50(4),
- 1797 RG4004, doi:10.1029/2011RG000378, 2012.
- 1798 Yin, L., R. Fu, E. Shevliakova, and R. E. Dickinson, How well can CMIP5 simulate
- precipitation and its controlling processes over tropical South America? Climate
- dynamics, 41(11-12), 3127–3143, doi:10.1007/s00382-012-1582-y, 2013.
- Yu, H., L. A. Remer, M. Chin, H. Bian, R. G. Kleidman, and T. Diehl, A satellite-
- based assessment of transpacific transport of pollution aerosol, *J Geophys Res-Atmos*,
- 1803 113(D14), doi:10.1029/2007JD009349, 2008.
- Zahn, E., N. L. Dias, A. Araújo, L. D. A. Sá, M. Sörgel, I. Trebs, S. Wolff, and A.
- Manzi, Scalar turbulent behavior in the roughness sublayer of an Amazonian forest,
- 1806 Atmos. Chem. Phys, 16(17), 11349–11366, doi:10.5194/acp-16-11349-2016, 2016.
- Zeng, N., and J. D. Neelin, A land-atmosphere interaction theory for the tropical
- deforestation problem, *J Climate*, *12*(2-3), 857–872, 1999.
- Zeng, N., J. Neelin, K. Lau, and C. Tucker, Enhancement of Interdecadal Climate
- 1810 Variability in the Sahel by Vegetation Interaction, *Science*, 286(5444), 1537–1540,
- 1811 1999.
- Zeppel, M. J. B., J. D. Lewis, N. G. Phillips, and D. T. Tissue, Consequences of
- 1813 nocturnal water loss: a synthesis of regulating factors and implications for
- capacitance, embolism and use in models, Tree Physiol, 34(10), 1047–1055,
- doi:10.1093/treephys/tpu089, 2014.
- Zhang, K., de Almeida Castanho, A.D., Galbraith, D.R., Moghim, S., Levine, N.M.,
- Bras, R.L., Coe, M.T., Costa, M.H., Malhi, Y., Longo, M. and Knox, R.G., The fate
- of Amazonian ecosystems over the coming century arising from changes in climate,

1819 atmospheric CO 2, and land use, Global Change Biol, 21(7), 2569-2587, 1820 doi:10.1111/gcb.12903, 2015. 1821 Zhang, Y. J., F. C. Meinzer, and J. Qi, Midday stomatal conductance is more related 1822 to stem rather than leaf water status in subtropical deciduous and evergreen broadleaf 1823 trees, Plant Cell and Env, 36(1), 149–158, doi:10.1111/j.1365-3040.2012.02563.x, 1824 2013. 1825 Zhang, Y., R. Fu, H. Yu, R. E. Dickinson, R. N. Juarez, M. Chin, and H. Wang, A 1826 regional climate model study of how biomass burning aerosol impacts land-1827 atmosphere interactions over the Amazon, Journal of Geophysical Research: 1828 Atmospheres (1984–2012), 113(D14), 1042, doi:10.1029/2007JD009449, 2008. 1829 Zhang, Y., R. Fu, H. Yu, Y. Qian, R. Dickinson, M. A. F. Silva Dias, P. L. da Silva 1830 Dias, and K. Fernandes, Impact of biomass burning aerosol on the monsoon 1831 circulation transition over Amazonia, Geophys Res Lett, 36(10), 1509, 1832 doi:10.1029/2009GL037180, 2009. 1833 Zhuang, Y., R. Fu, and J. A. Marengo, Seasonal variation of shallow-to-deep 1834 convection transition and its link to the environmental conditions over the Central Amazon, J Geo Res: Atmo, doi:10.1002/(ISSN)2169-8996, 2017. 1835 1836 1837

Table 1. The surface friction velocity, subcloud layer height (where the minimum of virtual potential temperature flux occurs), ratio of subcloud layer height and Obukhov length, ratio of surface friction velocity and Deardorff convective velocity scale, and the total number of identified clouds for 12 time instants in each case.

Case	S3	S2	S1	CTL	R1	R2	R3
$u_* u_* [m \ s^{-1}]$	0.07	0.14	0.21	0.28	0.35	0.42	0.56
z_i [m]	590	590	590	590	590	610	630
z_i / L	392. 1	49.0	14.5	6.1	3.1	1.9	0.8
u_*/w_* u_*/w_*	0.10	0.20	0.30	0.40	0.50	0.60	0.79
$N_{ m cloud}$	2248	2229	2283	2302	2250	2703	2776

1857	List of Figures
1858	
1859 1860 1861 1862 1863 1864 1865	Figure 1: Snapshot of cloud cover over the Amazon basin on 2018, Sept 25 (courtesy NASA Earth Observatory, MODIS visible bands). Small clouds are shallow convective clouds, highlighting surface Bowen ratio changes between the river and the forest. On the left, the deep convective cells do not follow the surface heterogeneity (and is much larger in scale). Not the cold pool bow effect on the bottom left corner, with no clouds sithin the cold pools and clouds on the edge of the cold pool.
1866	Figure 2: Diurnal cycle in local hour of dry (red) and wet (blue) season observations of
1867	precipitation at K34, near Manaus, along with their standard deviation averaged across
1868	years 2010-2014.
1869	Figure 3: Seasonal variations in Evapotranspiration (ET) from WECANN, Precipitation
1870	(Precip) based on GPCP in units of energy (W/m2, by multiplying it by the latent heat of
1871	vaporization), Net Radiation (Rn) from CERES and Gross Primary Production (GPP)
1872	based on WECANN informed by Solar-Induced Fluorescence (SIF) over the wet part of
1873	the Amazon (top left), the Savanna region of Brazil (top right), over Indonesia (bottom
1874	left) and over the Congo basin (bottom right).
1875	Figure 4: Seasonality of Precipitation based on GPCP in the tropics in December-
1876	January-February (a), March-April-May (b), June-July-August (c), and September-
1877	October-November (SON) and its latitudinal average (e).
1878	Figure 5: same as Figure 4 but for Gross Primary Production (GPP)
1879	Figure 6: same as Figure 4 for latent heat flux LE
1880	Figure 7: same as Figure 4 for sensible heat flux H
1881	Figure 8: same as Figure 4 for evaporative fraction (EF), the ratio of LE to H+LE.
1882	Figure 9: same as Figure 4 for sea-level surface moist static energy flux, the sum of
1883	sensible heat flux H and latent heat flux
1884	Figure 10: Schematic showing the vertical structure of light and water limitations in a
1885	tropical forest.
1886	Figure 11: Climatology of the diurnal cycle of leaf water potential and top soil water
1887	potential in the dry and wet seasons in Caxiuana, Brazil simulated by the Community
1888	Land Model (CLM) with plant hydraulics.

- 1889 Figure 12: Land-atmosphere feedback strength (change in the variance due to the
- 1890 feedback) between Precipitation and ET (top) and Photosynthetically Active Radiation
- 1891 (PAR) (bottom) based on recent metric developed by Green et al. [2017] using a
- multivariate Granger causality approach.
- Figure 13: (a) Schematic of the key elements of the convective margins framework as
- 1894 applied along an inflow path across northeastern South America. The solid blue and
- black lines are precipitation and vertically-integrated moisture for steady-state conditions,
- 1896 while the dashed blue and black lines correspond to precipitation and vertically-
- integrated moisture "smeared out" in the presence of time-varying, transient behavior.
- 1898 Adapted from Figure 2 of Lintner and Neelin (2009). (b) Rainfall longitudinal transects
- 1899 from the Climate Anomaly Monitoring System (CAMS) raingauge-derived precipitation
- data for September-October-November for the period 1950-2000 for El Niño (red), La
- Niña (blue), and all (black) years, averaged over 3.75°S-1.75°S. From Figure 4b of
- 1902 Lintner and Neelin (2007).
- 1903 Figure 14: Mesoscale heterogeneity impact on cloud generation in the dry season. a)
- 1904 Typical perspective regarding the impact of deforestation and clearings generating deep
- 1905 convective clouds and b) more realistic impact, in terms of mostly a modification of
- shallow convection cloud cover, impacting radiation more than precipitation.
- 1907 Figure 15: MODIS visible image of the Northwestern Amazon as the basin transition into
- 1908 the wet season. In the dry season surface heterogeneity whether due to rivers, forest-
- 1909 deforested patches or land-ocean contrast are very clear. In the wet season those sharp
- 1910 gradients disappear as cloud cover mostly dominated by deep convection starts
- organizing at scales independent from the surface heterogeneity.
- Figure 16: Continental recycling ratio, ρ , and recycling length scale, λ , normalized by
- length scale, L, along the inflow direction x for atmospheric moisture either increasing or
- decreasing along the inflow path in the idealized model of Schäfli et al. (2012). ρ
- represents how much of the rainfall is derived from terrestrial evapotranspiration, while λ
- 1916 represents the length scale over which evapotranspired water is removed from the
- 1917 atmosphere via precipitation. Generally ρ increases for larger distances into the
- 1918 continental interior, meaning recycling increases in importance, while λ decreases. From
- 1919 Figure 8 of Schäfli et al. (2012).

Figure 17: 10 day-back trajectory analysis over several regions of the continental tropics, along with LAI, mean TRMM estimated rainfall, and GLDAS ET estimates.

Figures




Figure 1: Snapshot of cloud cover over the Amazon basin on 2018, Sept 25 (courtesy NASA Earth Observatory, MODIS visible bands). Small clouds are shallow convective clouds, highlighting surface Bowen ratio changes between the river and the forest. On the left, the deep convective cells do not follow the surface heterogeneity (and is much larger in scale). Not the cold pool bow effect on the bottom left corner, with no clouds sithin the cold pools and clouds on the edge of the cold pool.

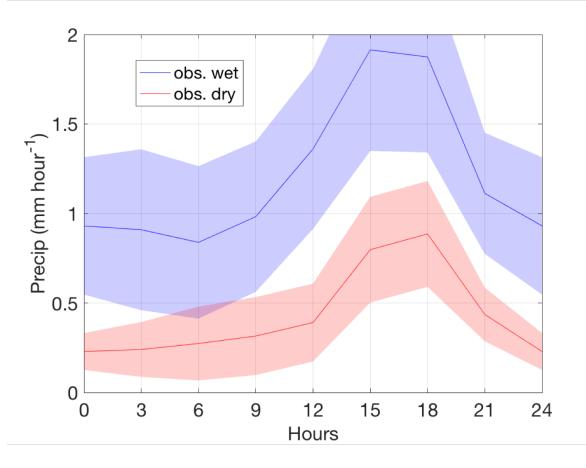


Figure 2: Diurnal cycle in local hour of dry (red) and wet (blue) season observations of precipitation at K34, near Manaus, along with their standard deviation averaged across years 2010-2014.

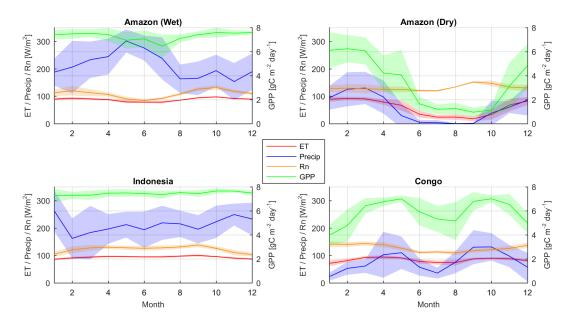


Figure 3: Seasonal variations in Evapotranspiration (ET) from WECANN, Precipitation (Precip) based on GPCP in units of energy (W/m², by multiplying it by the latent heat of vaporization), Net Radiation (Rn) from CERES and Gross Primary Production (GPP) based on WECANN informed by Solar-Induced Fluorescence (SIF) over the wet part of the Amazon (top left), the Savanna region of Brazil (top right), over Indonesia (bottom left) and over the Congo basin (bottom right).

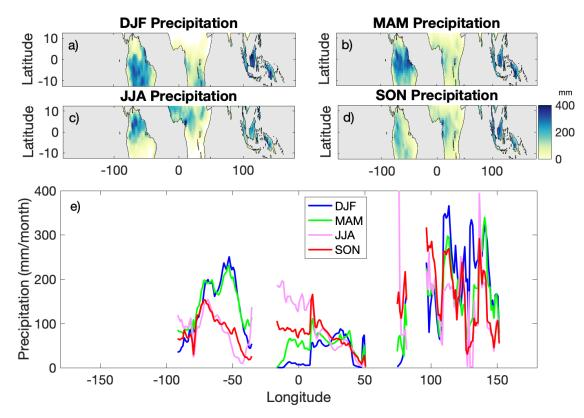


Figure 4: Seasonality of Precipitation based on GPCP in the tropics in December-January-February (a), March-April-May (b), June-July-August (c), and September-October-November (SON) and its latitudinal average (e).

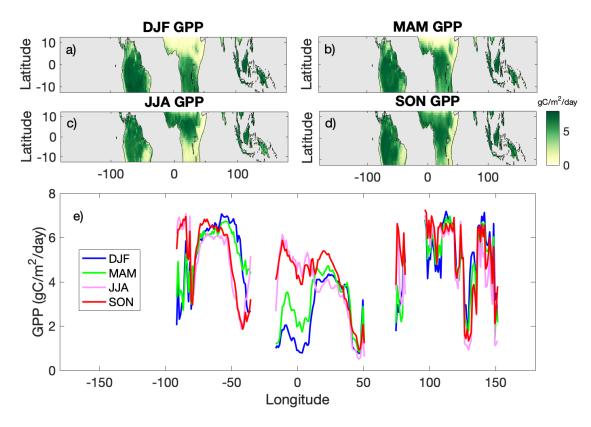


Figure 5: same as Figure 4 but for Gross Primary Production (GPP)

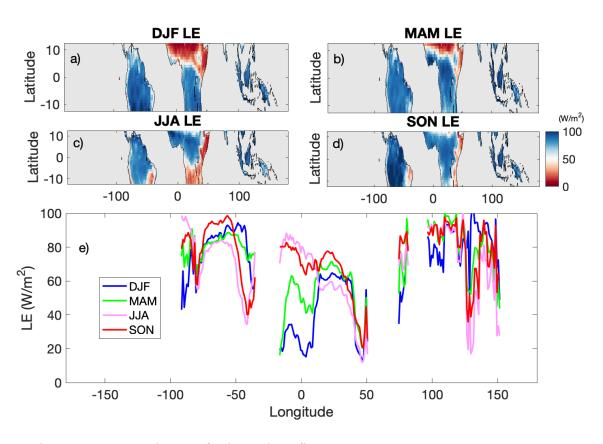


Figure 6: same as Figure 4 for latent heat flux LE

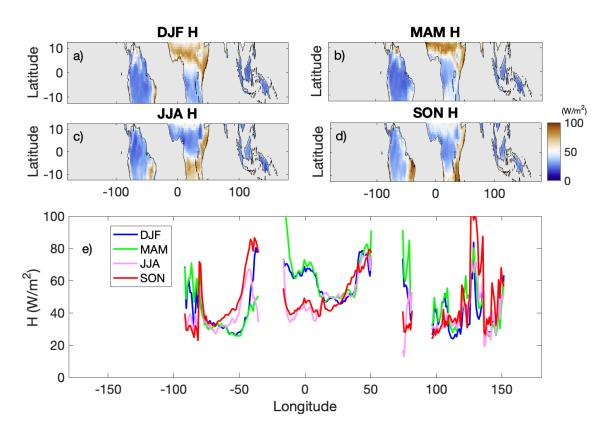


Figure 7: same as Figure 4 for sensible heat flux H

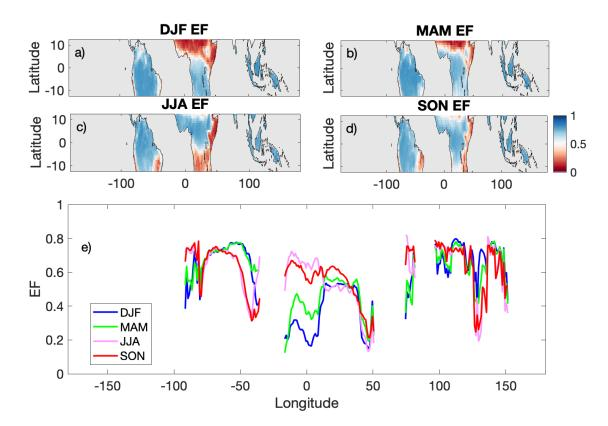


Figure 8: same as Figure 4 for evaporative fraction (EF), the ratio of LE to H+LE.

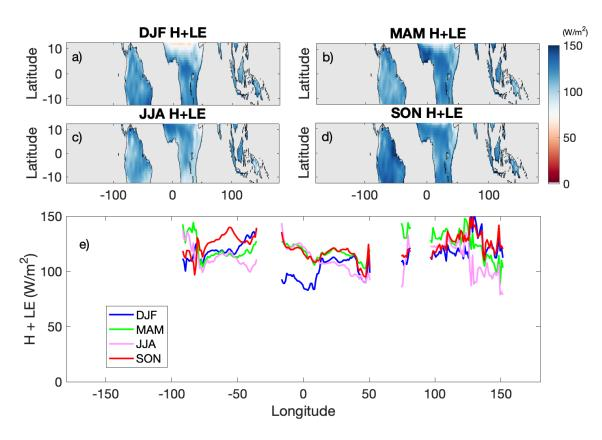


Figure 9: same as Figure 4 for sea-level surface moist static energy flux, the sum of sensible heat flux H and latent heat flux





Figure 10: Schematic showing the vertical structure of light and water limitations in a tropical forest.

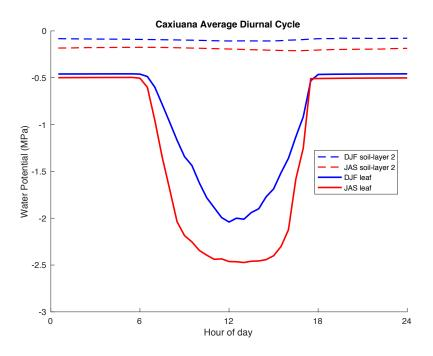


Figure 11: Climatology of the diurnal cycle of leaf water potential and top soil water potential in the dry and wet seasons in Caxiuana, Brazil simulated by the Community Land Model (CLM) with plant hydraulics.



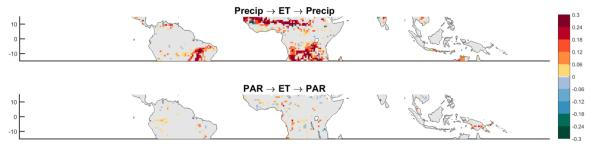
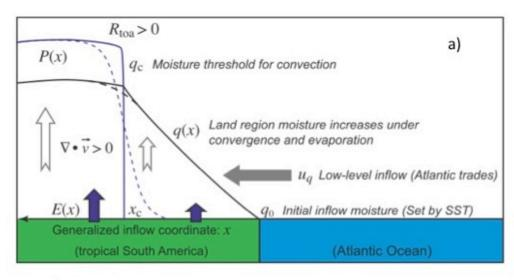


Figure 12: Land-atmosphere feedback strength (change in the variance due to the feedback) between Precipitation and ET (top) and Photosynthetically Active Radiation (PAR) (bottom) based on recent metric developed by Green et al. [2017] using a multivariate Granger causality approach.



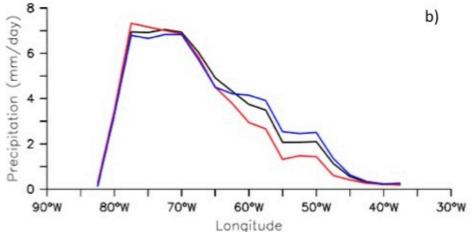


Figure 13: (a) Schematic of the key elements of the convective margins framework as applied along an inflow path across northeastern South America. The solid blue and black lines are precipitation and vertically-integrated moisture for steady-state conditions, while the dashed blue and black lines correspond to precipitation and vertically-integrated moisture "smeared out" in the presence of time-varying, transient behavior. Adapted from Figure 2 of Lintner and Neelin (2009). (b) Rainfall longitudinal transects from the Climate Anomaly Monitoring System (CAMS) raingauge-derived precipitation data for September-October-November for the period 1950-2000 for El Niño (red), La Niña (blue), and all (black) years, averaged over 3.75°S-1.75°S. From Figure 4b of Lintner and Neelin (2007).

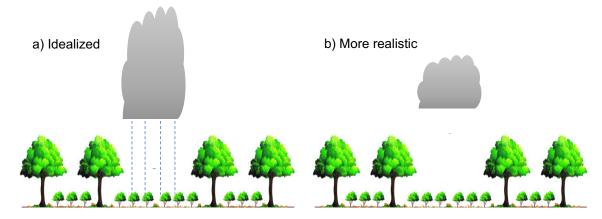


Figure 14: Mesoscale heterogeneity impact on cloud generation in the dry season. a) Typical perspective regarding the impact of deforestation and clearings generating deep convective clouds and b) more realistic impact, in terms of mostly a modification of shallow convection cloud cover, impacting radiation more than precipitation.


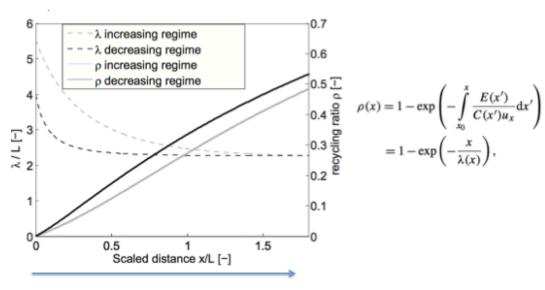


Figure 15: MODIS visible image of the Northwestern Amazon as the basin transition into the wet season. In the dry season surface heterogeneity whether due to rivers, forest-deforested patches or land-ocean contrast are very clear. In the wet season those sharp gradients disappear as cloud cover mostly dominated by deep convection starts organizing at scales independent from the surface heterogeneity.



2022 Coast to continental interior

Figure 16: Continental recycling ratio, ρ , and recycling length scale, λ , normalized by length scale, L, along the inflow direction x for atmospheric moisture either increasing or decreasing along the inflow path in the idealized model of Schäfli et al. (2012). ρ represents how much of the rainfall is derived from terrestrial evapotranspiration, while λ represents the length scale over which evapotranspired water is removed from the atmosphere via precipitation. Generally ρ increases for larger distances into the continental interior, meaning recycling increases in importance, while λ decreases. From Figure 8 of Schäfli et al. (2012).

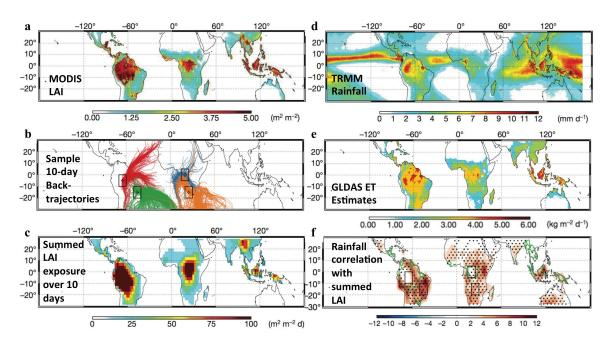


Figure 17: 10 day-back trajectory analysis over several regions of the continental tropics, along with LAI, mean TRMM estimated rainfall, and GLDAS ET estimates.