

Global downscaling of remotely sensed soil moisture using neural networks

Seyed Hamed Alemohammad^{1,2,3}, Jana Kolassa^{4,5}, Catherine Prigent^{1,2,6}, Filipe Aires^{1,2,6}, and Pierre Gentine^{1,2,7}

¹Department of Earth and Environmental Engineering, Columbia University, New York, NY, USA

²Columbia Water Center, Columbia University, New York, NY, USA

³Radiant Earth Foundation, Washington, DC, USA

⁴Universities Space Research Association, Columbia, MD, USA

⁵Global Modelling and Assimilation Office, NASA Goddard Space Flight Center, Greenbelt, MD, USA

⁶Observatoire de Paris, 75014 Paris, France

⁷Earth Institute, Columbia University, New York, NY, USA

Correspondence: Pierre Gentine (pg2328@columbia.edu)

Received: 21 November 2017 – Discussion started: 8 February 2018 Revised: 2 August 2018 – Accepted: 14 September 2018 – Published: 17 October 2018

Abstract. Characterizing soil moisture at spatiotemporal scales relevant to land surface processes (i.e., of the order of 1 km) is necessary in order to quantify its role in regional feedbacks between the land surface and the atmospheric boundary layer. Moreover, several applications such as agricultural management can benefit from soil moisture information at fine spatial scales. Soil moisture estimates from current satellite missions have a reasonably good temporal revisit over the globe (2–3-day repeat time); however, their finest spatial resolution is 9 km. NASA's Soil Moisture Active Passive (SMAP) satellite has estimated soil moisture at two different spatial scales of 36 and 9 km since April 2015. In this study, we develop a neural-network-based downscaling algorithm using SMAP observations and disaggregate soil moisture to 2.25 km spatial resolution. Our approach uses the mean monthly Normalized Differenced Vegetation Index (NDVI) as ancillary data to quantify the subpixel heterogeneity of soil moisture. Evaluation of the downscaled soil moisture estimates against in situ observations shows that their accuracy is better than or equal to the SMAP 9 km soil moisture estimates.

1 Introduction

Soil moisture is a key variable constraining the fluxes between the land surface and the atmosphere boundary, and therefore it plays a key role in regulating the feedbacks between the terrestrial water, carbon and energy cycles (Berg et al., 2014; McColl et al., 2017; Seneviratne et al., 2010). Soil moisture partitions the surface energy between latent heat and sensible heat fluxes (Entekhabi et al., 1996; Gentine et al., 2007, 2011; Koster et al., 2010). Moreover, plant photosynthesis is regulated by the water available to the plants through their roots, along with atmospheric conditions (Rodríguez-Iturbe and Porporato, 2007; Seneviratne et al., 2010; Volk et al., 2000). Finally, soil moisture regulates surface water fluxes including infiltration and surface runoff generation (Salvucci, 1993; Salvucci and Entekhabi, 1994; Sun et al., 2011). Therefore, there is a need to characterize soil moisture at spatial scales relevant to the representation of land surface and mesoscale processes in the atmosphere. This can potentially improve representation of evapotranspiration, runoff and precipitation in hydrologic and weather prediction models and result in improved predictive skills (Gedney and Cox, 2003). In addition, knowledge of soil moisture at fine spatial scales is necessary to improve farming practices and optimize irrigation scheduling.

Soil moisture spatial variability is regulated by several factors including but not limited to precipitation, soil texture, surface vegetation and topography. A combination of these factors results in high spatial heterogeneity for soil moisture (Blöschl and Sivapalan, 1995; Famiglietti et al., 2008; Manfreda et al., 2007; Peng et al., 2017; Western and Blöschl, 1999).

Current global soil moisture estimates are available at coarse spatial scales (between 9 and 40 km), which limits their suitability for applications such as evapotranspiration modeling, particularly in regions with high atmospheric convection as well as farm management. Therefore, several approaches have been introduced to downscale soil moisture retrievals at finer resolution (~ 1 km) (Hatfield, 2001; Mascaro et al., 2011; Merlin et al., 2006, 2008c; Peng et al., 2017; Piles et al., 2011; Srivastava et al., 2013). Here, our objective is to generate a global downscaling product using Soil Moisture Active Passive (SMAP) measurements (Chan et al., 2016; Colliander et al., 2017; Entekhabi et al., 2010).

Soil moisture downscaling can be conducted through different strategies. The first one is to use the synergy of active and passive observations to take advantage of highly accurate but coarse-resolution passive observations and active measurements available at higher spatial resolution but not as directly related to soil moisture as passive microwave measurements (Das et al., 2011; Jagdhuber et al., 2015, 2016; Leroux et al., 2016; Montzka et al., 2016; Njoku et al., 2002; Piles et al., 2009; Wu et al., 2017). However, due to the failure of the SMAP active instrument in July 2015, these approaches are not directly applicable to SMAP.

Another approach to downscaling is to use ancillary data in combination with coarse-scale soil moisture estimates to describe the spatial heterogeneity of soil moisture. Several studies have used this approach to develop soil moisture at fine spatial scales (Chakrabarti et al., 2016, 2017; Mascaro et al., 2011; Piles et al., 2011, 2014; Srivastava et al., 2013; Verhoest et al., 2015). However, there are limitations in these techniques. Some of them use a linear or nonlinear relationship (i.e., a projection) to define the impact of spatial heterogeneity using ancillary data, typically in combination with an energy balance model to relate surface temperature and soil moisture (Colliander et al., 2017a; Merlin et al., 2005, 2008c, a, b). A major issue is that surface temperature at finer spatial scales from satellites cannot be estimated under cloudy conditions. Moreover, surface temperature cannot be used as a signature of soil moisture in energy-limited conditions. The other group of downscaling methods uses complex and computationally intensive disaggregation algorithms that are typically unsuitable for global applications. Another group of methods uses physical land surface models at fine spatial scales as information useful for downscaling, which adds significant uncertainty to the downscaling due to the errors of the model parameter estimates (Ines et al., 2013; Merlin et al., 2006; Roerink et al., 2000; Shin and Mohanty, 2013). Merlin et al. (2009, 2013) also developed a sequential technique to use satellite observations at different scales and sequentially downscale soil moisture observations from a 40 km scale to 1 km scale and then 100 m. Peng et al. (2017) provide a more detailed review of the current status of soil moisture downscaling algorithms and their advantages and disadvantages.

Our approach in this study is to use neural networks (NNs) to develop a downscaling algorithm for SMAP soil moisture estimates at the global scale. The capability of NNs in learning complex relationships between inputs and target data as well as their quick run time after training are among the reasons for their popularity in Earth science and remote sensing problems. In recent years, NNs have been used to develop soil moisture retrieval algorithms from either passive or active instruments or a combination of both (Aires et al., 2012; Alemohammad et al., 2017a; Jiménez et al., 2013; Kolassa et al., 2013, 2016, 2017, 2018; Rodríguez-Fernández et al., 2017, 2015). They have also been used to retrieve surface turbulent fluxes from remote sensing observations (Alemohammad et al., 2017b; Jiménez et al., 2009).

Our final product is soil moisture estimates at 2.25 km spatial resolution with full global coverage every 2-3 days as dictated by the SMAP orbit from April 2015 until the end of March 2017 (the first 2 years of the SMAP mission). The 2.25 km spatial resolution is chosen since we use SMAP 36 and 9 km (1/4 of 36 km) soil moisture products for training and developing the scaling relationship. This relationship is used to estimate soil moisture at the finer 2.25 km resolution, which is 1/4 of 9 km. We explicitly emphasize that we assume that the scaling between 36 and 9 km is similar to between 9 and 2.25 km. Unfortunately, there is no current way to systematically test a potential scale dependence of such scaling, but the systematic comparisons with observations are used as an indirect validation of this assumption. Moreover, we use ancillary data that are available at the global scale at all times (monthly Normalized Differenced Vegetation Index, NDVI, and topographic index) to mitigate issues with current downscaling algorithms.

2 Datasets

In order to perform the downscaling algorithm, we use three remote-sensing-based observations: (1) SMAP-estimated coarse-resolution soil moisture (Sect. 2.1), (2) Normalized Difference Vegetation Index (NDVI) as a vegetation index that is strongly correlated with soil moisture spatial patterns (Sect. 2.2) and (3) a topographic index to account for the location of water in the landscape (Sect. 2.3).

These data are provided on different spatial grids and are reprojected to a common grid for our analysis (Sect. 3.1). Moreover, in situ soil moisture data that are used for evaluation are introduced in Sect. 2.4.

2.1 SMAP soil moisture

The SMAP satellite estimates surface soil moisture (within the top 5 cm of the soil) across the globe with a 2–3-day re-

peat time (Entekhabi et al., 2010). SMAP uses a passive Lband microwave radiometer (1.4 GHz), which is known to be sensitive to surface soil moisture and transparent to clouds and atmospheric moisture. Brightness temperature observations from SMAP are used together with ancillary data on vegetation conditions and surface temperature to estimate the soil dielectric constant from a zeroth-order radiative transfer model, commonly referred to as the τ - ω model (Jackson, 1993; Jackson and Schmugge, 1991; Kurum et al., 2011). Finally, soil dielectric constant estimates are converted to volumetric soil moisture estimates using soil texture data (Chan et al., 2016; O'Neill et al., 2015). Measurements from SMAP are available from April 2015 to present.

In this study, we use two SMAP Level 3 (L3) passive soil moisture products. The first is the version 4.0 SPL3SMP product, which estimates soil moisture on the 36 km Equal-Area Scalable Earth Grid (EASE-grid 2.0) (O'Neill et al., 2016b). This product provides soil moisture estimates for both the morning (06:00) and evening (18:00) overpasses of the satellite; however, we only use the morning overpasses in this study since observation errors are minimized due to the Faraday rotation and soil and canopy temperatures are in equilibrium in the morning. The second is the version 1.0 SPL3SMP_E product, which estimates soil moisture with an enhanced spatial resolution posted on 9km EASE-grid 2.0 (O'Neill et al., 2016a). Both of the products use the same brightness temperature observations from the SMAP radiometer; however, in the enhanced product, spatial resolution is enhanced using the Backus-Gilbert interpolation technique (Chan et al., 2017; Chaubell et al., 2016). While the SPL3SMP_E product is posted on a 9 km EASE 2.0 grid, its native resolution is coarser (~ 33 km). Chan et al. (2017) provide a detailed explanation of how the native resolution and grid spacing of this product are different. Both products are downloaded from the National Snow and Ice Data Center (NSIDC) at https://nsidc.org/data/smap/smap-data.html (last access: 1 July 2017).

To be consistent with the SMAP grid, we reproject our ancillary data to EASE-grid 2.0 at the respective spatial resolutions. Moreover, our final downscaled soil moisture estimates are at 2.25 km spatial resolution on the EASE-grid 2.0, which is nested within the 9 and 36 km grids of SMAP L3 soil moisture estimates (Sect. 3.1).

2.2 MODIS NDVI

Plants' photosynthesis and subsequently vegetation greenness are regulated by the moisture available to plants through their roots, as well as atmospheric conditions (Béziat et al., 2013; Kool et al., 2014; Wang et al., 2014). In turn, vegetation modifies its soil moisture environment through changes in the partitioning of evapotranspiration and through precipitation interception (Coenders-Gerrits et al., 2013; Markewitz et al., 2010). Therefore, surface vegetation cover can be a proxy for the spatial heterogeneity of soil moisture. Vegetation greenness indices such as NDVI are estimated by observations at red and near-infrared frequencies and have relatively high spatial resolution. In this study, we use monthly mean values of NDVI from the MODerate resolution Imaging Spectroradiometer (MODIS) instrument on board the Terra satellite. We use version 006 of the MYD13A3 product that provides vegetation indices on a 1 km spatial resolution at the global scale (Didan, 2015).

MODIS estimates are provided on a sinusoidal grid, and due to its high resolution, data are divided into $10^{\circ} \times 10^{\circ}$ tiles. In order to reproject these data to SMAP EASE-grid 2.0, we used two open-source libraries in Python. First, the pyModis library was used to mosaic all the tiles together and generate one global map for each measurement. Next, the GDAL library was used to reproject MODIS estimates from its original 1 km sinusoidal grid to the EASE-grid 2.0s.

2.3 Topographic index

The topographic index (TI) or topographic wetness index is a measure of the soil's saturation tendency given the upstream drainage area and the slope of the local outflow (Marthews et al., 2015). This index is a good proxy for the heterogeneity of soil moisture at the watershed scale and thus could be expected to provide useful information on landscape moisture organization. Here, we use the TI at 15 arcsec spatial resolution developed by Marthews et al. (2015). We upscaled the TI values to the EASE-grid 2.0 at 36, 9 and 2.25 km to be used as ancillary data.

2.4 International Soil Moisture Network (ISMN)

In situ soil moisture observations from a set of local networks are provided through the ISMN and are used to independently evaluate the performance of our downscaling algorithm. ISMN collects and standardizes soil moisture observations from several networks around the globe (Dorigo et al., 2011, 2013). The spatial density of probes and their measurement depth varies across different networks. In this study, we only use data from networks that have measurements at a depth of 5 cm below the surface (the nominal penetration depth of SMAP) during the first 2 years of the SMAP mission. Moreover, we only keep stations that have at least 20 measurements collocated coincidently in time with SMAP observations which are 06:00 local time. As a result, we only use data from the following 10 networks: FMI (8 stations), iRON (4 stations), REMEDHUS (20 stations), RSMN (19 stations), SCAN (159 stations), SMOSMANIA (17 stations), SNOTEL (344 stations), SOILSCAPE (10 stations), TERENO (5 stations) and USCRN (98 stations) (Albergel et al., 2008; Bell et al., 2013; Calvet et al., 2007; Moghaddam et al., 2010, 2016; Zacharias et al., 2011). Figure S6 in the Supplement shows the spatial distribution of these stations.

3 Methodology

Our downscaling algorithm is based on an NN approach that uses the two soil moisture estimates from SMAP at 36 and 9 km for training, and then retrieves soil moisture at 2.25 km spatial resolution using the 9 km estimates from SMAP. The NN relates the coarse-scale soil moisture and NDVI estimates as well as the fine-scale NDVI estimates as input to the fine-scale soil moisture estimates as output. To do so, we assume that the scaling relationship between 36 and 9 km soil moisture estimates is the same as the scaling relationship between 9 and 2.25 km estimates. To the best of our knowledge, this is the first time that the assumption of a similar scaling relationship is used to downscale soil moisture, while it has been shown that soil moisture has a fractal scaling property across scales (Famiglietti et al., 2008). In the following the spatial grid setup, data preprocessing and NN training are explained.

3.1 Spatial grids

SMAP observations are provided on the EASE-grid 2.0 at different spatial resolutions. The advantage of this grid is the possibility of having nested grids at different spatial resolutions. In this case, SMAP's original radiometer-only soil moisture estimates are at 36 km resolution and the enhanced estimates are at 9 km resolution, which is nested within the 36 km one. Since we use the relationship between the 36 and 9 km grids (1/4 of the original scale) to train our NN algorithm, our final downscaled estimates also have a spatial resolution of 1/4 of the 9 km product, which is used as input in the retrieval step. This results in a spatial resolution of 2.25 km on the EASE-grid 2.0. Figure 1 shows the setup of grids used in the training and retrieval steps.

To the best of our knowledge, EASE-grid 2.0 at 2.25 km has not been used in any other product before. Therefore, we defined the grid using the same parameters as for 36 and 9 km (listed in Brodzik et al., 2012, 2014), other than the grid spacing which is set to 2252.0138025365 m (equal to 1/4 of the grid spacing for the 9 km grid).

Our NN algorithm estimates soil moisture at a given pixel of the finer resolution grid (the hatched pixel on the black grid in Fig. 1). To generate the coarse-scale soil moisture estimates that are used as input to the NN algorithm, we use a moving window averaging at the coarser resolution grid (the green pixel in Fig. 1) that is centered on the target pixel at the finer grid. In the training step, this moving window is 45 km (applied over the 36 km product) and in the retrieval step, the moving window is 11.25 km (applied over the 9 km product). All the inputs to the algorithm are averaged at the scale of the moving window from the coarse-resolution grid using an area-weighted averaging. The only disadvantage of the moving window technique is that we cannot retrieve soil moisture at the finer scale near coastal regions or places where SMAP does not provide estimates of soil moisture (such as urban

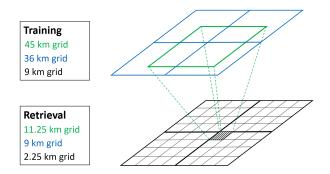


Figure 1. Two levels of spatial grids used for training and retrieval steps in the NN algorithm. While both steps have similar grid structures, the spatial resolutions are different as listed here.

areas, ice covered regions and frozen soil conditions). While this is a limitation of our approach, its impact on the spatial coverage of our downscaled soil moisture estimates is very limited geographically. This limitation can potentially be improved by incorporating an extrapolation algorithm that uses NDVI to estimate soil moisture in coastal pixels (Aires et al., 2017). Moreover, we used the static waterbodies' mask from the SMAP 9 km soil moisture product and masked out all pixels that have a water fraction of more than 10%. The reason is that a high water fraction impacts brightness temperature observations and results in a biased estimate of soil moisture. We also observed higher discrepancies between the SMAP 36 and 9 km soil moisture estimates in regions with a high water fraction (not shown here).

3.2 Neural network setup

Our retrieval algorithm is a statistical approach based on NNs. NNs use a set of training data to learn the relationship between inputs and outputs without explicitly modeling the physical relationship between them. This is a powerful statistical approach and has been shown to be able to approximate any continuous function (Cybenko, 1989). NNs consist of a set of layers and neurons in each layer that mimic the neural system in humans' brains. Each neuron has a weight and bias corresponding to the neurons from its previous layer. The output of a neuron is a linear summation of the weighted inputs plus the bias that goes through an activation function. In each multi-layered perceptron (MLP) NN (Rumelhart et al., 1985), there is an input layer, an output layer and one or more hidden layers in between. The number of neurons in the input layer is equal to the number of inputs provided, and the number of neurons in the output layer is equal to the number of outputs given to the NN during training.

The right choice of the number of neurons in the hidden layer and number of hidden layers depends on the complexity of the relationship between inputs and outputs. While having more hidden layers and neurons can potentially increase estimation accuracy, it might result in overfitting to training data. This means that the NN has lower accuracy when applied to other independent data. To avoid overfitting, we use the simplest network (i.e., minimum of hidden layers and neurons) that has an acceptable estimation accuracy. Moreover, we use an extensive and representative set of data for training that covers the full range of soil moisture dynamics across different climates and surface conditions. Furthermore, we test the generalization ability of the NN in an independent dataset.

We use the first 2 years of data from SMAP beginning on 1 April 2015 until 31 March 2017. For training data, we sample SMAP soil moisture estimates every 10 days at the global scale. This results in 46.3 million data points after removing pixels with a high percentage of waterbodies. For validation, we sample the SMAP data every 5 days with a 1-day lag with respect to the training data at the global scale; therefore, training and validation samples are mutually exclusive. This results in 92 million data points after removing pixels with a high percentage of waterbodies.

During training the weights and biases of each neuron are estimated iteratively by minimizing a mean squared error cost function using a gradient descent algorithm with back propagation (Hagan and Menhaj, 1994; Rumelhart et al., 1985). For this purpose, training data are divided into three categories of training (60%), validation (20%) and testing (20%). After each iteration on the training category, the validation data are used to check for overfitting and test data are used to check convergence. When changes in the cost function are smaller than a threshold, training stops, and weights and biases that resulted in the best performance are selected as the parameters of the network. The validation data used here should not be mistaken with the independent validation dataset sampled mutually exclusive to the training dataset. Throughout the paper, the term "validation data" will be used to refer to the dataset sampled mutually exclusive to the training data (explained in the previous paragraph) and to evaluate the performance of the NN training in terms of overfitting.

We trained a set of networks with a number of hidden layers between 1 and 5 and a number of neurons in each hidden layer between 1 and 15. After evaluating their performance, we selected the network with one hidden layer and five neurons, which has a good accuracy, while adding more hidden layers or neurons did not change the performance. We use the hyperbolic tangent sigmoid function as the activation function for the hidden layer, a standard practice, and a linear function as the activation function for the output layer.

3.3 Inputs and downscaling schemes

We develop four different schemes with an increasing number of ancillary inputs for downscaling SMAP soil moisture estimates. In this section, we introduce each of them, and we compare their performance in Sect. 4. At the end, only one scheme was selected to provide the final downscaled soil moisture estimates. Scheme R1 has the three following inputs: soil moisture estimates from SMAP on the moving window grid at the coarse-scale resolution (45 km for training and 11.25 km for retrieval), mean NDVI at the coarse-scale moving window and NDVI in the target pixel at the fine-scale grid (9 km for training and 2.25 km for retrieval).

Scheme R2 has all the inputs in scheme R1 plus standard deviation of NDVI at the fine-scale pixels within the moving window. For example, in the training step there are 25 9 km pixels within the 45 km moving window. We estimate the standard deviation of those, and input these into the network. This estimate provides a proxy of the heterogeneity within the coarse-scale grid.

Scheme R3 has all the inputs in scheme R1 plus TI at the moving window of the coarse scale and TI in the target pixel at the fine-scale grid.

Scheme R4 has all the inputs from schemes R1–R3. Table 1 lists all the four schemes and their respective inputs. For each scheme, the 9 km SMAP soil moisture estimates are used as the NN target data.

4 Results

In this section, we first present the results of NN training and evaluation of the downscaling from 36 to 9 km. We only present the results from Scheme R1, since all four schemes have similar performances. Next, we apply the downscaling scheme to the entire 2-year SMAP data record and generate soil moisture at 2.25 km spatial resolution. Finally, we evaluate the accuracy of downscaled soil moisture from all the four schemes using in situ soil moisture estimates from the ISMN dataset.

4.1 Evaluating NN training

To evaluate the success of the NN training, we compute the correlation coefficient (R^2) and the unbiased root mean square difference (ubRMSD) between the NN estimates and the target data for the training and validation data. We compare the metrics aggregated across all the data and spatially at each pixel.

Figure 2 shows the density scatterplot of 9 km NN estimates versus target 9 km soil moisture data in the training and validation datasets. Both datasets have similar ubRMSD and R^2 , which shows that the NN is able to generalize beyond the training data. An R^2 value of ~ 0.98 is an almost perfect correlation between the target and estimates, and indicates that the NN setup with the inputs provided is capable of learning the relationship between coarse- and fine-scale soil moisture.

In order to compare the performance of NNs with other techniques, we present similar results for two other approaches. The first approach assumes a uniform distribution of soil moisture (i.e., no heterogeneity) within each 36 km

No.	Usage	Input 1	Input 2	Input 3	Input 4	Input 5	Input 6
R1	Training	SM at 45 km	NDVI at 45 km	NDVI at 9 km for target pixel	-	-	-
	Retrieval	SM at 11.25 km	NDVI at 11.25 km	NDVI at 2.25 km for target pixel	-	-	-
R2 .	Training	SM at 45 km	NDVI at 45 km	NDVI at 9 km for target pixel	$\sigma_{\rm NDVI}$ at 45 km for all pixels at 9 km	-	-
	Retrieval	SM at 11.25 km	NDVI at 11.25 km	NDVI at 2.25 km for target pixel	$\sigma_{\rm NDVI}$ at 11.25 km for all pixels at 2.25 km	-	-
R3	Training	SM at 45 km	NDVI at 45 km	NDVI at 9 km for target pixel	TI at 45 km	TI at 9 km for target pixel	-
	Retrieval	SM at 11.25 km	NDVI at 11.25 km	NDVI at 2.25 km for target pixel	TI at 11.25 km	TI at 2.25 km for target pixel	-
R4 .	Training	SM at 45 km	NDVI at 45 km	NDVI at 9 km for target pixel	TI at 45 km	TI at 9 km for target pixel	$\sigma_{\rm NDVI}$ at 45 km for all pixels at 9 km
	Retrieval	SM at 11.25 km	NDVI at 11.25 km	NDVI at 2.25 km for target pixel	TI at 11.25 km	TI at 2.25 km for target pixel	σ_{NDVI} at 11.25 km for all pixels at 2.25 km

Table 1. Inputs used in each of the downscaling schemes. SM denotes soil moisture.

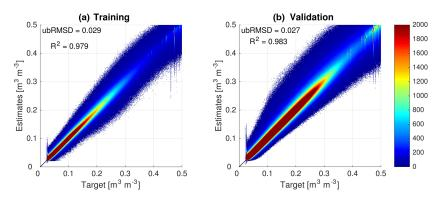


Figure 2. Density scatterplot of NN estimates versus target data for training (a) and validation (b) datasets. Color shades show the number of samples in each part of the scatterplot.

grid pixel. This means that all the 9 km pixels that fall within a 36 km grid pixel are attributed the same soil moisture value as the 36 km one (i.e., no downscaling). The second approach is to use a linear interpolation (i.e., a crude downscaling). This is used as a reference to a simpler approach than the NN. In this approach, soil moisture values on the 36 km grid are assumed to be at the center point of the pixel. Then using a linear interpolation, soil moisture is estimated at the center point of each 9 km grid pixel. We implement the interpolation at the global scale for each SMAP observation. Figure 3 shows the density scatterplots for these two approaches. As the scatterplots and performance metrics show, the NN algorithm has higher correlation and lower ubRMSD compared to both no heterogeneity and interpolation approaches. As expected, the homogeneous algorithm has the worst performance.

To further evaluate the performance of the NN downscaling algorithm, we evaluate the correlation between target soil moisture and NN estimates at 9 km in each pixel (Fig. 4). These estimates are based on the validation dataset, and on average 50 data points are used to calculate the correlations (in some snowy regions like the Himalaya Mountains, as few as 20 data points were used, the minimum number of samples set to estimate the correlation in this evaluation). Correlations range between a minimum of 0.6 in dense tropical forests (where NDVI saturates and limited spatial inhomogeneity can be found) and ~ 1 in most other parts of the world, except in far northern regions where the correlation is closer to 0.9. The smaller value of correlation in the tropics is a result of the low seasonality and saturation effect of NDVI in those regions; therefore NDVI does not provide useful information for downscaling (Morton et al., 2014). These regions have relatively high soil moisture and relatively low variability in NDVI throughout the year. In addition, NDVI and EVI (Enhanced Vegetation Index) tend to saturate at high vegetation cover, so there is only limited variability in those

S. H. Alemohammad et al.: Soil moisture downscaling using neural networks

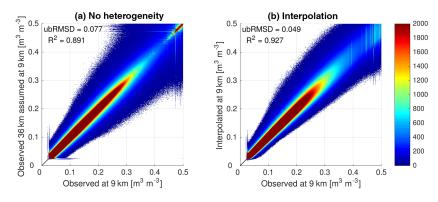


Figure 3. Density scatterplots of uniform 9 km soil moisture estimate (a) and interpolated soil moisture at 9 km (b) vs. observed 9 km soil moisture. Color shades show the number of samples in each part of the scatterplot.

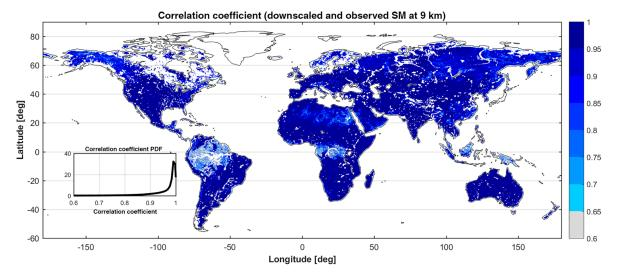


Figure 4. Correlation coefficient (R^2) between SMAP-observed soil moisture (SM) at 9 km and NN-downscaled soil moisture at 9 km. White regions indicate no data.

regions. As a result, disaggregating soil moisture using NDVI has a lower accuracy compared to other regions. Nevertheless, NDVI and EVI are the only global fine-scale vegetation indices that can be used as ancillary data to describe the subpixel heterogeneity of soil moisture, and both lack seasonality in dense tropical forests. Moreover, Figure S1 shows the percentage difference between the NN retrieval and SMAP estimates at 9 km. The largest differences are observed in mountainous and coastal regions, where soil moisture variations are influenced by factors such as the terrain slope. However, inclusion of other ancillary data such as slope in other downscaling schemes did not improve the bias, and schemes R2–R4 have a similar performance both in terms of aggregated R^2 and ubRMSD and spatial patterns of correlation between NN estimates and target soil moisture.

Moreover, Figs. S2–S5 show the spatial correlation maps and percentage difference between SMAP estimates at 9 km and the estimates from interpolation and no heterogeneity approaches. These figures show that both approaches have a significantly higher bias with respect to the SMAP estimates compared to the NN retrieval.

4.2 Downscaled soil moisture

Using the NN that was trained and evaluated in the previous section, we then estimate soil moisture at 2.25 km EASE-grid 2.0 resolution. For this, we use the SMAP 9 km observed soil moisture as input together with ancillary data for each scheme as described in Sect. 3.3.

Figure 5 shows the average global soil moisture at three different spatial resolutions (36 and 9 km from SMAP observations, and 2.25 km downscaled from SMAP observations). Overall, the spatial patterns are as expected, with some heterogeneity being added as the resolution increases. These maps show that our downscaling algorithm preserves the large-scale spatial patterns of soil moisture while disaggregating it at local scales. Moreover, the latitudinal average

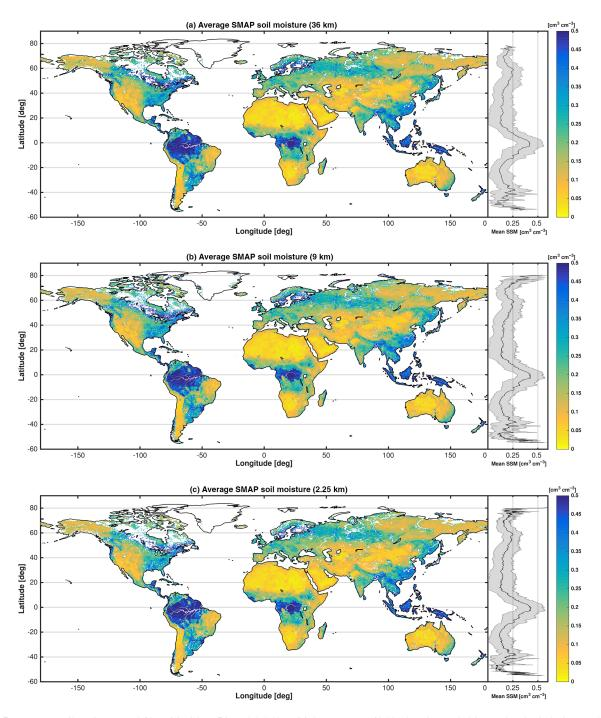


Figure 5. Average soil moisture at 36 km (a), 9 km (b) and 2.25 km (c) between April 2015 and March 2017. The shaded plot on the right side of each panel shows the mean and 1 standard deviation of soil moisture at each latitude.

plots (on the right side of each panel of Fig. 5) show that at higher spatial resolutions there is more spatial heterogeneity. The latitudinal average for the 36 km product is much smoother than the 2.25 km one.

Figure 6 shows a snapshot of soil moisture estimates from the SMAP 36 km product, SMAP 9 km product and the downscaled product at 2.25 km across western Africa from 18 October 2015, in order to further demonstrate the added information of the downscaling algorithm. From left to right in Fig. 6 with increasing spatial resolution, finer spatial patterns are revealed, with finer structure, while respecting the overall 9 km structures. We note that there is no random spatial noise in the higher spatial resolution data, emphasizing

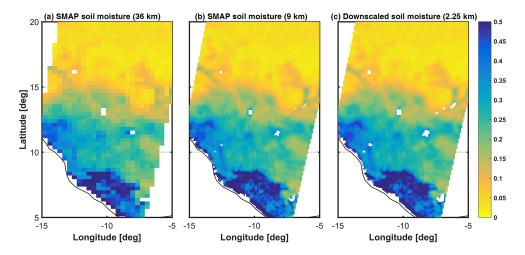


Figure 6. Example of a snapshot of soil moisture estimates from SMAP at 36 km (a) and 9 km (b), and the downscaled estimates at 2.25 km (c) in western Africa.

that the additional NN input (NDVI) is useful to preserve the spatial connectivity of different high-resolution pixels.

4.3 Large-scale evaluation of downscaled soil moisture

In this section, we analyze large-scale patterns of the downscaled soil moisture estimates at 2.25 km spatial resolution. Our first analysis is the spatial heterogeneity of the downscaled soil moisture. We calculate the coefficient of variation (CV), which is the spatial standard deviation divided by the mean, of the 16 2.25 km pixels within each 9 km pixel at each time. Figure 7b shows the mean CV at each pixel for the downscaled soil moisture. For comparison, we also calculate the CV for the 9km soil moisture estimates from SMAP at the 36 km grid (Fig. 7a), and the CV for the 2.25 km downscaled estimates at the 36 km grid (Fig. 7c). Panels in Fig. 7 have a different range of CV, which is expected given the difference in their spatial scales, but inset probability density functions (PDFs) have similar scales for better comparison. These plots reveal similar spatial patterns across different scales, yet with finer and contiguous structures at higher resolution. This means that in regions that have high spatial heterogeneity in the 9 km SMAP estimates, we also observe high heterogeneity in the 2.25 km downscaled soil moisture estimates. Meanwhile, the 2.25 km estimates have higher variation (i.e., heterogeneity) at the 36 km grid scale compared to the 9 km product. This indicates that the 2.25 km product is not just a smoothed version of the 9 km product but can add spatial variability not captured by the coarser 9 km pixels. Therefore, our NN algorithm is appropriately explaining the spatial variability of soil moisture using NDVI as ancillary data. The other downscaling schemes (R2-R4) exhibit similar spatial patterns for the CV. This is an indication that the other inputs to these schemes do not provide any extra information on the heterogeneity of soil moisture at the finer spatial scale.

Our second analysis evaluates the conservation of the water balance within each coarse-scale pixel. Since we are disaggregating soil moisture from the 9 km grid to the 2.25 km grid, the downscaling algorithm may not preserve the mean soil moisture within each coarse-scale pixel (water balance). Figure 8 shows the spatial map of the percentage average difference (with respect to their mean) between the mean soil moisture from the 16 2.25 km pixels within each 9 km pixel and soil moisture estimates at 9 km from SMAP. The inset PDF also shows the probability distribution of these differences. On average, there is a positive bias of ~ 1.5 % in the differences, and the downscaled soil moisture estimates at 2.25 km are slightly positively biased, i.e., more humid. However, the differences are small (mostly less than 3% in absolute value) and within the SMAP retrieval mission accuracy ($< 0.04 \text{ m}^3 \text{ m}^{-3}$). This analysis also reveals that our downscaling algorithm is robust in preserving the water balance within each coarse-scale pixel and still within the original requirements of the SMAP mission.

4.4 Comparison against ISMN data

In this section, we evaluate downscaled soil moisture estimates against the ISMN dataset. We calculate R^2 , anomaly R^2 and unbiased root mean square error (ubRMSE) for each of the four downscaling schemes as well as SMAP estimates at 36 and 9 km. Anomalies are calculated based on a 30-day moving average window. We use stations from 10 networks within the ISMN dataset. For networks that have more than one station within each SMAP pixel, we average the stations within the 2.25 km pixels and then calculate the metrics for each of the 36, 9 and 2.25 km products. Figure 9 shows the average of each metric across stations for different networks and the average among all of the networks.

In general, all four schemes have quite a similar performance within each network and across all networks. During

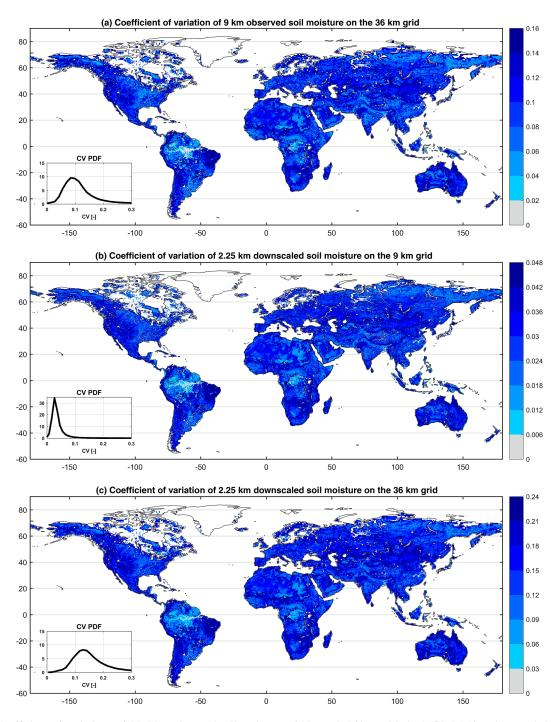


Figure 7. Coefficient of variations of (a) 9 km observed soil moisture within each 36 km grid pixel, (b) 2.25 km downscaled soil moisture within each 9 km grid pixel and (c) 2.25 km downscaled soil moisture within each 36 km grid pixel.

the NN training, all four schemes had a similar performance. In some cases, scheme R1 had a slightly better performance (i.e., $\sim 2\%$ higher R^2). For these reasons, and to reduce complexity of the downscaling algorithm, our final downscaling algorithm is scheme R1.

Our downscaling scheme always has equal or better performance compared to the 9 km product across individual networks. Since the 9 km product is the input to our downscaling, this shows that in terms of temporal correlation and ubRMSE, our downscaling algorithm either improves the 9 km product or is similar in terms of accuracy. In comparison to the 36 km product, our downscaling algorithm's performance follows the 9 km product performance. At stations where the 9 km product has a better performance compared

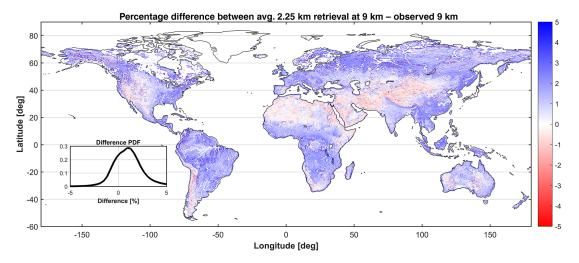


Figure 8. Percentage difference with respect to mean of average 2.25 km soil moisture estimates at 9 km and observed 9 km soil moisture.

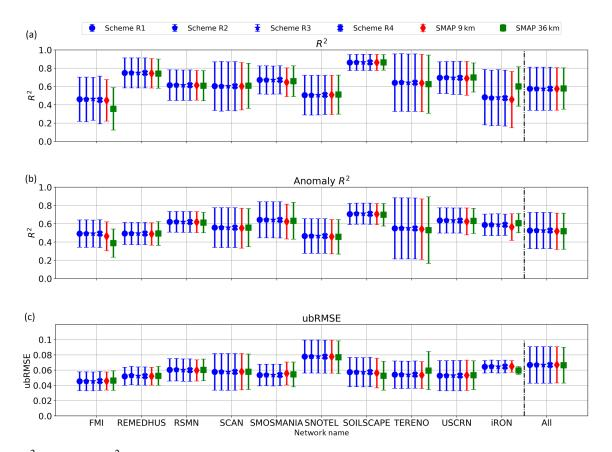


Figure 9. R^2 (a), anomaly R^2 (b) and ubRMSE (c) of each of the downscaling schemes and SMAP 9 km and 36 km products across 10 different networks of ISMN. Error bars show 1 standard deviation of each metric around the mean value. Average values across all sites are presented on the right of each panel.

to the 36 km product (e.g., ubRMSE in iRON), the 2.25 km product also has a better performance compared to the 36 km product, and vice versa. The main added value of the 2.25 km product is its enhanced spatial resolution that provides a measure of soil moisture heterogeneity at a finer spatial resolution using satellite observations while having an acceptable temporal accuracy.

5 Conclusions

In this study, we have developed a statistical disaggregation algorithm using neural networks to downscale soil moisture observations from SMAP to a spatial resolution of 2.25 km. We use the two level 3 soil moisture estimates from SMAP at 36 and 9 km spatial resolutions to train our downscaling algorithm. Assuming the relationship is consistent between scales, we apply the downscaling algorithm to 9km soil moisture estimates from SMAP and disaggregate those to 2.25 km. Our downscaling algorithm only uses mean monthly NDVI estimates as ancillary data at both the coarse and fine spatial scales to estimate the heterogeneity of soil moisture at the subpixel level. Our investigation shows that the topographic index and variability of NDVI within the coarse-scale pixel do not provide additional useful information on the spatial heterogeneity of soil moisture for the downscaling using our proposed NN technique and are thus omitted in the final product. This is the first study to estimate soil moisture at the global scale at a very fine spatial resolution (~ 2 km). This new product can be used in a range of other studies and applications including land surfaceatmosphere interaction modeling, evapotranspiration modeling and agricultural management. However, in some parts of the world where farm sizes are smaller than the resolution of this product, further disaggregation of soil moisture estimates is needed. Moreover, we will extend these estimates to near-real time as long as SMAP soil moisture estimates are available.

Our evaluation shows that the performance of the downscaled soil moisture estimates is equal to or better than that of the SMAP 9 km estimates in terms of temporal correlation, anomaly correlation and ubRMSE when compared to in situ soil moisture estimates from ISMN. Moreover, averaging the estimates at 2.25 km within each 9 km pixel shows that our downscaling algorithm has high accuracy in preserving the water balance (less than 5 % error, within the SMAP mission requirements).

In this study, we use the relative value of NDVI (in a given pixel with respect to the neighboring pixels) as auxiliary information to predict the spatial variability of soil moisture in each coarse-scale pixel. While the relationship between soil moisture and NDVI at phenological timescales may not be valid at the temporal scale of SMAP observations (a couple of days), our assumption builds on the relative value of NDVI within a small region and not the absolute value. Therefore, it is reasonable to use NDVI as a predictor in this case. Use of NDVI as an ancillary measurement to disaggregate soil moisture builds on the assumption that there is moderate vegetation cover in the pixel of interest. Therefore, this lowers the quality of the downscaling algorithm in bare soil or sparsely vegetated regions. Figure 8 shows a dry bias in arid regions which is an indication of a lack of an NDVI–soil moisture relationship. Moreover, NDVI estimates tend to saturate in highly dense vegetated regions such as in tropical forests, which results in the limited ability of the downscaling algorithm to resolve the heterogeneity of soil moisture in those regions.

This study shows the potential of using neural networks with a large number of training data to develop a downscaling algorithm for soil moisture. Data generated using this algorithm can be used to provide an improved understanding of the dynamics of soil moisture and land surface–atmosphere interactions at the global scale.

Data availability. Downscaled soil moisture estimates from this study are publicly available, and we intend to extend the temporal coverage of the data periodically. To access the data, please contact the corresponding author, Pierre Gentine (pg2328@columbia.edu).

Supplement. The supplement related to this article is available online at: https://doi.org/10.5194/hess-22-5341-2018-supplement.

Competing interests. The authors declare that they have no conflict of interest.

Acknowledgements. The authors would like to acknowledge funding from NASA grant NNX15AB30G. The MYD13A3 data product was retrieved from the online data pool, courtesy of the NASA Land Processes Distributed Active Archive Center (LP DAAC), USGS/Earth Resources Observation and Science (EROS) Center, Sioux Falls, South Dakota, United States: https://lpdaac.usgs.gov/data_access/data_pool (last access: 12 October 2018).

Edited by: Shraddhanand Shukla Reviewed by: two anonymous referees

References

- Aires, F., Aznay, O., Prigent, C., Paul, M., and Bernardo, F.: Synergistic multi-wavelength remote sensing versus a posteriori combination of retrieved products: Application for the retrieval of atmospheric profiles using MetOp-A, J. Geophys. Res., 117, D18304, https://doi.org/10.1029/2011JD017188, 2012.
- Aires, F., Miolane, L., Prigent, C., Pham, B., Fluet-Chouinard, E., Lehner, B., and Papa, F.: A Global Dynamic Long-Term Inundation Extent Dataset at High Spatial Resolution Derived through

S. H. Alemohammad et al.: Soil moisture downscaling using neural networks

Downscaling of Satellite Observations, J. Hydrometeorol., 18, 1305–1325, https://doi.org/10.1175/JHM-D-16-0155.1, 2017.

- Albergel, C., Rüdiger, C., Pellarin, T., Calvet, J.-C., Fritz, N., Froissard, F., Suquia, D., Petitpa, A., Piguet, B., and Martin, E.: From near-surface to root-zone soil moisture using an exponential filter: an assessment of the method based on in-situ observations and model simulations, Hydrol. Earth Syst. Sci., 12, 1323–1337, https://doi.org/10.5194/hess-12-1323-2008, 2008.
- Alemohammad, S. H., Kolassa, J., Prigent, C., Aires, F., and Gentine, P.: Statistical retrieval of surface and root zone soil moisture using synergy of multi-frequency remotelysensed observations, in: 2017 IEEE International Geoscience and Remote Sensing Symposium (IGARSS), Fort Worth, TX, USA, 23–28 July 2017, IEEE, 4943–4946, https://doi.org/10.1109/IGARSS.2017.8128113, 2017a.
- Alemohammad, S. H., Fang, B., Konings, A. G., Aires, F., Green, J. K., Kolassa, J., Miralles, D., Prigent, C., and Gentine, P.: Water, Energy, and Carbon with Artificial Neural Networks (WECANN): a statistically based estimate of global surface turbulent fluxes and gross primary productivity using solar-induced fluorescence, Biogeosciences, 14, 4101–4124, https://doi.org/10.5194/bg-14-4101-2017, 2017b.
- Bell, J. E., Palecki, M. A., Baker, C. B., Collins, W. G., Lawrimore, J. H., Leeper, R. D., Hall, M. E., Kochendorfer, J., Meyers, T. P., Wilson, T., and Diamond, H. J.: U.S. Climate Reference Network Soil Moisture and Temperature Observations, J. Hydrometeorol., 14, 977–988, https://doi.org/10.1175/JHM-D-12-0146.1, 2013.
- Berg, A., Lintner, B. R., Findell, K. L., Malyshev, S., Loikith, P. C., and Gentine, P.: Impact of Soil Moisture–Atmosphere Interactions on Surface Temperature Distribution, J. Climate, 27, 7976– 7993, https://doi.org/10.1175/JCLI-D-13-00591.1, 2014.
- Béziat, P., Rivalland, V., Tallec, T., Jarosz, N., Boulet, G., Gentine, P., and Ceschia, E.: Evaluation of a simple approach for crop evapotranspiration partitioning and analysis of the water budget distribution for several crop species, Agr. Forest Meteorol., 177, 46–56, https://doi.org/10.1016/j.agrformet.2013.03.013, 2013.
- Blöschl, G. and Sivapalan, M.: Scale issues in hydrological modelling: A review, Hydrol. Process., 9, 251–290, https://doi.org/10.1002/hyp.3360090305, 1995.
- Brodzik, M. J., Billingsley, B., Haran, T., Raup, B., and Savoie, M. H.: EASE-Grid 2.0: Incremental but Significant Improvements for Earth-Gridded Data Sets, ISPRS Int. J. Geo-Inf., 1, 32–45, https://doi.org/10.3390/ijgi1010032, 2012.
- Brodzik, M. J., Billingsley, B., Haran, T., Raup, B. and Savoie, M. H.: Correction: Brodzik, M. J., et al. EASE-Grid 2.0: Incremental but Significant Improvements for Earth-Gridded Data Sets, ISPRS Int. J. Geo-Inf., 1, 32–45, 2012, ISPRS Int. J. Geo-Inf., 3, 1154–1156, https://doi.org/10.3390/ijgi3031154, 2014.
- Calvet, J.-C., Fritz, N., Froissard, F., Suquia, D., Petitpa, A., and Piguet, B.: In situ soil moisture observations for the CAL/VAL of SMOS: the SMOSMANIA network, in: 2007 IEEE International Geoscience and Remote Sensing Symposium, Barcelona, Spain, 23–28 July 2007, IEEE, https://doi.org/10.1109/IGARSS.2007.4423019, 1196–1199, 2007.
- Chakrabarti, S., Judge, J., Bongiovanni, T., Rangarajan, A., and Ranka, S.: Disaggregation of Remotely Sensed Soil Moisture in Heterogeneous Landscapes Using Holistic Structure-

Based Models, IEEE T. Geosci. Remote, 54, 4629–4641, https://doi.org/10.1109/TGRS.2016.2547389, 2016.

- Chakrabarti, S., Judge, J., Rangarajan, A., and Ranka, S.: Utilizing Self-Regularized Regressive Models to Downscale Microwave Brightness Temperatures for Agricultural Land Covers in the SMAPVEX-12 Region, IEEE J. Sel. Top. Appl., 10, 478–488, https://doi.org/10.1109/JSTARS.2016.2637927, 2017.
- Chan, S. K., Bindlish, R., E. O'Neill, P., Njoku, E., Jackson, T., Colliander, A., Chen, F., Burgin, M., Dunbar, S., Piepmeier, J., Yueh, S., Entekhabi, D., Cosh, M. H., Caldwell, T., Walker, J., Wu, X., Berg, A., Rowlandson, T., Pacheco, A., McNairn, H., Thibeault, M., Martinez-Fernandez, J., Gonzalez-Zamora, A., Seyfried, M., Bosch, D., Starks, P., Goodrich, D., Prueger, J., Palecki, M., Small, E. E., Zreda, M., Calvet, J.-C., Crow, W. T., and Kerr, Y.: Assessment of the SMAP Passive Soil Moisture Product, IEEE T. Geosci. Remote, 54, 4994–5007, https://doi.org/10.1109/TGRS.2016.2561938, 2016.
- Chan, S. K., Bindlish, R., O'Neill, P., Jackson, T., Njoku, E., Dunbar, S., Chaubell, J., Piepmeier, J., Yueh, S., Entekhabi, D., Colliander, A., Chen, F., Cosh, M. H., Caldwell, T., Walker, J., Berg, A., McNairn, H., Thibeault, M., Martínez-Fernández, J., Uldall, F., Seyfried, M., Bosch, D., Starks, P., Holifield Collins, C., Prueger, J., van der Velde, R., Asanuma, J., Palecki, M., Small, E. E., Zreda, M., Calvet, J., Crow, W. T., and Kerr, Y.: Development and assessment of the SMAP enhanced passive soil moisture product, Remote Sens. Environ., 204, 931–941, https://doi.org/10.1016/j.rse.2017.08.025, 2017.
- Chaubell, J., Yueh, S., Entekhabi, D., and Peng, J.: Resolution enhancement of SMAP radiometer data using the Backus Gilbert optimum interpolation technique, in: 2016 IEEE International Geoscience and Remote Sensing Symposium (IGARSS), Beijing, China, 10–15 July 2016, IEEE, 284–287, https://doi.org/10.1109/IGARSS.2016.7729065, 2016.
- Coenders-Gerrits, A. M. J., Hopp, L., Savenije, H. H. G., and Pfister, L.: The effect of spatial throughfall patterns on soil moisture patterns at the hillslope scale, Hydrol. Earth Syst. Sci., 17, 1749– 1763, https://doi.org/10.5194/hess-17-1749-2013, 2013.
- Colliander, A., Fisher, J. B., Halverson, G., Merlin, O., Misra, S., Bindlish, R., Jackson, T. J., and Yueh, S.: Spatial Downscaling of SMAP Soil Moisture Using MODIS Land Surface Temperature and NDVI During SMAPVEX15, IEEE Geosci. Remote S., 14, 2107–2111, https://doi.org/10.1109/LGRS.2017.2753203, 2017a.
- Colliander, A., Jackson, T. J., Bindlish, R., Chan, S., Das, N., Kim, S. B., Cosh, M. H., Dunbar, R. S., Dang, L., Pashaian, L., Asanuma, J., Aida, K., Berg, A., Rowlandson, T., Bosch, D., Caldwell, T., Caylor, K., Goodrich, D., al Jassar, H., Lopez-Baeza, E., Martínez-Fernández, J., González-Zamora, A., Livingston, S., McNairn, H., Pacheco, A., Moghaddam, M., Montzka, C., Notarnicola, C., Niedrist, G., Pellarin, T., Prueger, J., Pulliainen, J., Rautiainen, K., Ramos, J., Seyfried, M., Starks, P., Su, Z., Zeng, Y., van der Velde, R., Thibeault, M., Dorigo, W., Vreugdenhil, M., Walker, J. P., Wu, X., Monerris, A., O'Neill, P. E., Entekhabi, D., Njoku, E. G., and Yueh, S.: Validation of SMAP surface soil moisture products with core validation sites, Remote Sens. Environ., 191, 215–231, https://doi.org/10.1016/j.rse.2017.01.021, 2017b.

- Cybenko, G.: Approximation by superpositions of a sigmoidal function, Math. Control. Signal., 2, 303–314, https://doi.org/10.1007/BF02551274, 1989.
- Das, N. N., Entekhabi, D., and Njoku, E. G.: An Algorithm for Merging SMAP Radiometer and Radar Data for High-Resolution Soil-Moisture Retrieval, IEEE T. Geosci. Remote, 49, 1504– 1512, https://doi.org/10.1109/TGRS.2010.2089526, 2011.
- Didan, K.: MYD13A3 MODIS/Aqua Vegetation Indices Monthly L3 Global 1 km SIN Grid V006, NASA EOSDIS Land Processes DAAC, https://doi.org/10.5067/modis/myd13a3.006, 2015.
- Dorigo, W. A., Wagner, W., Hohensinn, R., Hahn, S., Paulik, C., Xaver, A., Gruber, A., Drusch, M., Mecklenburg, S., van Oevelen, P., Robock, A., and Jackson, T.: The International Soil Moisture Network: a data hosting facility for global in situ soil moisture measurements, Hydrol. Earth Syst. Sci., 15, 1675–1698, https://doi.org/10.5194/hess-15-1675-2011, 2011.
- Dorigo, W. A., Xaver, A., Vreugdenhil, M., Gruber, A., Hegyiová, A., Sanchis-Dufau, A. D., Zamojski, D., Cordes, C., Wagner, W., and Drusch, M.: Global Automated Quality Control of In Situ Soil Moisture Data from the International Soil Moisture Network, Vadose Zone J., 12, https://doi.org/10.2136/vzj2012.0097, 2013.
- Entekhabi, D., Rodríguez-Iturbe, I., and Castelli, F.: Mutual interaction of soil moisture state and atmospheric processes, J. Hydrol., 184, 3–17, https://doi.org/10.1016/0022-1694(95)02965-6, 1996.
- Entekhabi, D., Njoku, E. G., O'Neill, P. E., Kellogg, K. H., Crow, W. T., Edelstein, W. N., Entin, J. K., Goodman, S. D., Jackson, T. J., Johnson, J., Kimball, J., Piepmeier, J. R., Koster, R. D., Martin, N., McDonald, K. C., Moghaddam, M., Moran, S., Reichle, R., Shi, J. C., Spencer, M. W., Thurman, S. W., Tsang, L., and Van Zyl, J.: The Soil Moisture Active Passive (SMAP) Mission, in: Proc. IEEE, 98, 704–716, https://doi.org/10.1109/JPROC.2010.2043918, 2010.
- Famiglietti, J. S., Ryu, D., Berg, A. A., Rodell, M., and Jackson, T. J.: Field observations of soil moisture variability across scales, Water Resour. Res., 44, W01423, https://doi.org/10.1029/2006WR005804, 2008.
- Gedney, N. and Cox, P. M.: The Sensitivity of Global Climate Model Simulations Representato the tion of Soil Moisture Heterogeneity, J. Hydrome-4, teorol. 1265-1275, https://doi.org/10.1175/1525-7541(2003)004<1265:TSOGCM>2.0.CO;2, 2003.
- Gentine, P., Entekhabi, D., Chehbouni, A., Boulet, G., and Duchemin, B.: Analysis of evaporative fraction diurnal behaviour, Agr. Forest Meteorol., 143, 13–29, https://doi.org/10.1016/j.agrformet.2006.11.002, 2007.
- Gentine, P., Entekhabi, D., and Polcher, J.: The Diurnal Behavior of Evaporative Fraction in the Soil–Vegetation–Atmospheric Boundary Layer Continuum, J. Hydrometeorol., 12, 1530–1546, https://doi.org/10.1175/2011JHM1261.1, 2011.
- Hagan, M. T. and Menhaj, M. B.: Training feedforward networks with the Marquardt algorithm, IEEE T. Neural Networ., 5, 989– 993, https://doi.org/10.1109/72.329697, 1994.
- Hatfield, J. L.: Upscaling and Downscaling Methods for Environmental Research, J. Environ. Qual., 30, 1100, https://doi.org/10.2134/jeq2001.3031100x, 2001.

- Ines, A. V. M., Mohanty, B. P., and Shin, Y.: An unmixing algorithm for remotely sensed soil moisture, Water Resour. Res., 49, 408– 425, https://doi.org/10.1029/2012WR012379, 2013.
- Jackson, T. J.: III. Measuring surface soil moisture using passive microwave remote sensing, Hydrol. Process., 7, 139–152, https://doi.org/10.1002/hyp.3360070205, 1993.
- Jackson, T. J. and Schmugge, T. J.: Vegetation effects on the microwave emission of soils, Remote Sens. Environ., 36, 203–212, https://doi.org/10.1016/0034-4257(91)90057-D, 1991.
- Jagdhuber, T., Entekhabi, D., Hajnsek, I., Konings, A. G., Mc-Coll, K. A., Alemohammad, S. H., Das, N. N., and Montzka, C.: Physically-based active-passive modelling and retrieval for SMAP soil moisture inversion algorithm, in: 2015 IEEE International Geoscience and Remote Sensing Symposium (IGARSS), Milan, Italy 26–31 July 2015, IEEE, 1300–1303, https://doi.org/10.1109/IGARSS.2015.7326013, 2015.
- Jagdhuber, T., Entekhabi, D., Konings, A. G., McColl, K. A., Alemohammad, S. H., Das, N. N., Montzka, C., and Piles, M.: Physically-based retrieval of SMAP active-passive measurements covariation and vegetation structure parameters, in: 2016 IEEE International Geoscience and Remote Sensing Symposium (IGARSS), Beijing, China, 10–15 July 2016, IEEE, 3078–3081, https://doi.org/10.1109/IGARSS.2016.7729796, 2016.
- Jiménez, C., Prigent, C., and Aires, F.: Toward an estimation of global land surface heat fluxes from multisatellite observations, J. Geophys. Res., 114, D06305, https://doi.org/10.1029/2008JD011392, 2009.
- Jiménez, C., Clark, D. B., Kolassa, J., Aires, F., and Prigent, C.: A joint analysis of modeled soil moisture fields and satellite observations, J. Geophys. Res.-Atmos., 118, 6771–6782, https://doi.org/10.1002/jgrd.50430, 2013.
- Kolassa, J., Aires, F., Polcher, J., Prigent, C., Jimenez, C. ,and Pereira, J. M.: Soil moisture retrieval from multiinstrument observations: Information content analysis and retrieval methodology, J. Geophys. Res. Atmos., 118, 4847–4859, https://doi.org/10.1029/2012JD018150, 2013.
- Kolassa, J., Gentine, P., Prigent, C., and Aires, F.: Soil moisture retrieval from AMSR-E and ASCAT microwave observation synergy. Part 1: Satellite data analysis, Remote Sens. Environ., 173, 1–14, https://doi.org/10.1016/j.rse.2015.11.011, 2016.
- Kolassa, J., Gentine, P., Prigent, C., Aires, F., Alemohammad, S. H., Prigent, C., Aires, F., Prigent, C., and Aires, F.: Soil moisture retrieval from AMSR-E and ASCAT microwave observation synergy. Part 2: Product evaluation, Remote Sens. Environ., 195, 202–217, https://doi.org/10.1016/j.rse.2017.04.020, 2017.
- Kolassa, J., Reichle, R. H., Liu, Q., Alemohammad, S. H., Gentine, P., Aida, K., Asanuma, J., Bircher, S., Caldwell, T., Colliander, A., Cosh, M., Holifield Collins, C., Jackson, T. J., Martínez-Fernández, J., McNairn, H., Pacheco, A., Thibeault, M., and Walker, J. P.: Estimating surface soil moisture from SMAP observations using a Neural Network technique, Remote Sens. Environ., 204, 43–59, https://doi.org/10.1016/j.rse.2017.10.045, 2018.
- Kool, D., Agam, N., Lazarovitch, N., Heitman, J. L., Sauer, T. J., and Ben-Gal, A.: A review of approaches for evapotranspiration partitioning, Agr. Forest Meteorol., 184, 56–70, https://doi.org/10.1016/j.agrformet.2013.09.003, 2014.
- Koster, R. D., Mahanama, S. P. P., Yamada, T. J., Balsamo, G., Berg, A. A., Boisserie, M., Dirmeyer, P. A., Doblas-Reyes, F.

J., Drewitt, G., Gordon, C. T., Guo, Z., Jeong, J.-H., Lawrence, D. M., Lee, W.-S., Li, Z., Luo, L., Malyshev, S., Merryfield, W. J., Seneviratne, S. I., Stanelle, T., van den Hurk, B. J. J. M., Vitart, F., and Wood, E. F.: Contribution of land surface initialization to subseasonal forecast skill: First results from a multi-model experiment, Geophys. Res. Lett., 37, L02402, https://doi.org/10.1029/2009GL041677, 2010.

- Kurum, M., Lang, R. H., O'Neill, P. E., Joseph, A. T., Jackson, T. J., and Cosh, M. H.: A First-Order Radiative Transfer Model for Microwave Radiometry of Forest Canopies at L-Band, IEEE T. Geosci. Remote, 49, 3167–3179, https://doi.org/10.1109/TGRS.2010.2091139, 2011.
- Leroux, D. J., Das, N. N., Entekhabi, D., Colliander, A., Njoku, E., Jackson, T. J., and Yueh, S.: Active–Passive Soil Moisture Retrievals During the SMAP Validation Experiment 2012, IEEE Geosci. Remote S., 13, 475–479, https://doi.org/10.1109/LGRS.2015.2491643, 2016.
- Manfreda, S., McCabe, M. F., Fiorentino, M., Rodríguez-Iturbe, I., and Wood, E. F.: Scaling characteristics of spatial patterns of soil moisture from distributed modelling, Adv. Water Resour., 30 2145–2150, https://doi.org/10.1016/j.advwatres.2006.07.009, 2007.
- Markewitz, D., Devine, S., Davidson, E. A., Brando, P., and Nepstad, D. C.: Soil moisture depletion under simulated drought in the Amazon: impacts on deep root uptake, New Phytol., 187, 592–607, https://doi.org/10.1111/j.1469-8137.2010.03391.x, 2010.
- Marthews, T. R., Dadson, S. J., Lehner, B., Abele, S., and Gedney, N.: High-resolution global topographic index values for use in large-scale hydrological modelling, Hydrol. Earth Syst. Sci., 19, 91–104, https://doi.org/10.5194/hess-19-91-2015, 2015.
- Mascaro, G., Vivoni, E. R., and Deidda, R.: Soil moisture downscaling across climate regions and its emergent properties, J. Geophys. Res., 116, D22114, https://doi.org/10.1029/2011JD016231, 2011.
- McColl, K. A., Alemohammad, S. H., Akbar, R., Konings, A. G., Yueh, S., and Entekhabi, D.: The global distribution and dynamics of surface soil moisture, Nat. Geosci., 10, 100–104, https://doi.org/10.1038/ngeo2868, 2017.
- Merlin, O., Chehbouni, A. G., Kerr, Y. H., Njoku, E. G., and Entekhabi, D.: A combined modeling and multispectral/multiresolution remote sensing approach for disaggregation of surface soil moisture: application to SMOS configuration, IEEE T. Geosci. Remote, 43, 2036–2050, https://doi.org/10.1109/TGRS.2005.853192, 2005.
- Merlin, O., Chehbouni, A., Kerr, Y. H., and Goodrich, D. C.: A downscaling method for distributing surface soil moisture within a microwave pixel: Application to the Monsoon '90 data, Remote Sens. Environ., 101, 379–389, https://doi.org/10.1016/j.rse.2006.01.004, 2006.
- Merlin, O., Chehbouni, A., Walker, J. P., Panciera, R., and Kerr, Y. H.: A Simple Method to Disaggregate Passive Microwave-Based Soil Moisture, IEEE T. Geosci. Remote, 46, 786–796, https://doi.org/10.1109/TGRS.2007.914807, 2008a.
- Merlin, O., Walker, J. P., Kalma, J. D., Kim, E. J., Hacker, J., Panciera, R., Young, R., Summerell, G., Hornbuckle, J., Hafeez, M., and Jackson, T.: The NAFE'06 data set: Towards soil moisture retrieval at intermediate resolution, Adv. Water Resour., 31,

1444–1455, https://doi.org/10.1016/j.advwatres.2008.01.018, 2008b.

- Merlin, O., Walker, J. P., Chehbouni, A., and Kerr, Y. H.: Towards deterministic downscaling of SMOS soil moisture using MODIS derived soil evaporative efficiency, Remote Sens. Environ., 112, 3935–3946, https://doi.org/10.1016/j.rse.2008.06.012, 2008c.
- Merlin, O., Al Bitar, A., Walker, J. P., and Kerr, Y.: A sequential model for disaggregating near-surface soil moisture observations using multi-resolution thermal sensors, Remote Sens. Environ., 113, 2275–2284, https://doi.org/10.1016/j.rse.2009.06.012, 2009.
- Merlin, O., Escorihuela, M. J., Mayoral, M. A., Hagolle, O., Al Bitar, A., and Kerr, Y.: Self-calibrated evaporation-based disaggregation of SMOS soil moisture: An evaluation study at 3 km and 100 m resolution in Catalunya, Spain, Remote Sens. Environ., 130, 25–38, https://doi.org/10.1016/j.rse.2012.11.008, 2013.
- Moghaddam, M., Entekhabi, D., Goykhman, Y., Li, K., Liu, M., Mahajan, A., Nayyar, A., Shuman, D., and Teneketzis, D.: A Wireless Soil Moisture Smart Sensor Web Using Physics-Based Optimal Control: Concept and Initial Demonstrations, IEEE J. Sel. Top. Appl., 3, 522–535, https://doi.org/10.1109/JSTARS.2010.2052918, 2010.
- Moghaddam, M., Silva, A. R., Clewley, D., Akbar, R., Hussaini, S. A., Whitcomb, J. B., Devarakonda, R., Shrestha, R., Cook, R. B., Prakash, G., Santhana Vannan, S. K., and Boyer, A. G.: Soil Moisture Profiles and Temperature Data from SoilSCAPE Sites, USA, ORNL DAAC, Oak Ridge, Tennessee, USA, https://doi.org/10.3334/ORNLDAAC/1339, 2016.
- Montzka, C., Jagdhuber, T., Horn, R., Bogena, H. R., Hajnsek, I., Reigber, A., and Vereecken, H.: Investigation of SMAP Fusion Algorithms With Airborne Active and Passive L-Band Microwave Remote Sensing, IEEE T. Geosci. Remote, 54, 3878– 3889, https://doi.org/10.1109/TGRS.2016.2529659, 2016.
- Morton, D. C., Nagol, J., Carabajal, C. C., Rosette, J., Palace, M., Cook, B. D., Vermote, E. F., Harding, D. J., and North, P. R. J.: Amazon forests maintain consistent canopy structure and greenness during the dry season, Nature, 506, 221–224, https://doi.org/10.1038/nature13006, 2014.
- Njoku, E. G., Wilson, W. J., Yueh, S. H., Dinardo, S. J., Li, F. K., Jackson, T. J., Lakshmi, V., and Bolten, J.: Observations of soil moisture using a passive and active low-frequency microwave airborne sensor during SGP99, IEEE T. Geosci. Remote, 40, 2659–2673, https://doi.org/10.1109/TGRS.2002.807008, 2002.
- O'Neill, P. E., Njoku, E. G., Jackson, T. J., Chan, S., and Bindlish, R.: SMAP algorithm theoretical basis document: Level 2 & 3 soil moisture (passive) data products, Jet Propulsion Lab., California Inst. Technol., Pasadena, CA, USA, JPL D-66480, 2015.
- O'Neill, P. E., Chan, S. K., Njoku, E. G., Jackson, T. J., and Bindlish, R.: SMAP Enhanced L3 Radiometer Global Daily 9 km EASE-Grid Soil Moisture, Version 1, Boulder, Colorado USA, NASA National Snow and Ice Data Center Distributed Active Archive Center, https://doi.org/10.5067/ZRO7EXJ8O3XI (last access: 30 May 2017), 2016a.
- O'Neill, P. E., Chan, S. K., Njoku, E. G., Jackson, T., and Bindlish, R.: SMAP L3 Radiometer Global Daily 36 km EASE-Grid Soil Moisture, Version 4, Boulder, Colorado USA, NASA National Snow and Ice Data Center Distributed Active Archive Center,

https://doi.org/10.5067/OBBHQ5W22HME (last access: 30 May 2017), 2016b.

- Peng, J., Loew, A., Merlin, O., and Verhoest, N. E. C.: A review of spatial downscaling of satellite remotely sensed soil moisture, Rev. Geophys., 55, 341–366, https://doi.org/10.1002/2016RG000543, 2017.
- Piles, M., Entekhabi, D., and Camps, A.: A change detection algorithm for retrieving high-resolution soil moisture from SMAP radar and radiometer observations, IEEE T. Geosci. Remote Sens., 47, 4125–4131, https://doi.org/10.1109/TGRS.2009.2022088, 2009.
- Piles, M., Camps, A., Vall-llossera, M., Corbella, I., Panciera, R., Rudiger, C., Kerr, Y. H., and Walker, J.: Downscaling SMOS-Derived Soil Moisture Using MODIS Visible/Infrared Data, IEEE T. Geosci. Remote Sens., 49, 3156– 3166, https://doi.org/10.1109/TGRS.2011.2120615, 2011.
- Piles, M., Sanchez, N., Vall-Ilossera, M., Camps, A., Martinez-Fernandez, J., Martinez, J., and Gonzalez-Gambau, V.: A Downscaling Approach for SMOS Land Observations: Evaluation of High-Resolution Soil Moisture Maps Over the Iberian Peninsula, IEEE J. Sel. Top. Appl., 7, 3845–3857, https://doi.org/10.1109/JSTARS.2014.2325398, 2014.
- Rodriíguez-Fernández, N. J., Aires, F., Richaume, P., Kerr, Y. H., Prigent, C., Kolassa, J., Cabot, F., Jimenez, C., Mahmoodi, A., and Drusch, M.: Soil Moisture Retrieval Using Neural Networks: Application to SMOS, IEEE T. Geosci. Remote, 53, 5991–6007, https://doi.org/10.1109/TGRS.2015.2430845, 2015.
- Rodríguez-Fernández, N. J., Muñoz Sabater, J., Richaume, P., de Rosnay, P., Kerr, Y. H., Albergel, C., Drusch, M., and Mecklenburg, S.: SMOS near-real-time soil moisture product: processor overview and first validation results, Hydrol. Earth Syst. Sci., 21, 5201–5216, https://doi.org/10.5194/hess-21-5201-2017, 2017.
- Rodríguez-Iturbe, I. and Porporato, A.: Ecohydrology of watercontrolled ecosystems: soil moisture and plant dynamics, Cambridge University Press, Cambridge, UK, 2007.
- Roerink, G. J., Su, Z., and Menenti, M.: S-SEBI: A simple remote sensing algorithm to estimate the surface energy balance, Phys. Chem. Earth Pt. B, 25, 147–157, https://doi.org/10.1016/S1464-1909(99)00128-8, 2000.
- Rumelhart, D. E., Hinton, G. E., and Williams, R. J.: Learning internal representations by error propagation, No. ICS-8506, La Jolla Inst. for Cognitive Science, California Univ., San Diego, 1985.
- Salvucci, G. D.: An approximate solution for steady vertical flux of moisture through an unsaturated homogeneous soil, Water Resour. Res., 29, 3749–3753, https://doi.org/10.1029/93WR02068, 1993.
- Salvucci, G. D. and Entekhabi, D.: Equivalent steady soil moisture profile and the time compression approximation in water balance modeling, Water Resour. Res., 30, 2737–2749, https://doi.org/10.1029/94WR00948, 1994.

- Seneviratne, S. I., Corti, T., Davin, E. L., Hirschi, M., Jaeger, E. B., Lehner, I., Orlowsky, B., and Teuling, A. J.: Investigating soil moisture–climate interactions in a changing climate: A review, Earth-Sci. Rev., 99, 125–161, https://doi.org/10.1016/j.earscirev.2010.02.004, 2010.
- Shin, Y. and Mohanty, B. P.: Development of a deterministic downscaling algorithm for remote sensing soil moisture footprint using soil and vegetation classifications, Water Resour. Res., 49, 6208–6228, https://doi.org/10.1002/wrcr.20495, 2013.
- Srivastava, P. K., Han, D., Ramirez, M. R., and Islam, T.: Machine Learning Techniques for Downscaling SMOS Satellite Soil Moisture Using MODIS Land Surface Temperature for Hydrological Application, Water Resour. Manag., 27, 3127–3144, https://doi.org/10.1007/s11269-013-0337-9, 2013.
- Sun, J., Salvucci, G. D., Entekhabi, D., and Farhadi, L.: Parameter estimation of coupled water and energy balance models based on stationary constraints of surface states, Water Resour. Res., 47, W02512, https://doi.org/10.1029/2010WR009293, 2011.
- Verhoest, N. E. C., van den Berg, M. J., Martens, B., Lievens, H., Wood, E. F., Pan, M., Kerr, Y. H., Al Bitar, A., Tomer, S. K., Drusch, M., Vernieuwe, H., De Baets, B., Walker, J. P., Dumedah, G., and Pauwels, V. R. N.: Copula-Based Downscaling of Coarse-Scale Soil Moisture Observations With Implicit Bias Correction, IEEE T. Geosci. Remote, 53, 3507–3521, https://doi.org/10.1109/TGRS.2014.2378913, 2015.
- Volk, M., Niklaus, P. A., and Körner, C.: Soil moisture effects determine CO₂ responses of grassland species, Oecologia, 125, 380– 388, https://doi.org/10.1007/s004420000454, 2000.
- Wang, L., Good, S. P., and Caylor, K. K.: Global synthesis of vegetation control on evapotranspiration partitioning, Geophys. Res. Lett., 41, 6753–6757, https://doi.org/10.1002/2014GL061439, 2014.
- Western, A. W. and Blöschl, G.: On the spatial scaling of soil moisture, J. Hydrol., 217, 203–224, https://doi.org/10.1016/S0022-1694(98)00232-7, 1999.
- Wu, X., Walker, J. P., Rudiger, C., Panciera, R., and Gao, Y.: Intercomparison of Alternate Soil Moisture Downscaling Algorithms Using Active–Passive Microwave Observations, IEEE Geosci. Remote S., 14, 179–183, https://doi.org/10.1109/LGRS.2016.2633521, 2017.
- Zacharias, S., Bogena, H., Samaniego, L., Mauder, M., Fuß, R., Pütz, T., Frenzel, M., Schwank, M., Baessler, C., Butterbach-Bahl, K., Bens, O., Borg, E., Brauer, A., Dietrich, P., Hajnsek, I., Helle, G., Kiese, R., Kunstmann, H., Klotz, S., Munch, J. C., Papen, H., Priesack, E., Schmid, H. P., Steinbrecher, R., Rosenbaum, U., Teutsch, G., and Vereecken, H.: A Network of Terrestrial Environmental Observatories in Germany, Vadose Zone J., 10, 955, https://doi.org/10.2136/vzj2010.0139, 2011.